

Technical Advisory Committee

May 1, 2024 9:30 a.m.



_

This page intentionally left blank.

Agenda



Killeen-Temple Metropolitan Planning Organization Technical Advisory Committee (TAC) Wednesday, May 1, 2024

Central Texas Council of Governments Building 2180 North Main Street, Belton, Texas 76513

Regular Meeting: 9:30 A.M.

Virtual Link: KTMPO TAC Meeting

Call in Number: <u>+1 (872) 240-3212</u> Access Code: 756-809-085

AGENDA

- 1. Call to Order.
- 2. Opportunity for Public Comment.
- 3. Action Item: Regarding approval of minutes from the April 3, 2024, meeting. (pg. 8-10)
- 4. **Discussion and Action Item:** Regarding recommending approval of the FY2025-2028 Transportation Improvement Program (TIP). (pg. 12-20)
- 5. **Discussion and Action Item:** Regarding recommending approval of the 2050 Metropolitan Transportation Plan (MTP) Fiscal Constraints. (pg. 22-28)
- 6. **Discussion and Action Item:** Regarding recommending approval of the 2023 Project Call Final Scores & Project Rankings for the 2050 MTP Project List. (pg. 30-33)
- 7. **Discussion and Action Item:** Regarding recommending approval of the 2023 Project Call Funding Scenario for the FY25-28 TIP and 2050 MTP. (pg. 36-40)
- 8. Discussion Item: Regarding Chapter 2 and Chapter 5 of the KTMPO 2050 MTP. (pg. 42-43)
- 9. **Discussion Item:** Regarding an update on the Safe Streets & Roads for All (SS4A) Grant. (pg. 46)
- 10. Discussion Item: Regarding public input received through April 2024. (pg. 48-50)
- 11. Director's Update: (pg. 52-53)
 - a) Meeting Schedule;

BELTON, TX 76513

- b) TVC Grant;
- c) Other Updates;
- d) Air Quality.
- 12. Member comments.
- 13. Adjourn.

O BOX 729

The Killeen-Temple Metropolitan Planning Organization is committed to compliance with the Americans with Disabilities Act (ADA). Reasonable accommodations and equal opportunity for effective communications will be provided upon request. Please contact the KTMPO office at 254-770-2200 24 hours in advance if accommodation is needed. Citizens who desire to address the Board on any matter may sign up to do so prior to this meeting. Public comments will be received during this portion of the meeting. Comments are limited to 3 minutes maximum. No discussion or final action will be taken by the Board.

FAX 254-770-2360

WWW.KTMPO.ORG

254-770-2200



Workshop - To Follow Regular Scheduled Meeting (If Needed) AGENDA

- 1. Call to order.
- 2. Discussion on any KTMPO items (No action will be taken on items discussed).
- 3. Adjourn.

The Killeen-Temple Metropolitan Planning Organization is committed to compliance with the Americans with Disabilities Act (ADA). Reasonable accommodations and equal opportunity for effective communications will be provided upon request. Please contact the KTMPO office at 254-770-2200 24 hours in advance if accommodation is needed. Citizens who desire to address the Board on any matter may sign up to do so prior to this meeting. Public comments will be received during this portion of the meeting. Comments are limited to 3 minutes maximum. No discussion or final action will be taken by the Board.

FAX 254-770-2360

W W W . K T M P O . O R G

· 254-770-2200

BELTON, TX 76513

P.O. BOX 729



This page intentionally left blank.

Item #3

Meeting Minutes



KILLEEN-TEMPLE METROPOLITAN PLANNING ORGANIZATION (KTMPO) TECHNICAL ADVISORY COMMITTEE (TAC)

Wednesday, April 3, 2024 9:30 AM

Regular Meeting

Central Texas Council of Governments (CTCOG) 2180 North Main Street Belton, TX 76513

Technical Advisory Committee Voting Members

Bobby Lewis – City of Copperas Cove Kristina Ramirez – City of Harker Heights Jason Deckman – City of Temple Bryan Neaves – Bell County Darrell Burtner – Hill County Transit District Mayra Cantu – City of Bartlett Victor Goebel – TxDOT Waco District

Non-Voting Members

Gene Roberts for Brian Dosa – Fort Cavazos

Additional Attendees

Teresa Chandler – City of Nolanville Gary Smith – City of Troy* Jordan Everhart – HPR Brenton Lane – TxDOT Waco District Jodie Kelly – TxDOT Brownwood District* Kristina Manning – Fort Cavazos* Todd Gibson – TxDOT TPP* Allen Matthews – TxDOT Waco District* Amanda Mooney – TxDOT Waco District*

Daniel Davila – TxDOT Waco District* Nicole Gray – TxDOT Waco District* Uryan Nelson – KTMPO Anita Janke – KTMPO Callie Tullos – KTMPO Kendra Coufal – KTMPO Anna Barge – KTMPO* Hope Davis – KTMPO*

*Online attendee

Meeting Minutes:

1. Call to Order: Uryan Nelson called the meeting to order at 9:35am.

2. Opportunity for Public Comment: No comments were made by the public.

3. Staff Update: Meeting Schedule; Other Updates; Air Quality.

Uryan Nelson reminded the TAC of upcoming KTMPO meetings through June and provided an update on the March TEMPO meeting. Mr. Nelson highlighted discussion on the proposed greenhouse gas measures and a recent federal court ruling delaying the enforcement of those rules. Mr. Nelson also provided an update on the AMPO Legislative Priorities and informed the TAC of the upcoming National AMPO Conference in September. Additionally, Mr. Nelson shared several presentations from the March Texas Transportation Commission meeting on Eclipse Preparedness Presentation, an IH-35 improvements progress, and the 2060 Statewide Population Projections. The maximum ozone air quality readings for the month of March were 52 parts per billion (ppb) at the Temple station and 60 ppb at the Killeen station.

4. Action Item: Approve minutes from the March 6, 2024, meeting.

Bobbly Lewis made a motion to approve the March 6, 2024, meeting minutes, seconded by Mayra Cantu; the motion passed unanimously.

5. Discussion and Action Item: Regarding recommending approval of Resolution 2024-05 recognizing May 2024 as National Bike Month.

Uryan Nelson presented Resolution 2024-05 recognizing May 2024 as National Bike Month. Mr. Nelson provided the TAC with the National Bike Month schedule.

Jason Deckman made a motion to recommend the approval of Resolution 2024-05 recognizing May 2024 as National Bike Month, seconded by Mayra Cantu; the motion passed unanimously.

6. Discussion and Action Item: Regarding 2050 Metropolitan Transportation Plan MTP Fiscal Constraints.

Uryan Nelson shared that all MTPs must be fiscally constrained for both short-range and long-range planning targets and provided an overview of how those constraints are determined using the 2050 UTP estimates and the TRENDS model. Mr. Nelson noted that historically, KTMPO has adopted the long-range medium constraints scenario, but that this round staff are recommending the adoption of the default scenarios. The floor opened for discussion.

Kendra Coufal and Mr. Nelson addressed questions and concerns from the TAC regarding the long-range fiscal constraint scenarios. Ultimately, the TAC decided to table the recommendation of the fiscal constraints until the May TAC meeting.

Jason Deckman made a motion to table recommending the 2050 Metropolitan Transportation Plan Fiscal Constraints until the May 2024 TAC meeting, seconded by Bobby Lewis; the motion passed unanimously.

7. Discussion Item: Regarding an update on the KTMPO 2050 MTP development.

Uryan Nelson provided an update on the KTMPO 2050 MTP development. Mr. Nelson informed the TAC staff are currently working on Chapters 2 and 5. Mr. Nelson stated that staff should have a draft for the TAC to review in the coming meetings.

8. Discussion Item: Regarding an update on the Safe Streets & Roads for All (SS4A) Grant.

Uryan Nelson updated the TAC on the SS4A Grant and the progress in in-kind matching. Additionally, Mr. Nelson shared details about the draft SS4A Project Listing created by consultants Kimley-Horn.

9. Discussion Item: Regarding public input received through March 2024.

Uryan Nelson updated the TAC on the public comments received through March, which were all related to HCTD's transition to a micro-transit system. The committee discussed these comments and focused their discussion on the strategies HCTD were implementing for public education and outreach to facilitate the transition to the new micro-transit system.

10. Member Comments: No Comments.

11. Adjourn: The meeting adjourned at 10:10a.m.

These meeting minutes were approved by TAC at their meeting on ______.

Uryan Nelson, KTMPO Director

Item #4

FY2025-2028 TIP



FY25-28 Transportation Improvement Program (TIP)

Background

The Transportation Improvement Program (TIP) is a 4-year transportation planning document that includes a detailed listing of projects reasonably expected to be let within a four-year period. A new TIP is developed every 2 years with the current TIP (covering FY23 to FY26) first approved in May 2022.

Projects included in the TIP must be consistent with the Metropolitan Transportation Plan (MTP) and are chosen based on regional priority and available funding. KTMPO staff have completed a draft FY25-28 TIP in coordination with the TxDOT Waco District and using the draft 2025 UTP funding forecasts.

The final FY25-28 TIP must be submitted to TxDOT by June 18, 2024. The Public Comment period was held between March 25 – April 23, 2024. Two public meetings were held and KTMPO received three comments. A summary of the Public Comment Period is included in the meeting packet. The schedule for the KTMPO TIP is provided below.

Schedule

- February 14, 2024 TAC review draft FY25-28 TIP;
- February 21, 2024 TPPB review draft FY25-28 TIP;
- March 6, 2024 TAC considers recommending initiation of public involvement for FY25-28 TIP;
- March 20, 2024 TPPB considers initiation of public involvement for FY25-28 TIP;
- March 25, 2024 April 23, 2024 30 day public comment period;
 April 3, 2024 Public Meeting #1: Copperas Cove Public Library, 4-6pm
 April 18, 2024 Public Meeting #2: CTCOG Offices, 12-1pm
- May 1, 2024 TAC considers recommending approval of the FY25-28 TIP;
- May 15, 2024 TPPB considers approving the FY25-28 TIP;
- June 18, 2024 KTMPO submit FY25-28 TIP to eSTIP (tentative deadline)

Action Needed: Consider recommending approval of the FY25-28 TIP.

Public Comment Summary Log

1. Background

The Transportation Improvement Program (TIP) is a 4-year transportation planning document that includes a detailed listing of projects reasonably expected to begin construction within a four-year period. A new TIP is developed every 2 years with the current TIP (covering FY23 to FY26) first approved in May 2022. The new FY25-28 TIP must be submitted to TxDOT by June 18, 2024.

Projects included in the TIP must be consistent with the Metropolitan Transportation Plan (MTP) and are chosen based on regional priority and available funding. The MTP is the 25-year long range planning document for KTMPO that includes a listing of significant regional projects that are fiscally constrained by expected revenues over the planning horizon. Projects must be included in the funded section of the MTP to receive state or federal funding.

Earlier this year KTMPO staff began developing a draft FY25-28 TIP in coordination with TxDOT staff. A timeline for the FY25-28 TIP development is provided below:

- February 14, 2024 TAC review draft FY25-28 TIP;
- February 21, 2024 TPPB review draft FY25-28 TIP;
- March 6, 2024 TAC considers recommending initiation of public involvement for FY25-28 TIP;
- March 20, 2024 TPPB considers initiation of public involvement for FY25-28 TIP;
- March 25, 2024 April 23, 2024 30-day public comment period;
 - April 3, 2024 Public Meeting #1: Copperas Cove Public Library
 - April 18, 2024 Public Meeting #2: Central Texas Council of Governments
- May 1, 2024 TAC considers recommending approval of the FY25-28 TIP;
- May 15, 2024 TPPB considers approving the FY25-28 TIP;
- June 18, 2024 KTMPO submit FY25-28 TIP to eSTIP (tentative deadline).

2. Our Objectives

The objectives of this Public Comment Period are to:

- Inform the public that KTMPO has developed a draft FY25-28 TIP that lists regional projects which are expected to be constructed within the next 4 years.
- Create meaningful opportunities for participation by providing pertinent information, actively listening, and seeking to understand;
- Provide an opportunity for the public to provide feedback; and
- Collecting and sharing the public's comments and concerns with the KTMPO decision-making bodies.

3. Tools and Techniques

KTMPO staff informed the public using these one-way channels of communication:

- The KTMPO website;
- The County Courthouses;
- The Texas Register; and
- Ran advertisements in two of the largest general circulation newspapers in our region.

KTMPO staff also used these two-way channels of communication:

- Facebook;
- In-person Public Meeting;
- Community Event; and
- In-person with a Live Virtual Option Public Meeting;

Refer to Tables 1 -3 for a summary of the Facebook Key Performance Indicators. Refer to Table 4 for a summary of the type of questions collected and responded to.

4. Public Comment Notifications and Events

Public Comments were accepted via email, telephone, social media, U.S. Postal Service mail, and in person at the public meeting. The Public Comment Period began March 25, 2024, and ended April 18, 2024.

The public was provided the following options to submit Public Comments:

Email: ktmpo@ctcog.org Phone: 254-770-2366 Social Media: Killeen-Temple Metropolitan Planning Organization www.facebook.com/KTMPO Mail to: James McGill Attn: FY2025-2028 Transportation Improvement Plan (TIP) P.O. Box 729 Belton TX 76513

On March 21, 2024, three calendar events were published on the KTMPO website, one for the public comment period beginning on March 25, 2024, and ending on April 23, 2024, and one each for the public meetings on April 3, 2024, and April 18, 2024. Also, on March 21, 2024, notices were posted at the Bell, Coryell, and Lampasas County Courthouses, on the Texas Register website, and the Central Texas Council of Governments lobby. On Saturday, March 23, 2024, advertisements were run in the Killeen Daily Herald and the Temple Daily Telegram. On March 25, 2024, at 12:00 AM, April 3, 2024, and April 18, 2024, Facebook videos were published, and two Facebook Events were created for the public meetings on April 3, 2024, and April 18, 2024. All online notices provided information regarding the Live Virtual Option information.

A copy of the FY25-28 TIP was linked to the website, the Facebook post and event calendar.

The first Public Meeting was held in Copperas Cove, Texas, on Wednesday, April 3, 2024, from 4:15 – 6:00 PM at the Copperas Cove Public Library. One KTMPO staff was present at this meeting and seven members of the public expressed an interest in learning about the proposed projects in the area. The respondents were citizens of Copperas Cove who frequent the library and an executive staff member with the City of Copperas Cove. KTMPO staff shared information regarding the US 190 Bypass Project that is expected to begin construction in 2026. All the respondents were in favor of the project and mentioned being thankful that the Local Contribution was zero dollars.

At the 2024 Kempner Family Wellness Fair community event, KTMPO hosted a table at the Kempner Family Community Development Center off 2808 in Kempner on Saturday, April 13, 2024, from 9:30 – 12:00 PM. One KTMPO staff was present at the Community Event. KTMPO staff spoke with five members of the community who attended the event. The respondents asked questions about KTMPO's work and were interested in the US 190 Bypass Project.

A second Public Meeting with a Live Virtual Option was held in Belton, on Thursday, April 18, 2024, from 12:00 – 1:00 PM at the Central Texas Council of Governments. Two KTMPO staff were present at the In-Person Meeting with the Live Virtual Option and two members of the public expressed an interest in learning about projects in their neighborhood. One respondent was a CTCOG staff member, and the other was a staff member of a partnering agency housed in the CTCOG building. KTMPO staff reviewed projects in Belton and in Harker Heights. The respondent who lives in Harker Heights mentioned looking forward to the upgrades on Warriors Path, as they were long overdue.

KTMPO staff provided a binder with the copy of the FY25-28 Transportation Improvement Plan (TIP), the KTMPO Public Comment Form, in English and in Spanish, a map at both Public Meetings and the Outreach Event, and Safe Streets and Roads for All business card.

5. Comment Summary

The Key Performance Indicators are based on three organic video posts.

The first post was published on March 25, 2024, reached 22 with zero engagement. Of the individuals who clicked on the 17-second video, 4 viewed it for at least 3-seconds. The Facebook Key Performance Indicator (KPI) is summarized in **Table 1**.

The second post (video) was published on April 3, 2024, reached 25, with two shares, two audience engagements, zero reactions and zero comments. Of the individuals who clicked on the 17-second video, 5 viewed it for at least 3-seconds. The Facebook KPI are summarized in **Table 2**.

The third post (video) was published on April 18, 2024, reached 316 with one share, two audience engagements, zero reactions and zero comments. Of the individuals who clicked on the 17-second video, 74 viewed it for at least 3-seconds. The Facebook KPI is summarized in **Table 3**.

Table 1

Ø	Killeen-Temple MPO is seeking public comment on the development of the draft FY2025-2028 Transportation Published by Anita Janke • March 25 · •							
6	Some i	nsights are	only availab	ble when the	e total is at	least 100.		
Post	Impression	ns 🚯	Post reach	0	Engager	nent 🚯		
25			22		0			
Inte	ractio	ns					6	
		0	e	•	2	•••		
8	Reaction	15		-	Ū	Ū	0	
P	Comme	nts					0	
	3-Secon	d Video Pla	ays				4	
*	Shares						0	
ŀ	Other Cl	licks						

Table 2

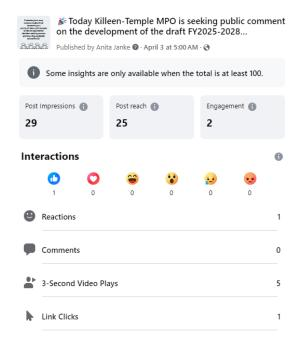
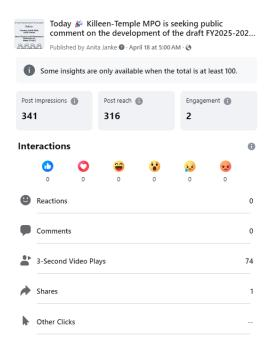


Table 3



The Comment Summary Log in Table 4 summarizes comments received at the Public Meetings, a Community Event and by email.

There were no comments received by mail, telephone, or social media. All respondents were in support of the FY25-28 Transportation Improvement Plan (TIP).

An overview of locations where comments were received:

- Public Meeting held at the Copperas Cove Public Library -1
- 2024 Kempner Family Wellness Fair Community Event 1
- Central Texas Council of Governments (CTCOG) 0
- Email 1

Table 4

Comment Number	Date Received	Commenter Name	Source	Comment	KTMPO Response
1	4/3/2024	Gary Young	In Person	Requested an electronic copy of the FY25-28 TIP.	Staff emailed a copy on 4/4/2024.
2	4/13/2024	Brian Parker	In Person	Asked when US 190 at FM 2808 would become the future I-14.	Staff did not have adequate information to respond; however, invited the respondent to sign up for the

					email distribution list, and he was agreeable.
3	4/20/2024	Whitney Cole	Email	 Establish a consistent speed limit of 65 MPH or higher (70 preferred) for all three lane portions of Interstate 14. There is no more of a discernible safety concern at the requested speed than there would be in any other one way three lane interstate or most FM and RM roads within the county and state. Turn FM 2484 into a 3 or 4 lane road from the Stillhouse Road turnoff heading east into Salado. If not, at a minimum repair the damage caused by 18 wheelers that creates lane changing potholes and bumps and/or restrict 18 wheeler, specifically rock haulers, from traveling this road. Review and adjust the road pathway, specifically the curvature on approach, of the intersection of Knights Way and Mountain Lion Road in Harker Heights. The positioning of the traffic lights makes the intersection appear closer upon approach although travelers still have to navigate the curve of the road. Imagine running a race where the finish 	Staff recommended respondent include the comments in the SS4A survey and interactive map. An invitation was extended to sign up for the email distribution list. The comments were also included in the KTMPO TAC and TPPB meeting packets and forwarded to appropriate jurisdictions.

	line is straight ahead, however to get from point A to the finish line you have to run a "J" pattern. That is what occurs here. In the current configuration, this creates a safety hazard of red light runners and lack of visibility to pedestrians and other travelers. -Area wide mandate of all cross walk intersections to comply to a countdown plus X seconds before light change. Using Harker Heights as an example, the pedestrian cross walk will count down when it hits zero, the light goes to a fast yellow and red. A 2-3 second delay here would allow for pedestrians to clear the roadway and not be a countdown for motorists to floor it to get to and through the intersection. Thanks for allowing us to give feedback. While I realize that this feedback is very specific to a set area of the county, I do hope that it is considered.	
--	--	--

Item #5

2050 MTP Fiscal Constraints



2050 MTP Fiscal Constraints

Background

As a requirement, the 2050 Metropolitan Transportation Plan (MTP) must be fiscally constrained to both short-range and long-range planning targets.

Short-Range Financial Planning

For short-range financial projections for the years 2024-2034, staff referred to TXDOT's Unified Transportation Program (UTP). The UTP is a 10-year financial plan organized into 12 funding categories, with each one addressing a specific type of work that addresses the State's transportation needs.

The table below summarizes anticipated funding:

UTP	FY2024	FY2025	FY2026	FY2027	FY2028	FY2029	FY2030	FY2031	FY2032	FY2033	FY2034	TOTAL
Cat 2	\$ 33,508,869	\$ 39,288,498	\$ 29,947,419	\$ 25,630,801	\$ 23,582,903	\$ 18,381,030	\$ 14,269,030	\$ 16,509,903	\$ 13,915,913	\$ 14,416,319	\$ 24,621,429	\$ 254,072,114
Cat 7	\$ 7,528,612	\$ 7,679,194	\$ 7,832,788	\$ 7,488,518	\$ 7,488,518	\$ 7,488,518	\$ 7,488,518	\$ 7,488,518	\$ 7,488,518	\$ 7,488,518	\$ 7,488,518	\$ 82,948,738
Cat 9	\$ 872,967	\$ 890,428	\$ 908,238	\$ 871,214	\$ 871,214	\$ 871,214	\$ 871,214	\$ 871,214	\$ 871,214	\$ 871,214	\$ 871,214	\$ 9,641,345
Cat 10CR	\$ 3,753,395	\$ 1,329,015	\$ 1,355,595	\$ 1,366,326	\$ 1,365,888	\$ 1,365,888	\$ 1,365,888	\$ 1,365,888	\$ 1,365,888	\$ 1,365,888	\$ 1,365,888	\$ 17,365,547

10 Year \$ 364,027,744 KTMPO KTMPO

Cat 4U	\$ 36,714,540	\$ 53,453,139	\$ 54,485,215	\$ 39,303,447	\$ 30,210,690	\$ 30,280,047	\$ 33,606,823	\$ 27,481,263	\$ 23,322,791	\$ 25,173,150	\$ 27,749,475	\$ 381,780,580
Cat 11	\$ 5,997,596	\$ 5,955,580	\$ 4,959,915	\$ 4,990,251	\$ 5,032,836	\$ 4,723,626	\$ 4,865,715	\$ 4,822,762	\$ 4,739,062	\$ 4,785,638	\$ 4,862,127	\$ 55,735,108
				-						-		Waco District

ALL Currently Draft Targets as of 1/31/2024

*Notes Cat 2: Metropolitan & Urban Corridor Projects Cat 4: Statewide Connectivity Corridor Projects - Urban Cat 7: Metropolitan Mobility & Rehabilitation Cat 9: Transportation Alternatives Cat 10: Carbon Reduction Cat 11: TxDOT District Transportation Maintenance, Safety, or Mobility Projects



Long-Range Financial Planning

For long-range financial projections for the years 2035-2050, staff referred to Texas Transportation Institute's (TTI) Transportation Revenue Estimator and Needs Determination or TRENDS (<u>http://trends-tti.tamu.edu</u>). The TRENDS Model is designed to provide transportation planners, policy makers, and the public with a tool to forecast revenues and expenses. Each option is hypothetical, scenarios may not reflect actual policy-based decisions during select years, and future funding is estimated and may not reflect actual funding received.

A user can control a number of scenarios related to assumptions regarding statewide transportation needs, population growth rates, fuel efficiency, inflation rates, taxes, fees, and other elements. By running different scenarios, the model provides the user with estimated future transportation funds.

TRENDS is updated on a monthly basis to include the latest cash forecasts and letting schedules from TxDOT. In addition, as updates regarding population forecasts, inflation rates, fuel efficiency, and other variables become available they will be incorporated into the model.

TRENDS Model Inputs

- Basic input: Population Growth Rate. Updates based on migration (Texas Demographic Center).
 - \circ $\;$ Low: half as previous decade
 - o Med: no option
 - High: same as previous decade (Default)
- **Basic input: Fuel Efficiency**. TVMT by vehicle type (personal/commercial) for fuel tax revenues (FHWA/Cambridge Systematics).
 - Low: Low MPG
 - Low-Med Average
 - Med: Med MPG (Default)
 - High: High MPG
- **Basic input: New Capacity**. Investment of additional state funds in increased transportation capacity. Additional billions of state dollars to be invested are entered along with year improvements begin/end.
 - 2030 Committee Report of Texas transportation infrastructure needs (Default) https://texas2030committee.tamu.edu/documents/final_022609_execsummary.pdf
- Advanced input: Other Transportation Variables. Maintenance variables, expense variables, inflation rates, gasoline and diesel taxes, fees, local revenue options, bond finance, economic impact, and other elements.

Model inputs are further detailed in the TRENDS Model User Guide. <u>https://trends-tti.tamu.edu/data/TRENDS%202.0%20User's%20Guide.pdf</u>



KTMPO 2035-2050 Trends Model Inputs

	Default	Low	Medium	High
		Basic Inputs		
State Population Growth Rate	High	Same as 2010-2015	Same as 2010-2015	Same as 2010-2015
Fuel Efficiency	Medium	Low MPG Personal/Commercial	Med MPG Personal/Commercial	High MPG Personal/Commercial
New Capacity	2030 Committee Report	No	No	\$5B in 2025
		Advanced Inputs		
State Gas Tax	No Increase	\$0.02 increase in 2040 and \$0.05 in 2050	\$0.06 increase in 2040 and 2050	\$0.10 increase in 2040 and 2050
State Diesel Tax	No Increase	\$0.02 increase in 2040 and \$0.05 in 2050	\$0.06 increase in 2040 and 2050	\$0.10 increase in 2040 and 2050
Federal Gas Tax	No Increase	\$0.02 increase in 2040 and \$0.05 in 2050	\$0.06 increase in 2040 and 2050	\$0.10 increase in 2040 and 2050
Federal Diesel Tax	No Increase	\$0.02 increase in 2040 and \$0.05 in 2050	\$0.06 increase in 2040 and 2050	\$0.10 increase in 2040 and 2050
TX Rate of Return on Federal Funds	90%	92%	95%	100%
Indexing the Gas Tax to CPI	No	No	Yes in 2035	Yes in 2035
% of State Gas Tax Increase to Transportation	Increase to 75% 80% 85%		85%	90%
Vehicle Registration Fees Increase	Vehicle Registration No Increase \$5 in 2040		\$15 in 2040	\$25 in 2040
Altemative Fuel	Medium; Bloomberg New Energy Finance trend	Slow	Medium ; Bloomberg New Energy Finance trend	Fast



	IM	PO Trends Model Oi	utputs	
		Revenue (In Millions)		
		Default Scenario		
	Short Range ¹	Long Range ²	Total	
Category 2	\$254.1	\$151.0	\$405.1]
Category 4	\$381.8	NA	\$381.8]
Category 7	\$83.0	\$229.6	\$312.6]
Category 9	\$9.6	\$17.3	\$26.9]
Category 10 CR	\$17.3	NA	\$17.3]
Category 11	\$55.7	\$29.9	\$85.6	1
Total	\$801.5	\$427.8	\$1,229.3	1
		Low Scenario		
	Short Range	Long Range	Total	
Category 2	\$254.1	\$117.6	\$371.7]
Category 4	\$381.8	NA	\$381.8	1
Category 7	\$83.0	\$186.0	\$269.0]
Category 9	\$9.6	\$13.5	\$23.1]
Category 10 CR	\$17.3	NA	\$17.3	1
Category 11	\$55.7	\$26.9	\$82.6]
Total	\$801.5	\$344.0	\$1,145.5	
		Medium Scenario		
	Short Range	Long Range	Total	
Category 2	\$254.1	\$171.3	\$425.4]
Category 4	\$381.8	NA	\$381.8	
Category 7	\$83.0	\$256.5	\$339.5	
Category 9	\$9.6	\$19.5	\$29.1]
Category 10 CR	\$17.3	NA	\$17.3]
Category 11	\$55.7	\$31.6	\$87.3	
Total	\$801.5	\$478.9	\$1,280.4	
		High Scenario		
	Short Range	Long Range	Total	
Category 2	\$254.1	\$304.8	\$558.9	
Category 4	\$381.8	NA	\$381.8	
Category 7	\$83.0	\$431.5	\$514.5	
Category 9	\$9.6	\$35.0	\$44.6	
Category 10 CR	\$17.3	NA	\$17.3	
Category 11	\$55.7	\$43.4	\$99.1	
Total	\$801.5	\$814.7	\$1,616.2	

TMPO Trends Model Outputs



Funding Category Details

Category 2 Metropolitan Area (TMA) Corridor Projects: Category 2 addresses mobility and added capacity projects on urban corridors within Metropolitan Planning Organization areas with a population greater than 50,000 but less than 200,000, to mitigate traffic congestion, as well as traffic safety, and roadway maintenance or rehabilitation. Projects must be located on the state highway system. The Texas Transportation Commission allocates funds to each metropolitan planning organization (MPO) in the state, by formula. MPOs select and score projects for this category. Common project types include roadway widening (both freeway and non-freeway), interchange improvements, and roadway operational improvements.

Category 4 Statewide Connectivity Corridor Projects: Category 4 addresses mobility on major state highway system corridors, which provide connectivity between urban areas and other statewide corridors. Projects must be located on the designated highway connectivity network that includes:

- Texas Highway Trunk System
- National Highway System (NHS)
- Connections to major seaports or border crossings
- National Freight Network
- Hurricane evacuation routes

Category 7 Metropolitan Mobility and Rehabilitation: Category 7 addresses transportation needs within the boundaries of MPOs with populations of 200,000 or greater — known as transportation management areas (TMAs). This funding can be used on any roadway with a functional classification greater than a local road or rural minor collector. Common project types include roadway widening (both freeway and non-freeway), new-location roadways, and interchange improvements.

Category 9 Transportation Alternatives Set-Aside Program: Category 9 handles the federal Transportation Alternatives (TA) Set-Aside Program. These funds may be awarded for the following activities: Construction of sidewalks, bicycle infrastructure, pedestrian and bicycle signals, traffic-calming techniques, lighting and other safety-related infrastructure, and transportation projects to achieve compliance with the Americans with Disabilities Act. Construction of infrastructure-related projects that provide safe routes for non-drivers.

Category 10 Carbon Reduction Program: Carbon Reduction Program addresses improvements designed to reduce transportation emissions, defined as carbon dioxide (CO2) emissions from on-road highway sources. Carbon Reduction funding is allocated to urbanized areas with populations over 200,000 (TMAs), areas with populations 50,000 to 200,000, and small areas with populations under 50,000. Some eligible projects include traffic management, congestion reduction technology, truck parking, energy efficient streetlights, traffic controls and options to reduce congestion using alternatives to single occupant vehicle trips, including public transportation, pedestrian and bicycle facilities, and shared/pooled vehicle trips.

Category 11 District Discretionary: Category 11 addresses TxDOT district transportation maintenance, safety, or mobility needs.



Staff Recommendation

While the TRENDS Model is updated frequently and produces a high quality estimate in future transportation revenues there are still many uncertainties in projecting long range transportation funding. Because of that staff makes the following recommendations for short-range and long-range fiscal constraints:

- 1. Utilize the 2025 UTP Category projections for short-range fiscal constraint
- 2. Select the default scenario from the TRENDS Model for long range-fiscal constraint

Action Needed: Recommend approval of short and long-range fiscal constraints.

Item #6

2023 Project Call Final Scores & Project Rankings for the 2050 MTP Project List



2023 Project Call Final Scores & Project Rankings for the 2050 MTP Project List

Background

KTMPO held a Call for Projects in September-October 2023 as part of the 2050 MTP development process. 107 projects (73 roadway and 34 livability) were received during the call. These projects have since been scored according to the objective and subjective criteria spelled out in the KTMPO Project Scoring Guidelines. These project scores will be utilized by staff to develop potential funding scenarios for the FY25-28 TIP and 2050 MTP.

Project Ranking

It is important to note that project ranking merely represents the calculated outcome (i.e. scores) of the developed scoring process with the addition of bonus points, if applicable. The desire is also that project ranking remains as true to the developed process as possible. Project ranking does not guarantee priority or funding order.

Staff also understands that there are additional factors outside of a project score which can impact how important one project is compared to another and acknowledges that project scoring and ranking is just one tool to use when determining project funding.

Bonus Points

The TAC has the option to assign bonus points to projects. Bonus point assignment is intended to provide flexibility for special situations and to provide better documentation and transparency for the normal giveand-take inherent to any process involving subjective scoring.

The assignment of bonus points is subject to specific criteria:

- The project must have some prominent characteristic which is not adequately covered by the selection criteria. A project whose purpose is to correct an unintended consequence or fine-tune the performance of a previously constructed project would also qualify for this criterion.
- The characteristic must have a regional benefit.
- The reasoning for the assignment of bonus points must be discussed openly and must be documented.

Action Needed: Consider recommending approval of the 2023 Project Call Final Scores & Project Rankings for the 2050 MTP Project List.

	Roadway (Category 2)								
Project ID	Project Name	Total Score	Roadway Project Ranking	Estimated Project Cost					
T15-06k	IH35 - IH14 to SL 363	73.27	1	\$ 725,000,000.00					
W50-01	SL 363 East Phase 1	63.49	2	\$ 70,000,000.00					
W50-02a	IH 14 Expansion East Phase 1	61.92	3	\$ 225,000,000.00					
B45-12	IH 35 Safety Improvements	60.24	4	\$ 1,800,000.00					
W40-04b	Loop 121 Phase 2	57.99	5	\$ 21,280,000.00					
W35-03	SH 195 - FM 3470 to Chaparral Road	57.49	6	\$ 75,000,000.00					
W35-04b	FM 439 Phase 2	56.54	7	\$ 23,000,000.00					
BW50-01	US 190 Freeway Extension West	55.09	8	\$ 95,000,000.00					
C50-04d	BUS 190 Phase 4	53.62	9	\$ 10,133,000.00					
C45-01	Fort Cavazos Access Ramps	53.11	10	\$ 11,822,489.00					
W35-04c	FM 439 Phase 3	52.83	11	\$ 18,000,000.00					
W30-21	SL 363 at FM 2305	52.29	12	\$ 20,000,000.00					
W50-02b	IH 14 Expansion East Phase 2	51.92	13	\$ 150,000,000.00					
C50-04b	BUS 190 Phase 2	51.32	14	\$ 10,503,000.00					
H30-01c	BUS 190 (VMB) Phase 3	50.99	15	\$ 4,623,500.00					
W35-04a	FM 439 Phase 1	50.89	16	\$ 28,000,000.00					
H30-01b	BUS 190 (VMB) Phase 2	50.20	17	\$ 4,623,500.00					
H45-01a	FM 2410 (Knights Way) Phase 1	49.92	18	\$ 6,664,800.00					
B40-10	FM 1670	49.63	19	\$ 14,319,000.00					
W35-08	FM 93 - FM 1741 to SH 36	49.18	20	\$ 40,000,000.00					
C50-04c	BUS 190 Phase 3	48.90	21	\$ 7,296,000.00					
H15-01	FM 3423 (Indian Trail Drive)	48.85	22	\$ 5,866,900.00					
W50-03	IH 14 at Nola Ruth	48.62	23	\$ 12,000,000.00					
H30-01a	BUS 190 (VMB) Phase 1	48.54	24	\$ 4,206,300.00					
H45-03	FM 3481 Phase 1	48.37	25	\$ 7,190,200.00					
W40-04c	Loop 121 Phase 3	44.67	26	\$ 10,080,000.00					
H30-03	FM 3219	43.47	27	\$ 16,366,500.00					
T40-07b	Outer Loop West Phase 2	43.32	28	\$ 36,000,000.00					
T45-15	Temple Outer Loop East	42.62	29	\$ 108,000,000.00					
T50-01	FM 2483 Widening	40.31	30	\$ 4,648,820.00					
H45-01b	FM 2410 (Knights Way) Phase 2	39.36	31	\$ 6,514,100.00					
H45-01c	FM 2410 (Knights Way) Phase 3	38.34	32	\$ 2,745,000.00					
B50-03	W 6th Ave	37.28	33	\$ 21,704,000.00					

Roadway (Category 7)

Project ID	Project Name	Total Score	Roadway Project		Estimated Cost		
, T35-36a	Veterans Memorial Blvd Enhancements		Ranking				
C45-01		59.95 53.11	1	\$ \$	15,000,000.00		
	Fort Cavazos Access Ramps		2	-	11,822,489.00		
B50-01	FM 93 (6th Ave) Pavement Improvements	52.57	2	\$	987,000.00		
K30-13b	Chaparral Road Phase 2	51.20	3	\$	35,000,000.00		
C50-01	Ashley Drive Connection	50.62	4	\$	1,267,000.00		
C45-04b	West Ave B Phase 2	48.12	5	\$	17,241,000.00		
N40-07	Warriors Path to IH 14	47.85	6	\$	10,140,000.00		
C45-04a	West Ave B Phase 1	46.86	7	\$	10,062,000.00		
H40-03c	Chaparral Road Phase 3	46.56	8	\$	5,500,000.00		
N40-06	Railroad Crossing Safety	46.15	9	\$	540,000.00		
H30-05c	Warriors Path Upgrade Phase 3	44.09	10	\$	5,500,000.00		
B40-07	Connell Street	43.22	11	\$	9,697,000.00		
B40-11b	Wheat Road Phase 2	42.52	12	\$	4,052,000.00		
C45-06b	Big Divide Road Phase 2	42.09	13	\$	19,270,000.00		
D50-02	Front Ave Downtown Connector	41.39	14	\$	1,490,630.00		
B45-10a	Southwest Parkway Phase 1	40.66	15	\$	6,038,000.00		
C45-06a	Big Divide Road Phase 1	40.32	16	\$	25,594,000.00		
C45-06c	Big Divide Road Phase 3	38.75	17	\$	22,250,000.00		
B40-11a	Wheat Road Phase 1	38.61	18	\$	6,357,000.00		
B30-02b	Shanklin Road West Phase 2	38.43	19	\$	7,905,000.00		
T50-02	Lake Pointe Drive Extension	37.90	20	\$	4,648,820.00		
T50-05	E Young Safety Realignment	37.40	21	\$	11,000,000.00		
B50-03	W 6th Ave	37.28	22	\$	2,745,000.00		
C50-02	Mashburn Road Bridge	38.18	23	\$	7,893,000.00		
C45-03	Courtney Lane	36.73	24	\$	7,392,000.00		
B45-08a	Mesquite Road Phase 1	36.60	25	\$	2,825,000.00		
B50-04	Taylors Valley Road	36.19	26	\$	6,719,000.00		
D50-01	Goates Road Neighborhood Connector	35.87	27	\$	3,117,890.00		
B40-11c	Wheat Road Phase 3	35.55	28	\$	27,449,000.00		
T50-06	E Ave H Expansion	34.29	29	\$	2,788,794.00		
N40-12	Jackrabbit Flat Road Freight Improvement	34.25	30	\$	5,510,000.00		
T50-03	Midway Drive Reconstruction	34.12	31	\$	25,000,000.00		
B30-01	George Wilson Road Extension	33.85	32	\$	8,779,000.00		
B40-09	West Ave D	33.83	33	\$	4,576,000.00		
B45-09	Toll Bridge Road	31.61	34	\$	5,527,350.00		
B30-03	Belton Outer Loop East	31.28	35	\$	14,288,000.00		
T50-04	Hartrick Bluff Road Widening	28.54	36	\$	4,000,000.00		
B45-11	Shanklin Road N-S	27.77	37	\$	7,935,000.00		
B30-02a	Shanklin Road West Phase 1	27.73	38	\$	11,844,000.00		
B45-08b	Mesquite Road Phase 2	27.69	39	\$	2,865,000.00		
B50-02	Capitol Way Extension	27.28	40	\$	1,264,000.00		
B45-10b	Southwest Parkway Phase 2	26.12	40	\$	4,096,000.00		

	Livability								
Project ID	Project Name	Total Score	Livability Project Ranking	Estimated Cost					
B40-08	Sparta Road SUP	62.37	1	\$ 845,000.00					
K45-02	Killeen-Ft Hood Regional Trail	62.21	2	\$ 15,000,000.00					
T45-02	3rd Street Sidewalks	62.09	3	\$ 3,500,000.00					
W50-05	BUS 190 Killeen Complete Streets	60.57	4	\$ 25,000,000.00					
B45-01b	Belton GT Rails to Trails Phase 2	58.84	5	\$ 1,864,000.00					
B45-05	Commerce/Industrial Park Blvd SUP	58.23	6	\$ 1,880,000.00					
T40-13b	Georgetown RR Trail Phase 2	57.79	7	\$ 6,402,480.00					
H50-04	FM 3423 (Indian Trail Drive) Sidewalk	57.52	8	\$ 2,180,000.00					
C50-04a	BUS 190 Phase 1 - Pedestrian Improvements	57.22	9	\$ 3,240,000.00					
B45-07	Ave H & Pearl Street Sidewalk	55.82	10	\$ 1,016,154.00					
B45-01a	Belton GT Rails to Trails Phase 1	55.80	11	\$ 3,558,000.00					
B50-05	SH 317 (Main Street) Sidewalk	55.70	12	\$ 892,000.00					
H50-03	Beeline Lane Pedestrian Improvements	54.38	13	\$ 1,430,000.00					
C50-03	BNSF Pedestrian Crossing	51.94	14	\$ 2,329,000.00					
B50-08	FM 436 Sidewalks	50.34	15	\$ 831,000.00					
H50-07	Ann Blvd Pedestrian Improvements	48.83	16	\$ 1,970,000.00					
T50-07	Cedar Road Safety Crossing	48.48	17	\$ 200,000.00					
B45-06	Central Ave Sidewalk	48.42	18	\$ 278,000.00					
T45-03	E Central Ave Sidewalks	47.93	19	\$ 800,000.00					
N40-11	Nolan Creek Off System Trail	47.79	20	\$ 3,250,000.00					
C50-04e	BUS 190 Phase 5 - Pedestrian Improvements	46.99	21	\$ 8,440,000.00					
B50-07	Nolan Creek Pedestrian Bridge	46.57	22	\$ 1,158,000.00					
N50-01	Dale Ave SRTS Project	45.95	23	\$ 1,230,000.00					
T50-08	W Adams Ave Bike-Ped Connectivity	45.69	24	\$ 2,425,332.00					
H50-02	Pima Trail Pedestrian Improvements	45.40	25	\$ 1,410,000.00					
H50-06	Modoc Drive Sidewalk & Trail	43.42	26	\$ 931,000.00					
T25-05	FM 2271 Trail	42.84	27	\$ 2,000,000.00					
T50-09	Crossroads Park Safety Crossing	41.50	28	\$ 400,000.00					
C50-06	Lehmann Trail	40.23	29	\$ 842,000.00					
C50-05	Kate Street Park Trail	39.08	30	\$ 982,000.00					
B45-04	Beal Street Sidewalk	38.63	31	\$ 722,000.00					
H50-05	Millers Crossing Pedestrian Improvements	37.40	32	\$ 334,500.00					
N40-09	Pleasant Hill Road Bicycle Lanes	36.30	33	\$ 765,000.00					
B50-06	East 24th Street Sidewalk	34.08	34	\$ 1,139,000.00					



_

This page intentionally left blank.

Item #7

2023 Project Call Funding Scenario for the FY25-28 TIP and 2050 MTP



2023 Project Call Funding Scenario for the FY25-28 TIP and 2050 MTP

Background

KTMPO held a Call for Projects in September-October 2023 as part of the 2050 MTP development process. 107 projects (73 roadway and 34 livability) were received during the call. These projects have since been scored and ranked according to the developed KTMPO scoring process. KTMPO receives funding through several different TxDOT Funding Categories and utilizes these estimates to develop possible funding scenarios.

Funding Sources

- Category 2 (Metropolitan Corridors)
- Category 7 (Metropolitan Mobility)
- Category 9 (Transportation Alternatives)
- Category 10CR (Carbon Reduction)

Projects allocated for FY25-28 will be placed in the current Transportation Improvement Program (TIP). Projects placed the out-years of FY29-34 will act as placeholder projects and are not guaranteed to be funded during the next TIP cycle (FY27-30 TIP).

		Cat 2	Cat 7	Cat 9	Cat 10
	Carry Over	\$-	\$ 18,328,682	\$ 2,011,710	\$-
FY25-28 Funding	Budget	\$ 118,449,621	\$ 30,489,018	\$ 3,541,094	\$ 5,416,824
	Programmed	\$ 64,170,000	\$ 18,773,166	\$-	\$ 5,618,552
	Available	\$ 54,279,621*	\$ 30,044,534	\$ 5,552,804	\$ -\$201,728

Funding Scenario Development

On April 24, 2024, there was a workshop held to review the final project scores and funding scenarios. Staff are preparing funding scenarios based off the discussions from the workshop. Staff utilized the approved project rankings and distributed the anticipated funds for Categories 2, 7, 9, and 10CR to maximize the number of projects funded while remaining mindful of each project's local priority preference and construction readiness.

Several updated funding scenarios are provided in your packet for discussion and consideration.

Action Needed: Consider recommending approval of the 2023 Project Call Funding Scenario for the FY25-28 TIP and 2050 MTP.

Scenario #5

			Cat 2		Cat 7		Cat 9	Cat 10		
	Carry Over	\$	-	\$	18,328,682	\$	2,011,710	\$	-	
	Budget	\$	118,449,621	\$	30,489,018	\$	3,541,094	\$	5,416,824	
FY25-28 Funding	Programmed	\$	64,170,000	\$	18,773,166	\$	-	\$	5,618,552	
	Available	\$54,279,621			\$30,044,534		\$5,552,804		-\$201,728	
		<u> </u>								
	Proposed Funding		\$57,778,149		\$29,542,104		\$6,236,000	\$	-	
	Remaining		-\$3,498,528		\$502,430		-\$683,196		-\$201,728	

		Scenari	o #5 (Heavy (CA	(T 2)		
MPO ID	Rank	Project Name	Funding Category		Estimated Cost	Programmed Amount (80%)	Let Date
W40-04b	5	Loop 121 Phase 2	2	\$	21,280,000	\$ 21,280,000	
C50-04d	9	BUS 190 Phase 4	2	\$	10,133,000	\$ 10,133,000	
C45-01	10	Fort Cavazos Access Ramps	2	\$	11,822,489	\$ 11,822,489	
T35-36a	5	Veterans Memorial Blvd Enhancements	2	\$	15,000,000	\$ 10,000,000	
H40-03c	8	Chaparral Road Phase 3 (Intersection)*	2	\$	5,678,325	\$ 4,542,660	
K30-13a	3	Chaparral Road Phase 1 a*	7	\$	54,000,000	\$ 21,000,000	
C50-01	4	Ashley Drive Connection	7	\$	1,267,000	\$ 1,013,600	
N40-06	9	Railroad Crossing Safety*	7	\$	540,000.00	\$ 432,000	
H30-05c	10	Warriors Path Upgrade Phase 3	7	\$	5,500,000	\$ 4,400,000	
D50-02	14	Front Ave Downtown Connector	7	\$	1,490,630	\$ 1,192,504	
B45-05	6	Commerce/Industrial Park Blvd SUP	7	\$	1,880,000	\$ 1,504,000	
B40-08	1	Sparta Road SUP	9	\$	845,000	\$ 676,000	
T45-02	3	3rd Street Sidewalks	9	\$	3,500,000	\$ 2,800,000	
T50-07	17	Cedar Road Safety Crossing	9	\$	200,000	\$ 160,000	
N40-11	20	Nolan Creek Off System Trail	9	\$	3,250,000	\$ 2,600,000	

Notes for Scenario 5: Heavy Cat 2 programing. Heavy cat 7 programing going to Chaparrel K30-13a (not fully funding it). Giving some of CAT 7 to livability for the Belton Commerce/Industrial Park SUP. In total CAT 7 funding 5 roadway and 1 livability. CAT 9 is funding 4 livability projects.

Scenario #6

			Cat 2		Cat 7	Cat 9		Cat 10	
FY25-28 Funding	Carry Over	\$	-	\$	18,328,682	\$	2,011,710	\$	-
	Budget	\$	118,449,621	\$	30,489,018	\$	3,541,094	\$	5,416,824
	Programmed	\$	64,170,000	\$	18,773,166	\$	-	\$	5,618,552
	Available	\$5	\$54,279,621		\$30,044,534		\$5,552,804	-\$201,728	
	Proposed Funding	\$3	31,413,000	:	\$32,079,253		\$4,448,923	\$	-
	Remaining	\$2	22,866,621		-\$2,034,719		\$1,103,881	-	\$201,728

		Scenar	rio #6 (NO C	at	2)		
MPO ID	Rank	Project Name	Funding Category	Es	timated Cost	Programmed Amount (80%)	Let Date
W40-04b	5	Loop 121 Phase 2	2	\$	21,280,000	\$ 21,280,000	
C50-04d	9	BUS 190 Phase 4	2	\$	10,133,000	\$ 10,133,000	
T35-36a	1	Veterans Memorial Blvd Enhancements	7	\$	15,000,000	\$ 8,000,000	
C45-01	2	Fort Cavazos Access Ramps	7	\$	11,822,489	\$ 11,822,489	
C50-01	5	Ashley Drive Connection	7	\$	1,267,000	\$ 1,013,600	
H40-03c	8	Chaparral Road Phase 3 (Intersection)*	7	\$	5,678,325	\$ 4,542,660	
N40-06	10	Railroad Crossing Safety*	7	\$	540,000.00	\$ 432,000	
H30-05c	11	Warriors Path Upgrade Phase 3	7	\$	5,500,000	\$ 4,400,000	
D50-02	15	Front Ave Downtown Connector	7	\$	1,490,630	\$ 1,192,504	
B40-08	1	Sparta Road SUP	9	\$	845,000	\$ 676,000	
T45-02	3	3rd Street Sidewalks	9	\$	3,500,000	\$ 2,800,000	
B45-07	10	Ave H & Pearl Street Sidewalk	9	\$	1,016,154	\$ 812,923	
T50-07	17	Cedar Road Safety Crossing	9	\$	200,000	\$ 160,000	

Notes for Scenario 6: Based on if CAT 2 funding is pulled for T15-06k. CAT 7 would just be funding 7 roadway projects and CAT 9 would be funding 4 livability projects.

Scenario #7

		Cat 2	Cat 7	Cat 9	Cat 10
	Carry Over	\$-	\$ 18,328,682	\$ 2,011,710	\$-
	Budget	\$ 118,449,621	\$ 30,489,018	\$ 3,541,094	\$ 5,416,824
FY25-28 Funding	Programmed	\$ 64,170,000	\$ 18,773,166	\$-	\$ 5,618,552
	Available	\$54,279,621	\$30,044,534	\$5,552,804	-\$201,728
	Proposed Funding	\$57,778,149	\$29,594,104	\$5,180,000	\$-
	Remaining	-\$3,498,528	\$450,430	\$372,804	-\$201,728

		Sc	enario #7					
MPO ID	Rank	Project Name	Funding Category	Est	timated Cost	Progra	mmed Amount (80%)	Let Date
W40-04b	5	Loop 121 Phase 2	2	\$	21,280,000	\$	21,280,000	
C50-04d	9	BUS 190 Phase 4	2	\$	10,133,000	\$	10,133,000	
C45-01	10	Fort Cavazos Access Ramps	2	\$	11,822,489	\$	11,822,489	
T35-36a	5	Veterans Memorial Blvd Enhancements	2	\$	15,000,000	\$	10,000,000	
H40-03c	8	Chaparral Road Phase 3 (Intersection)*	2	\$	5,678,325	\$	4,542,660	
K30-13a	3	Chaparral Road Phase 1 a*	7	\$	54,000,000	\$	16,000,000	
C50-01	4	Ashley Drive Connection	7	\$	1,267,000	\$	1,013,600	
N40-06	9	Railroad Crossing Safety*	7	\$	540,000.00	\$	432,000	
H30-05c	10	Warriors Path Upgrade Phase 3	7	\$	5,500,000	\$	4,400,000	
B40-07	11	Connell Street Phase 1*	7	\$	4,695,000	\$	3,756,000	
D50-02	14	Front Ave Downtown Connector	7	\$	1,490,630	\$	1,192,504	
T45-02	3	3rd Street Sidewalks	7	\$	3,500,000	\$	2,800,000	
B40-08	1	Sparta Road SUP	9	\$	845,000	\$	676,000	
H50-04	8	FM 3423 (Indian Trail Drive) Sidewalk	9	\$	2,180,000	\$	1,744,000	
T50-07	17	Cedar Road Safety Crossing	9	\$	200,000	\$	160,000	
N40-11	20	Nolan Creek Off System Trail	9	\$	3,250,000	\$	2,600,000	

Notes for Scenario 5: Heavy Cat 2 programing. Cat 7 programed for Chaparrel as much as possible with the addition of Connell Street. Some of CAT 7 going to livability for the T45-02 3rd street sidewalks. CAT 7 is funding 6 roadway projects and 1 livability project. CAT 9 funding 4 livability project.



_

This page intentionally left blank.

Item #8

2050 MTP Update



KTMPO 2050 MTP Update

Background

The Metropolitan Transportation Plan (MTP) is the 25-year document that outlines the state of current transportation, projects future needs, and offers projects and other methods for keeping the people and freight in the KTMPO region moving efficiently. The MTP encompasses all aspects of transportation planning as well as transportation projects within the KTMPO region. Each local entity submits projects within their jurisdiction for possible inclusion into the MTP, and the Transportation Planning Policy Board (TPPB) prioritizes these projects based on the needs of the region. This plan is required to be updated every five years.

Chapter Updates

During review of the existing 2045 MTP staff determined that some chapters are extremely out of date and needed to be fully rewritten while other chapters would be okay with only updated information. Chapter 2 (Long Range Transportation Planning) and Chapter 5 (Transit) are two of the chapters that staff have rewritten with the help of HCTD staff for the transit chapter.

Since these chapters underwent significant change staff wanted to provide the TAC an opportunity to review and provide feedback prior to the official public comment period. These chapters are included with the meeting materials for the TAC's review.

Public Engagement Timeline

An updated 2050 MTP Public Engagement Schedule included in the packet for review and discussion.

Action Needed: No action needed; for discussion only.



2050 MTP Public Engagement Schedule

May 2024

June 3 – July 17, 2024	2050 MTP 45 day public comment period
DATE TBD	Public Meeting #1
DATE TBD	Public Meeting #2
June 5, 2024	TAC reviews draft 2050 MTP
June 19, 2024	TPPB reviews draft 2050 MTP
July 10, 2024	TAC considers adoption of 2050 MTP (pending public comments)
July 24, 2024	TPPB considers adoption of 2050 MTP

Notes:

- KTMPO staff will initiate the public comment period according to 2023 PEP guidelines, providing the appropriate notice to TAC and Policy Board members beforehand.
- All TAC and Policy Board members will receive a copy of the full draft MTP prior to the initiation of the public comment period.
- More than the 2 required public hearings may be held.
- The TAC's approval on July 10 will be pending any public comments received during the end of the public comment period.
- Staff is proposing this accelerated timeline due to the lapse of the current 2045 MTP on May 15, 2024 so approval can come in July rather than in August.



This page intentionally left blank.

Item #9

SS4A Grant Update



Safe Streets & Roads for All (SS4A) Grant Update

Standing agenda item for staff to provide updates on the CTCOG-KTMPO-Coryell County Joint SS4A Grant.

- Safety Task Force Meetings
- In-Kind Match Update

SS4A In-Kind/Invoice Tracker July 2023 - March 2024									
Total Spent:	In-Kind Match (20%) Total:	In-Kind Received Total:	In-Kind Hours Received Total:						
\$380,092.43 \$60,589.91 \$100,856.74 670.5									

- Leadership & Public Engagement Meetings
- Draft SS4A Project Listing Update



Website Link: <u>ss4acentraltexas.org</u>

Action Needed: No action needed; for discussion only.

Item #10

Public Comment Received



Public Input Received

KTMPO has been collecting public comments received online, via emails, public hearings, meetings, social media accounts, web maps and other forms of communication. Staff bring these to the TAC and TPPB on a regular basis to ensure the MPO boards are aware of public concerns and have the opportunity to respond accordingly. Public input received through the previous month is included in meeting packet.

Action Needed: No action needed; for discussion only.



Agenda Item # 10

Public Comment Log										
Date	Means of Public Comment	Public Comment	Public Comment Topic	Jurisdiction						
4/20/2024	Email	Establish a consistent speed limit of 65 MPH or higher (70 preferred) for all three lane portions of Interstate 14. There is no more of a discernible safety concern at the requested speed than there would be in any other one way three lane interstate or most FM and RM roads within the county and state. Turn FM 2484 into a 3 or 4 lane road from the Stillhouse Road turnoff heading east into Salado. If not, at a minimum repair the damage caused by 18 wheelers that creates lane changing potholes and bumps and/or restrict 18 wheeler, specifically rock haulers, from traveling this road. Review and adjust the road pathway, specifically the curvature on approach, of the intersection of Knights Way and Mountain Lion Road in Harker Heights. The positioning of the traffic lights makes the intersection appear closer upon approach although travelers still have to navigate the curve of the road. Imagine running a race where the finish line is straight ahead, however to get from point A to the finish line you have to run a "J" pattern. That is what occurs here. In the current configuration, this creates a safety hazard of red light runners and lack of visibility to pedestrians and other travelers. Area wide mandate of all cross walk intersections to comply to a countdown plus X seconds before light change. Using Harker Heights as an example, the pedestrian cross walk will count down when it hits zero, the light goes to a fast yellow and red. A 2-3 second delay here would allow for pedestrians to clear the roadway and not be a countdown for motorists to floor it to get to and through the intersection. Thanks for allowing us to give feedback. While I realize that this feedback is very specific to a set area of the county, I do hope that it is considered. <u>49</u>	Safety	TxDOT / HH / Salado/ KTMPO						



4/22/2024	Email	A citizen was asking if there are ride options for senior citizens or people with disabilities in the City of Troy area that need to go to Dr. visits or for shopping. One of the citizens is sight impaired. Currently there is a fixed route from Belton to Temple and plans for future routes with these programs? How much would the City of Troy have to subsidize this transportation service? How can I engage Troy citizens in this planning process?	Public Transit	HCTD
-----------	-------	--	-------------------	------

Item #11

Director's Update



Director's Update

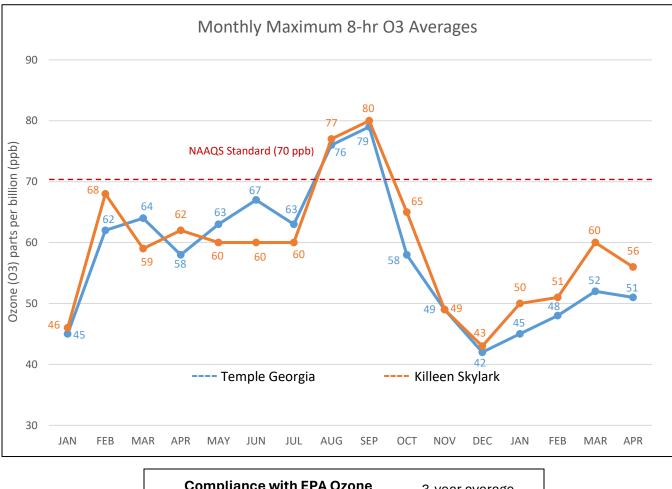
- a) Listed below are the upcoming KTMPO meetings:
- May 15, 2024 Transportation Planning Policy Board
- June 5, 2024 Technical Advisory Committee
- June 12, 2024 Bicycle Pedestrian Advisory Committee
- June 19, 2024 Transportation Planning Policy Board

All meetings are scheduled for 9:30am at the Central Texas Council of Governments offices in Belton, Texas, unless otherwise noted (i.e. – electronic meeting).

- b) Texas Veteran's Commission Grant
- c) Other Updates:
- AMPO Conference September 24-27 in Salt Lake City
 - <u>Click Here</u> for more information.



d) Air Quality



	n pliance w r d: 4th Hig		3-year average (Calculated on	
	2022	22 2023 2024*	2024*	April 26, 2024)
Temple	67	76	51	63
Killeen	69	76	56	65

Action Needed: No action needed; for discussion only.

KTMPO Meeting Attendance

KTMPO TPPB Meeting Attendance													
Entity	Name	Date Appointed	10/25/2023	11/15/2023	12/13/2023	1/24/2024	2/21/2024	3/20/2024	4/17/2023	5/15/2024	6/19/2024	7/24/2024	8/21/2024
Belton	Mayor David Leigh	1/14/2020	М		М	Р	М	М	М				
Copperas Cove	Councilmember Fred Chavez	1/24/2023	-		-	М	М	М	Р				
Harker Heights	Mayor Michael Blomquist	5/16/2023	Р		М	М	М	М	Р				
Killeen	Councilmember Riakos Adams	7/25/2022	М		М	М	М	М	-				
Killeen	Councilmember Ramon Alvarez	7/25/2022	-		-	М	-	М	-				
Killeen	Councilmember Jessica Gonzalez	9/6/2023	М		-	-	-	-	-				
Temple	Mayor Tim Davis	8/15/2013	Р		Р	М	М	Р	Μ				
Temple	Councilmember Susan Long	5/17/2018	М	Meeting	М	М	М	-	М				
Temple	Councilmember Mike Pilkington	11/16/2023	-	Canceled	-	Р	М	Р	М				
Bell County	Judge David Blackburn	3/11/2019	Р		P(online)	Р	-	-	Р				
Coryell County	Judge Roger Miller	-	0		М	М	-	М	М				
Lampasas County	Bobby Carroll	6/28/2021	-		-	-	-	-	-				
TxDOT Waco District	Stan Swiatek	-	М	-	Р	М	-	Р	М				
TxDOT Brownwood District	Greg Cedillo	1/17/2023	-		0	Р	-	P(O)	-				
нстр	Raymond Suarez	10/25/2023	М		Р	-	М	М	Р				

KTMPO TODE Monting Attends

Attendance Legend								
Member	М							
Proxy	Р							
Online	0							
Not Present								

				КТМРО Т	AC Meeting A	ttendance							
Entity	Name	Date Appointed	10/4/2023	11/4/2023	12/6/2023	1/10/2024	2/14/2024	3/6/2024	4/3/2024	5/1/2024	6/5/2024	7/10/2024	8/7/2024
Belton	Bob Van Til	10/13/2020	М	М	М	М	М	М	-				
Copperas Cove	Bobby Lewis	11/20/2018	Р	М	М	М	М	М	М				
Harker Heights	Kristina Ramirez	11/10/2020	Р	М	М	М	Р	М	М				
Killeen	Kent Cagle	1/14/2020	М	М	М	Р	Р	-	-				
Temple	Jason Deckman	3/17/2021	М	М	М	М	М	М	М				
Bell County	Bryan Neaves		М	М	М	М	М	М	М				
Coryell County	Judge Roger Miller		-	-	0	М	0	М	-				
Lampasas County	Bobby Carroll	6/28/2021	-	-	-	-	-	-	-				
HCTD	Darrell Burtner	10/23/2020	-	Р	Р	М	М	М	М				
Small and Rural Rep	Mayra Cantu	12/13/2023	-	-	-	М	-	М	М				
TxDOT Waco District	Victor Goebel	12/4/2017	0	0	0	0	М	-	М				
TxDOT Brownwood District	Jason Scantling				Р	-	-	-	O(P)				

Grant Opportunities

Multimodal Project Discretionary Grant

On March 28, 2024 USDOT opened its NOFO for the FY 2025-26 Multimodal Project Discretionary Grant. There will be \$5.1 billion available for the FY 2025-26 MPDG funding cycle. Funding includes:

- \$1.7 billion for the <u>National Infrastructure Project Assistance (Mega) program</u>: The Mega program invests in large, complex projects that are difficult to fund by other means and are likely to generate national or regional economic, mobility, or safety benefits. Eligible projects include highway, bridge, freight, port, passenger rail, and public transportation projects of national or regional significance. 50% of funds are available for projects above \$500 million, and 50% are available for projects between \$100 million and \$500 million.
- \$2.7 billion for the <u>Infrastructure for Rebuilding America (INFRA) program</u>: The INFRA program awards grants to multimodal freight and highway projects of national or regional significance to improve the safety, accessibility, efficiency, and reliability of the movement of freight and people in and across rural and urban areas. Eligible projects will improve safety, generate economic benefits, reduce congestion, enhance resiliency, eliminate supply chain bottlenecks, and improve critical freight movements. Award amounts are \$5-100 million.
- \$780 million for the <u>Rural Surface Transportation Grant (Rural) program</u>: The Rural program is dedicated specifically to projects in rural areas, including highway, bridge, and tunnel projects that help improve freight, safety, and provide or increase access to agricultural, commercial, energy, or transportation facilities that support the economy of a rural area. 10% of awards will be less than \$25 million and 90% above.
- Eligible applicants include states, MPOs, political subdivisions, and local governments. Awards can cover up to 60% of project costs for MEGA and INFRA with 80% federal share (80% and 100% for Rural).

The deadline to apply is May 6, 2024. For more information and to apply, click here!

FY 2025 Bridge Investment Program

FY 2025 Bridge Investment Program applications are due **October 1, 2024** (Planning) and **November 1, 2024** (Construction). This program allows for grants for Large Bridge Projects (project>\$100 million), Bridge Projects (projects=/<\$100 million), and planning. Large Bridge Projects have a minimum grant amount of \$50 million with a minimum 50% match, Bridge Projects have a minimum grant amount of \$2.5 million with a 20% match, and there is no minimum grant amount for planning grants. Eligible applicants include local governments, MPOs, states, special purpose district, political subdivisions of the state, or a multi-jurisdictional group of those entities. Eligible projects must replace, rehabilitate, preserve, or protect bridges or culverts on the National Bridge Inventory. For more information and to join, click <u>here</u>!

Websites:

Grants.Gov: https://www.grants.gov/

TxDOT: https://www.txdot.gov/government/funding.html

USDOT: https://www.transportation.gov/grants

FTA: https://www.transit.dot.gov/funding/grants/grant-programs

TERP: https://www.tceq.texas.gov/airquality/terp

KTMPO Contacts, Acronyms, and Terms



metropolitan planning organization

Chair:

Judge Roger Miller Coryell County 800 E. Main Street Gatesville, TX 76528 Phone: (254) 865-5911, ext. 2222 countyjudge@coryellcounty.org Alternate:

Vice Chair:

Councilmember Susan Long City of Temple 2 N. Main Street Temple, TX 76501 Phone: (254) 774-5700 susan.long@templetx.gov

Alternate: Jason Deckman, James Billeck

Mayor David Leigh

City of Belton 333 Water Street Belton, TX 76513 Phone: (254) 933-1000 <u>dkleigh@beltontexas.gov</u> Alternate: Sam Listi, Bob Van Til

Councilmember Fred Chavez

City of Copperas Cove 914 S. Main Street Copperas Cove, TX 76522 Phone: (254) 547-4221 <u>fchavez@copperascovetx.gov</u> Alternate: Ryan Haverlah, Bobby Lewis

Mayor Michael Blomquist

City of Harker Heights 305 Miller's Crossing, Harker Heights, TX 76548 Phone: (254) 953-5600

mblomquist@harkerheights.gov Alternate: David Mitchell, Kristina Ramirez

Councilmember Riakos Adams

City of Killeen 101 N. College Street Killeen, Texas 76541 Phone: (254) 290-5330 <u>radams@killeentexas.gov</u> Alternate: Jessica Gonzalez

Councilmember Ramon Alvarez

City of Killeen 101 N. College Street Killeen, TX 76541 Phone: (254) 383-7981 ralvarez@killeentexas.gov Alternate:

Updated on March 20, 2024

Councilmember Jessica Gonzalez

City of Killeen 101 N. College Street Killeen, TX 76541 Phone: (254) 392-2719 jgonzalez@killeentexas.gov Alternate:

Mayor Tim Davis

City of Temple 2 N. Main Street Temple TX 76501 Phone: (254) 298-5301 <u>tdavis@templetx.gov</u> Alternate: Jason Deckman, James Billeck

Councilmember Mike Pilkington

City of Temple 2 N. Main Street Temple TX 76501 Phone: (254) 534-1472 mpilkington@templetx.gov

Alternate: Jason Deckman, James Billeck

Judge David Blackburn

Bell County 101 E. Central Avenue Belton, Texas 76513 Phone: (254) 933-5105 David.blackburn@bellcounty.texas.gov Alternate: Bobby Whitson

Commissioner Bobby Carroll

Lampasas County 409 S Pecan Street Lampasas, TX 76550 Phone: (512) 734-1860 bobbycarroll49@yahoo.com Alternate: Joe England

Raymond Suarez

Hill Country Transit District General Manager 4515 W US 190 Belton, TX 76513 Phone: (254) 933-3700 <u>rsuarez@takethehop.com</u> Alternate: Darrell Burtner

Stan Swiatek, P.E.

TxDOT Waco District Engineer 100 S. Loop Drive Waco, TX 76704 Phone: (254) 867-2700 <u>Stan.swiatek@txdot.gov</u> Alternate: Victor Goebel. Brenton Lane

POLICY BOARD

Greg Cedillo, P.E.

TxDOT Brownwood District Engineer 2495 Hwy 183 North Brownwood, TX 76802 Phone: (325)643-0410 <u>greg.cedillo@txdot.gov</u> Alternate: Jason Scantling

NON VOTING MEMBERS

Brian Dosa Ft. Cavazos Public Works Director Building 4612 Fort Cavazos, TX 76544 Phone: (254) 287-2113 brian.l.dosa.civ@army.mil Alternate: Kristina Manning

Justin P. Morgan

Federal Highway Administration, Texas Division 300 East 8th Street, Rm 826 Austin, Texas 78701 (512) 536-5943 Justin.morgan@dot.gov



Bob van Til

Belton Planning Director 333 Water Street Belton, TX 76513 Phone: (254) 933-5813 <u>bvantil@beltontexas.gov</u> Alternate: Sam Listi

Robert Lewis

Copperas Cove Planning Director P.O. Drawer 1449 Copperas Cove, TX 76522 Phone: (254) 547-4221 rlewis@copperascovetx.gov Alternate: Ryan Haverlah

Kristina Ramirez

Harker Heights Planning Director 305 Miller's Crossing Harker Heights, TX 76548 Phone: (254) 953-5663 <u>kramirez@harkerheights.gov</u> Alternate: David Mitchell, Yvonne Spell

Kent Cagle

Killeen City Manager 101 N. College St., Killeen, TX, 76541 Phone: (254) 501-7700 kcagle@killeentexas.gov Alternate: Andrew Zagars

Jason Deckman

Temple Senior Planner 2 N. Main Street Temple, TX 76501 Phone: (254) 298-5668 <u>bchandler@templetx.gov</u> Alternate: Brian Chandler, Don Bond, Brynn Myers, Erin Smith, David Olson

Bryan Neaves, P.E.

Bell County Engineer P. O. Box 264 Belton, TX 76513 Phone: (254) 933-5275 bryan.neaves@bellcounty.texas.gov Alternate: Malcolm Miller

Judge Roger Miller

Coryell County Main Street Annex 800 E. Main Street Gatesville, TX 76528 Phone: (254) 865-5911, ext. 2221 countyjudge@coryellcounty.org Alternate:

Commissioner Bobby Carroll

Lampasas County 409 S. Pecan Street Lampasas, TX 76550 Phone: (512) 734-1860 bobbycarroll49@yahoo.com Alternate: Joe England

Victor Goebel, P.E.

TxDOT Waco District Director of Transportation Planning & Development 100 S. Loop Drive, Waco TX 76704-2858 Phone: 254-867-2873 <u>victor.goebel@txdot.gov</u> Alternate: Brenton Lane

Jason Scantling, P.E.

TxDOT Brownwood District Director of Transportation Planning & Development 2495 Hwy 183 North, Brownwood, TX 76802 Phone: 325-643-0411 jason.scantling@txdot.gov Alternate: Jodie Kelly

TECHNICAL ADVISORY COMMITTEE

Darrell Burtner

Hill Country Transit District Director of Urban Operations, 4515 W US 190 Belton, TX 76513 Phone: (254) 933-3700 <u>dburtner@takethehop.com</u> Alternate: Derek Czapnik

Mayra Cantu

City of Bartlett - City Administrator 140 W Clark Street Bartlett, TX 76511 Phone: (254) 527-3219 <u>mayra.cantu@bartlett-tx.us</u> Alternate: Katie Sandoval



TECHNICAL ADVISORY COMMITTEE

NON VOTING MEMBERS

Brian Dosa Ft. Cavazos Public Works Director Building 4612 Fort Cavazos, TX 76544 Phone: (254) 287-2113 brian.l.dosa.civ@army.mil

Justin P. Morgan

Federal Highway Administration, Texas Division 300 E. 8th Street, Rm 826 Austin, TX 75093 justin.morgan@dot.gov

Todd Gibson

TxDOT TPP MPO Coordinator 118 E. Riverside Dr. Austin, TX 78704 Phone: (512) 486-5048 todd.gibson@txdot.gov

Michael Yates

TxDOT Belton Area Engineer 410 W. Loop 121 Belton, TX 76513 Phone: (254) 939-3778 <u>stephen.kasberg@txdot.gov</u>

Kara Escajeda

Nolanville City Manager 101 N. 5th Street Nolanville. TX 76559 Phone: (254) 698-6335 kescajeda@nolanvilletx.gov



Chair Geary McCabe Sun Country Cycling/Citizen Representative Phone: (254) 447-7793 Email: geary.mccabe@gmail.com

Vice Chair Kara Escajeda Nolanville City Manager Phone: (254) 317-5004 101 North 5th Street, Nolanville, TX 76559 Email: <u>kescajeda@nolanvilletx.us</u>

Jason Deckman Temple Senior Planner - Transportation Phone: (254) 298-5668 2 North Main Street, Temple, TX 76501 Email: jdeckman@templetx.gov Alternate: Brian Chandler, Kelly Atkinson

Joe Dyer Belton Park and Recreation Superintendent Phone: (254) 317-0687 P.O. Box 120 401 N Alexander, Belton, TX 76513 Email: jdyer@beltontexas.gov

Jeff Achee Harker Heights Park and Recreation Director Phone: (254) 953-5657 305 Miller's Crossing, Harker Heights, TX 76548 Email: jachee@harkerheights.gov

Kelly Snook

Killeen Assistant Director of Recreation Services Phone: (254) 501-8841 2201 E Veterans Memorial Blvd, Killeen, TX 76543 Email: <u>KSnook@killeentexas.gov</u>

Jeff Stoddard

Copperas Cove Parks & Recreation Director Phone: (254) 542-2719 1206 W Ave B, Copperas Cove, Texas 76522 Email: jstoddard@copperascovetx.gov

Daniel Davila

TxDOT Waco District Phone: (254) 867-2728 100 S. Loop Drive, Waco, TX 76704 Email: <u>Daniel.davila@txdot.gov</u>

BICYCLE/PEDESTRIAN ADVISORY COMMITTEE

Gene Roberts Ft. Cavazos Phone: (254) 402-9432 Email: <u>edward.e.roberts4.civ@army.mil</u>

Keller Matthews BS&W Cycling Club/Citizen Representative 600 S 25th St, Temple, TX Email: <u>kellbiker@gmail.com</u>

Chad Welch Tri-City Bicycles/Citizen Representative 112 N East St, Belton, TX 76513 Email: <u>welchc01@live.com</u> Alternate: Mike Anderson

Mike Anderson Tri-City Bicycles/Citizen Alternate Email: <u>mikeande@att.net</u>



Chair:

Jason Deckman Senior Transportation Planner City of Temple 2 N. Main St., Ste. 102 I Temple, TX 76501 Phone: (254) 298-5668 jdeckman@templetx.gov

Tiffany Melvin

President,NASCO 4347 W. Northwest Hwy, Suite 130-250 Dallas, TX 75220 Phone: (214) 744-1042 tiffany@nasconetwork.com

Kara Escajeda

City Manager City of Nolanville 101 N. 5th St Nolanville, TX 76559 Phone: (254) 698-6335 <u>Kara.escajeda@ci.nolanville.tx.us</u>

Chris Cochran

Operations Manager Temple & Central Texas Railway (Patriot Way) 3111 Eberhart Rd. Temple, TX 76504 Phone: (254) 931-9545 chris.cochran@patriotrail.com

Jim Butler

General Manager Fikes Wholesale P.O. Box 6115 2828 Industrial Blvd Temple, TX 76501 Phone: (254) 774-1932 jbutler@gpscarriers.com

Ginger Watkins

Economic Development Director Cameron Industrial Foundation 102 E. First St. Cameron, TX 76520 Phone: (254) 697-4970 gwatkins@cameronindustrialfoundati on.com

Elvar "JR" Leal

Trainmaster Temple & Central Texas Railway 3111 Eberhart Road Temple, Texas 76504 Phone: (904) 518-2129 Elvar.Leal@Patriotrail.com

Keith Sledd

Executive Director Heart of Texas Defense Alliance 2916 Illinois Ave Killeen, TX 76543 Phone: 254-690-4045 <u>keith.sledd@hotda.org</u>

FREIGHT ADVISORY COMMITTEE



STAFF

Uryan Nelson MPO Director Phone: (254) 770-2373 uryan.nelson@ctcog.org

James McGill Planning Manager Phone (254) 770-2366 james.mcgill@ctcog.org

Anna Barge Special Projects Coordinator anna.barge@ctcog.org

Hope Davis Planner I hope.geiger@ctcog.org

Anita Janke Planner I Phone (254) 770-2364 anita.janke@ctcog.org

Callie Tullos Planner I Phone (254) 770-2376 callie.tullos@ctcog.org

Dominic Elizondo Regional Planner Phone (254) 770-2379 dominic.elizondo@ctcog.org

Tane'ya Floyd GIS Technician Phone (254) 770-2387 tane'ya.floyd@ctcog.org



Commonly Used Transportation Related Acronyms and Terms

Organizations	Terms
ктмро	ТМА
Killeen – Temple Metropolitan Planning Organization	Transportation Management Area
ТРРВ (КТМРО)	MAP - 21
Transportation Planning Policy Board	Moving Ahead for Progress in the 21 st Century (legislation replaced SAFETEA-LU in July 2012)
TAC (KTMPO)	SAFETEA – LU
Technical Advisory Committee	Safe, Accountable, Flexible, Efficient Transportation Equity Act
FHWA	MPO
U.S. Department of Transportation Federal Highway Administration	Metropolitan Planning Organization
FTA	UPWP
U.S. Department of Transportation Federal Transit Administration	Unified Planning Work Program
TxDOT	MTP
Texas Department of Transportation	Metropolitan Transportation Plan
TCEQ	TIP
Texas Commission on Environmental Quality	Transportation Improvement Program
TTI	STIP
Texas A&M Transportation Institute	Statewide Transportation Improvement Program
CTCOG	STP-MM
Central Texas Council of Governments	Surface Transportation Program – Metropolitan Mobility
HCTD or "The HOP"	ТАР
Hill Country Transit District	Transportation Alternatives Program
CTRTAG	UTP
Central Texas Regional Transportation Advisory Group	Unified Transportation Program
BPAC	CMAQ
Bicycle and Pedestrian Advisory Committee	Congestion Mitigation and Air Quality Improvement Program
	UA or UZA
	Urbanized Area
	EJ or "Title VI"
	Environmental Justice
	CMP
	Congestion Management Process
	ITS
	Intelligent Transportation Systems
	NAAQS
	National Ambient Air Quality Standards

A comprehensive listing with definitions is available under Transportation Planning Resources at <u>www.ktmpo.org</u>. Pages 61-65 of the publication "The Transportation Planning Process... is a great resource for commonly used Transportation terms.

2045 MTP Project Listing



metropolitan planning organization

				ropolitan Transportation							
			Short Range Funded (2023-2032	CATEGORY 2 PROJECTS (METROPOLITA				rovement Pro	grain (TP))	
KTMPO ID	CSJ Number	Project Name	Project Limits	Project Description	Project Ranking ¹	Prioritized List ¹	Estimated Cost ²	MPO Approved Funding	Estimated Let Date ³	Environmental Considerations ⁴	Funding ^{5,6}
	0231-01-003 0231-19-003 0231-02-067	US 190 Bypass	0.6 mi W of FM 2657 to 0.15 mi E of Clarke Rd	Widen from two lane to four lane divided highway and construct interchanges.	3	3	\$127,770,036	\$62,014,000	2026		
C45-02	3623-01-008	SH 9 Turnaround	SH 9 to Business 190	Construct an interchange turnaround from eastbound SH 9 to westbound Business 190	20	6	\$2,918,425	\$2,156,000	2025		Allocation: \$149,510,900 FY23-26 UTP Fiscal Constraint: \$148.877.762
W35-07	0320-06-008	Loop 363	Lucius McCelvey Dr to Industrial Blvd	Expand to four lanes, add intersections at Lucius McCelvey Dr & Industrial Blvd	16	20	\$95,263,716	\$84,000,000	2026	н	1125-20 011 Histai Constraint. 9140,077,702
T45-18	0320-01-079	SH 95 Turn Lanes	Barnhardt Rd to 0.6 mi. S of Barnhardt Rd	Construct turn lanes on the west side of SH 95 for acceleration and deceleration	22	25	\$1,596,066	\$1,340,900	2023		
				CATEGORY 4 PROJECTS (STATEWIDE CO	DNNECT	IVITY)					
KTMPO ID	CSJ Number	Project Name	Project Limits	Project Description	Project Ranking ¹	Prioritized List ¹	Estimated Cost ²	Approved Funding	Estimated Let Date ³	Environmental Considerations ⁴	Funding ^{5,6}
	0231-01-003 0231-19-003 0231-02-067	US 190 Bypass	0.6 mi W of FM 2657 to 0.15 mi E of Clarke Rd	Widen from two lane to four lane divided highway and construct interchanges.	3	3	\$127,770,036	\$52,734,000	2026		Allocation: \$54,734,000 FY23-26 UTP Fiscal Constraint: \$101,065,650
W35-07	0320-06-008	Loop 363	Lucius McCelvey Dr to Industrial Blvd	Expand to four lanes, add intersections at Lucius McCelvey Dr & Industrial Blvd	16	20	\$95,263,716	\$2,000,000	2026	н	F125-20 01F Fiscal Constraint. \$101,005,050
			CATEGORY 7 PROJ	ECTS (SURFACE TRANSPORTATION PRO	GRAM-	METRO	POLITAI	N MOBILI	TY)		
KTMPO ID	CSJ Number	Project Name	Project Limits	Project Description	Project Ranking ¹	Prioritized List ¹	Estimated Cost ²	MPO Approved Funding	Estimated Let Date ³	Environmental Considerations ⁴	Funding ^{5,6}
K30-13a	0909-36-175	Chaparral Rd Phase 1	SH 195 to E Trimmier Rd	Widen Chaparral Rd between SH 195 and E Trimmier Rd from 2 lanes to 4 lanes with a continuous center turn lane. Add 8 ft bicycle lane and 5 ft sidewalk or Shared Use Path (SUP) on both sides of the road.	1	1	\$15,282,838	\$12,880,000	2026		
T40-07a	0909-36-168	Temple Outer Loop West-Phase I	522 ft S of Jupiter Dr to 20 ft N of Riverside Trail	Widen Old Waco Rd (future Outer Loop West) from two lane to four lane divided roadway with a curb and gutter, Phase 1.	17	4	\$17.442.689	\$10.298.198	2023	P. H	
N40-03	0909-36-184							+	2025	Р, П	
		Old Nolanville Rd Bridge	Bridge on Old Nolanville Rd to IH-14	Reconstruct bridge on Old Nolanville Rd at South Nolan Creek and add a SUP (Shared Used Path) next to the roadway from the Bridge to IH-14.	9	5	\$2,289,448	\$1,924,841	2023	P, n	
D45-01	0909-36-186	Old Nolanville Rd Bridge W Main St/Luther Curtis Rd	Bridge on Old Nolanville Rd to IH-14 Church Ave to Lee Mays Blvd	Reconstruct bridge on Old Nolanville Rd at South Nolan Creek and add a SUP (Shared		5	\$2,289,448 \$3,506,528			Р, П	Allocation: \$38,647,758 (includes transit)
D45-01 H30-05b	0909-36-186 0909-36-171			Reconstruct bridge on Old Nolanville Rd at South Nolan Creek and add a SUP (Shared Used Path) next to the roadway from the Bridge to IH-14. Rehabilitate and widen W Main St/Luther Curtis Rd from 2 to 3 lanes; add center turn	9	-		\$1,924,841	2023	н н	Allocation: \$38,647,758 (includes transit) FY23-26 UTP Fiscal Constraint: \$30,421,580
		W Main St/Luther Curtis Rd	Church Ave to Lee Mays Blvd	Reconstruct bridge on Old Nolanville Rd at South Nolan Creek and add a SUP (Shared Used Path) next to the roadway from the Bridge to IH-14. Rehabilitate and widen W Main St/Luther Curtis Rd from 2 to 3 lanes; add center turn lane and install 12 ft Shared Use Path (SUP). Upgrade Warriors Path by adding a left turn lane, reconstructing the curb & gutter, and	9	7	\$3,506,528	\$1,924,841 \$2,958,262	2023		
H30-05b S45-01	0909-36-171	W Main St/Luther Curtis Rd Warrior's Path Phase 2	Church Ave to Lee Mays Blvd FM 2410 (E Knights Rd) to Pontotoc Trace	Reconstruct bridge on Old Nolanville Rd at South Nolan Creek and add a SUP (Shared Used Path) next to the roadway from the Bridge to IH-14. Rehabilitate and widen W Main K/Luther Curtis Rd from 2 to 3 lanes; add center turn lane and install 12 ft Shared Use Path (SUP). Upgrade Warriors Path by adding a left turn lane, reconstructing the curb & gutter, and adding a 6 ft sidewalk on the west side of the road. PuVerize the existing asphalt, stabilize the remaining base and apply two inch HMAC surface along Royal Street from Smith Branch Rd to FM 2268; install ribbon curb on both	9 33 36	7 8	\$3,506,528 \$5,455,014	\$1,924,841 \$2,958,262 \$3,581,020	2023 2023 2024		
H30-05b S45-01	0909-36-171 0909-36-183 0015-05-051	W Main St/Luther Curtis Rd Warrior's Path Phase 2 Royal St Improvements	Church Ave to Lee Mays Blvd FM 2410 (E Knights Rd) to Pontotoc Trace Smith Branch Rd to FM 2286 (Main St) SH 317 (Main St.) to IH-35	Reconstruct bridge on Old Nolanville Rd at South Nolan Creek and add a SUP (Shared Used Path) next to the roadway from the Bridge to IH-14. Rehabilitet and widen W Main SVLuther Curits Rd from 1 to 3 lanes; add center turn lane and install 12 ft Shared Use Path (SUP). Upgrade Warriors Path by adding a left turn lane, reconstructing the curb & gutter, and adding a 6 ft sidewalk on the west side of the road. Pulverize the existing asphalt, stabilize the remaining base and apply two inch HMAC surface along Royal Street from Smith Branch Rd to FM 2268; install ribbon curb on both sides of the road and sidewalk on one side of the road.	9 33 36 46 2	7 8 9 2	\$3,506,528 \$5,455,014 \$2,266,255 \$3,516,414	\$1,924,841 \$2,958,262 \$3,581,020 \$2,100,000 \$2,550,480	2023 2023 2024 2024		
H30-05b S45-01	0909-36-171 0909-36-183 0015-05-051	W Main St/Luther Curtis Rd Warrior's Path Phase 2 Royal St Improvements	Church Ave to Lee Mays Blvd FM 2410 (E Knights Rd) to Pontotoc Trace Smith Branch Rd to FM 2286 (Main St) SH 317 (Main St.) to IH-35	Reconstruct bridge on Old Nolanville Rd at South Nolan Creek and add a SUP (Shared Used Path) next to the roadway from the Bridge to IH-14. Rehabilitate and widen W Main S/Luther Curtis Rd from 2 to 3 lanes; add center turn lane and install 12 ft Shared Use Path (SUP). Upgrade Warriors Path by adding a left turn lane, reconstructing the curb & gutter, and adding a 6 ft sidewalk on the west side of the road. Pulverize the existing asphalt, stabilize the remaining base and apply two inch HMAC surface along Royal Street from Smith Branch Rd to FM 2268; install ribbon curb on both sides of the road and sidewalk on one side of the road. Construct 5 ft sidewalks along both sides of E 6th Ave (FM 93) from SH 317 (Main St) to IH 35.	9 33 36 46 2	7 8 9 2	\$3,506,528 \$5,455,014 \$2,266,255 \$3,516,414	\$1,924,841 \$2,958,262 \$3,581,020 \$2,100,000 \$2,550,480	2023 2023 2024 2024		
H30-05b S45-01 B45-02	0909-36-171 0909-36-183 0015-05-051 0015-18-007	W Main St/Luther Curtis Rd Warrior's Path Phase 2 Royal St Improvements E 6th Ave Sidewalk	Church Ave to Lee Mays Blvd FM 2410 (E Knights Rd) to Pontotoc Trace Smith Branch Rd to FM 2286 (Main St) SH 317 (Main St.) to IH-35 MPO CAT	Reconstruct bridge on Old Nolanville Rd at South Nolan Creek and add a SUP (Shared Used Path) next to the roadway from the Bridge to IH-14. Rehabilitet and widen W Main SYLubter Curits Rd from 2 to 3 lanes; add center turn lane and install 12 ft Shared Use Path (SUP). Upgrade Warrios Path by adding a left turn lane, reconstructing the curb & gutter, and adding a 6 ft sidewalk on the west side of the road. Pulverize the existing asphalt, stabilize the remaining base and apply two inch HMAC surface along Royal Street from Smith Branch Rd to FM 2268; install ribbon curb on both sides of the road and sidewalk on one side of the road. Construct 5 ft sidewalks along both sides of E 6th Ave (FM 93) from SH 317 (Main St) to IH- 35. CGORY 9 PROJECTS (TRANSPORTATION	9 33 36 46 2 ALTERN Project	7 8 9 2 VATIVE Prioritized	\$3,506,528 \$5,455,014 \$2,266,255 \$3,516,414 PROGRA Estimated	\$1,924,841 \$2,958,262 \$3,581,020 \$2,100,000 \$2,550,480 AM) MPO Approved	2023 2023 2024 2024 2024 2026 Estimated	H Environmental	FY23-26 UTP Fiscal Constraint: \$30,421,580

			STATEWIC	DE CATEGORY 9 PROJECTS (SAFE ROUTE	S TO S	CHOOL	PROGRA	AM)			
KTMPO ID	CSJ Number	Project Name	Project Limits	Project Description	Project Ranking ¹	Prioritized List ¹	Estimated Cost ²	MPO Approved Funding	Estimated Let Date ³	Environmental Considerations ⁴	Funding ^{5,6}
D45-02	0909-36-180	Troy - Mays Middle School SRTS	On Lee Mays Blvd and Luther Curtis Rd to Raymond Mays Middle School	Construct 0.2 miles of accessible sidewalks with crosswalks and ADA ramps.	N/A	N/A	\$280,225	\$277,571	2022	N/A	
R45-01	0909-36-188	Bartlett Elementary Safe Routes to School	Robinson St to N Evie St, south to Bell St	Construct approximately 2,050 linear ft of 6 ft wide reinforced concrete sidewalk with crosswalk, 2 ADA curb ramps and signage to cross SH 95. Additional signage and 5 crosswalks with 10 ADA curb ramps will be added to other local cross streets.	N/A	N/A	\$860,748	\$835,054	2024	N/A	Allocation: \$1,112,625 Fiscal Constraint: n/a
			CA	TEGORY 10 PROJECTS (CARBON REDUC	CTION I	PROGR/	AM)				
KTMPO ID	CSJ Number	Project Name	Project Limits	Project Description	Project Ranking ¹	Prioritized List ¹	Estimated Cost ²	MPO Approved Funding	Estimated Let Date ³	Environmental Considerations ⁴	Funding ^{5,6}
K45-03	0909-36-185	W Rancier Ave	Ft Hood St (SH 195) to W S Young Dr	Construct 6 ft wide concrete sidewalk, pedestrian signals, ADA ramps and crosswalks along W Rancier Ave.	1	1	\$3,853,727	\$2,592,000	2024		
T40-13a	0909-36-173	Georgetown Railroad Trail Phase 1	S 31st St (FM 1741) to 0.04 mi. E of S 5th St	Construct 10 ft wide hike and bike trail along the old Georgetown Railroad route between 31st St and 5th St.	3	3	\$2,336,487	\$1,600,000	2024		Allocation: \$5,618,552
S45-03	0909-36-187	Williams Road Sidewalks	FM 2484 to W Village Rd	Construct ADA accessible sidewalks adjacent to Williams Rd from FM 2484 to W Village Rd.	19	5	\$769,585	\$517,619	2024		Fiscal Constraint: \$6,382,447
A45-03	0909-36-197	HCTD Micro Transit Technology	Hill Country Transit	Capital expenditures for technology, new fleet types, facilities planning, and wayfinding signage for transition to new Micro Transit services	N/A	N/A	\$1,136,166	\$908,933	2026		
			CATEGOR	Y 10 PROJECTS (SUPPLEMENTAL TRANS	SPORTA	TION P	ROGRAN	√IS)			
KTMPO ID	CSJ Number	Project Name	Project Limits	Project Description	Project Ranking ¹	Prioritized List ¹	Estimated Cost ²	MPO Approved Funding	Estimated Let Date ³	Environmental Considerations ⁴	Funding ^{5,6}
T40-07a	0909-36-168	Temple Outer Loop West-Phase I	522 ft S of Jupiter Dr to 20 ft N of Riverside Trail	Widen Old Waco Rd (future Outer Loop West) from two lane to four lane divided roadway with a curb and gutter, Phase 1.	17	4	\$17,442,689	\$5,000,000	2023	Р, Н	Allocation: \$10,000,000
T35-36a	0320-01-074	Veterans Memorial Blvd Phase II	Ave O to 0.15 mi S of Ave U	Reconstruct and widen to a 4 lane divided arterial with curb & gutter, enhanced landscaping and lighting, sidewalks, and trails.	11	15	\$11,690,396	\$5,000,000	2026		Fiscal Constraint: n/a
				CATEGORY 3 LOCALLY FUNDED F	ROJEC	TS					
KTMPO ID	CSJ Number	Project Name	Project Limits	Project Description	Project Ranking ¹	Prioritized List ¹	Estimated Cost ²	MPO Approved Funding	Estimated Let Date ³	Environmental Considerations ⁴	Funding ^{5,6}
C45-01	3623-01-004	Fort Hood Access Ramps	Old Georgetown Rd to BNSF Railway	Construct exit ramp from SH 9 to Tank Destroyer Blvd from and entrance ramp from Old Georgetown Rd to SH 9.	N/A	N/A	\$6,181,758	\$5,015,690	2026		
B45-13	0909-36-192	E Central Ave Bridge Replacement	E Central Ave Bridge @ Nolan Creek to Spring St	Remove the E Central Ave bridge over Nolan Creek. Extend Spring St east and construct new bridge over Nolan Creek; reconnect to Central Ave on east side of the creek.	N/A	N/A	\$6,177,511	\$4,435,426	2026		Local Contribution (Cat 3) Allocation: \$14,966,738 Fiscal Constraint: n/a
T35-36a	0320-01-074	Veterans Memorial Blvd Phase II	Ave O to 0.15 mi S of Ave U	Reconstruct and widen to a 4 lane divided arterial with curb & gutter, enhanced landscaping and lighting, sidewalks, and trails.	11	15	\$11,690,396	\$5,000,000	2026		
				TRANSIT PROJECTS							
KTMPO ID	CSJ Number	Project Name	Project Limits	Project Description	Project Ranking ¹	Prioritized List ¹	Estimated Cost ²	MPO Approved Funding	Estimated Let Date ³	Environmental Considerations ⁴	Funding ^{5,6}
A45-02	0909-36-191	HCTD Bus Replacement	Killeen UZA - Four, Temple UZA - Two	Purchase buses to provide transportation.	N/A	N/A	\$2,354,957	\$2,354,957	2024		(Cat 7) Allocation: \$2,354,957 Fiscal Constraint: see above
			GROUPED PROJ	ECTS							4 Year Total TIP Allocation: \$127,015,545
KTMPO ID	CSJ Number	Project Name	Project Limits	Project Description	FY2023-2026 TIP						*Excludes grouped projects, matches current TIP financial summary
G01-PE	Various CSJs	Preventative Projects	Various Locations	Various Descriptions	\$0						10 Year Total UTP Fiscal Constraint: \$275,205,025
G03-MT	Various CSJs	Maintenance Projects	Various Locations	Various Descriptions	\$83,664,398						MTP 10 Year Short Range Fiscal Constraint: \$49,500,000
G04-BR	Various CSJs	Bridge Projects	Various Locations	Various Descriptions	\$22,016,200]					MTP Long Range Fiscal Constraint: \$405,700,000
G06-SA	Various CSJs	Safety Projects	Various Locations	Various Descriptions	\$5,296,852]					
G07-LA	Various CSJs	Landscaping Projects	Various Locations	Various Descriptions	\$187,200]					
G09-BP	Various CSJs	Bike & Pedestrian Projects	Various Locations	Various Descriptions	\$603,413]					

		Propose	ed Roadway, Transp	ortation Choices/Livability,Transit	, and	Prever	tative	Maintenance I	Projects	
		<u> </u>	<u>, , , , , , , , , , , , , , , , , , , </u>	ROADWAY PROJECTS						
KTMPO ID	CSJ Number	Project Name	Project Limits	Project Description	Project Ranking ¹	Prioritized List ¹	Estimated Cost ²	Estimated Let Date ³	Environmental Considerations ⁴	Funding ^{5,6}
W40-04a2	N/A	Loop 121 Phase 1b	IH-14 to IH-35	Widen 2 In to 4 In with raised median, 10' SUP, 6' sidewalk	2	2	\$21,280,000	2025		
T40-07b	0909-36-174	Outer Loop West Phase 2	Riverside Trail to IH-35 Frontage Rd	Widen and new construction 4 ln, trail	6	4	\$28,000,000	2027	Р, Н	Categories 2, 7
C45-04	N/A	W Avenue B Phase 1	N 1st St to Courtney Ln	Widen to consistent 4 CLT, 11' shared use path, 6' sidewalk	4	10	\$8,982,400	2025		Years 5-10 Short Range Allocations: \$140,806,400 UTP 10-Year Fiscal Constraint: \$298,473,423
W40-04b	N/A	Loop 121 Phase 2	IH-35 to FM 436	Widen 2 In to 4 In with raised median, 10' SUP, 6' sidewalk	7	12	\$10,080,000	2029		Available: \$532,130
B40-11	N/A	FM 2271	FM 1670 to FM 439	New construction 2 ln, 10' shared use path	8	13	\$55,664,000	TBD		*Available = UTP constraint - TIP allocations - Short Range Cat 2, 7, 9 allocations
W30-17	1835-01-026	FM 93 - Phases 1 and 2	SH 317 to Wheat Rd	Widen from 2 ln to 4 ln divided, shared use path	12	16	\$16,800,000	2026	EJ, H, P	
T15-06k	0015-14-109	IH 35	US 190 to LP 363	Widen from 6 ln to 8 ln	5	11	\$308,000,000	2031	EJ, H	
W30-23	0184-04-051	US 190	FM 1741 to FM 436	Expand to 4 FRWY with grade separation and FRTG	10	14	\$115,360,000	2029		Categories 2, 7 Years 11-25 Long Range Allocations: \$466,097,128
C45-05	N/A	W Avenue B Phase 2	Courtney Ln to Bermuda St	Expand to 2 In WB, 1 In EB, CLT, 11' shared use path	13	17	\$15,153,600	2027		MTP Long Range Fiscal Constraint: \$364,100,000
K30-23	N/A	Jasper Dr overpass	Daisy Dr to S 2nd St	Widen to 8 ln	14	18	\$27,583,528	TBD		Available: -\$101,997,128
K40-11	N/A	W S Young Dr	Illinois Ave to Elms Rd	Access management	15	19	\$15,680,000	TBD		
K40-24	N/A	Featherline Rd	Stagecoach Rd to Chaparral Rd	Widen to 4 CLT with roundabouts at Stagecoach and W S Young	17	21	\$8,832,748	TBD		
B45-12	N/A	IH-35 @ IH-14 Interchange Safety	Connell St to E Ave H	Add messaging boards, striping, improve pavement, other safety improvements	18	22	\$2,016,000	TBD		
H15-01	N/A	FM 3423 (Indian Trail Dr)	IH-14 to BUS US 190 (VMB)	Add center turn lane, 6' sidewalk both sides	19	23	\$6,570,928	2026		
W25-02	0184-02-056	SH 36	SH 317 to Lake Belton Bridge	Widen from 2 In to 4 In divided	21	24	\$44,800,000	TBD		
W35-04	0836-03-069	FM 439	Roy Reynolds Dr to FM 3219	Widen from 2 In to 4 In CLT	22	26	\$13,440,000	2045		
C45-08	N/A	BUS 190 Phase 2b	Leonard Rd to Robertson Ave	Remove CLTto change to 4D with median, 11' shared use path, 6' sidewalk	23	27	\$5,264,000	2027		
W35-03	N/A	SH 195	FM 3470 to Chaparral Rd	Expand to 4 FRWY with FRTG	24	28	\$58,744,000	TBD		
B40-10	N/A	FM 1670	IH-14 to Three Creeks Blvd	Widen 2 In to 4 In, 10' shared use path	25	29	\$6,320,563	TBD		
K40-16	N/A	E Trimmier Rd	Stagecoach Rd to Chaparral Rd	Widen to 5 lanes - assume 4 CLT	26	30	\$6,772,640	TBD		
H45-01	N/A	E FM 2410 (Knight's Way) Phase 1	Cedar Knob Rd to Warriors Path	Widen 2 In to 4 In CLT	27	31	\$6,392,512	2026		Regionally Significant Unfunded List: \$530,942,577
B40-07	N/A	Connell St	IH-14 to Loop 121	Widen 2 In to 4 In with raised median, 10' shared use path, 5' sidewalk	28	32	\$8,400,000	TBD		Regionally Significant Onlined List. \$550,542,577
K40-17	N/A	W Trimmier Rd	Stagecoach Rd to Chaparral Rd	Widen to 4 CLT	29	33	\$7,698,684	TBD		
C45-07	N/A	BUS 190 Phase 2a	Georgetown Rd (FM 116) to Leonard Rd	Remove CLTto change to 4D with median, 11' shared use path, 6' sidewalk	30	34	\$11,312,000	2026		
D40-01	N/A	N Waco Rd (Old US 81)	W Main St to Big Elm Rd	Widen to 2 CLT, 12' shared use path	31	35	\$16,240,000	2023		
T45-15	N/A	Outer Loop East	IH-35 to FM 93	New construction 4 In divided, hike & bike trail	32	36	\$82,880,000	TBD		
H45-03	3409-01-007	FM 3481 (Stillhouse Lake Rd) Phase 1	Prospector Trail to Proposed Chaparral Rd intersection	Widen 2 In to 4 In CLT	34	37	\$7,276,640	2040		
W35-08	N/A	FM 93	FM 1741 to SH 36	Widen from 2 In to 4 In with median, grade separated at RR crossing	35	38	\$59,360,000	TBD		
H30-01	N/A	BUS US 190 (Veterans Memorial Blvd)	N Roy Reynolds Rd to IH-14	Reduce to 2 In, 10' sidewalks both sides	37	39	\$9,296,000	2035		
B40-08	N/A	Sparta Rd	Loop 121 to Dunns Canyon Rd	New construction right turn lane Loop 121 to school, 10' path Tiger Dr to Dunns	38	40	\$1,680,000	TBD		
C45-03	N/A	Courtney Ln	Fairbanks St to N 1st St (FM 116)	Add a center turn land, 10' shared use path, 6' sidewalk	39	41	\$4,631,200	2023		
W30-21	N/A	Loop 363 Intersection	LP 363 @ FM 2305	Reconstruct the interchange	40	42	\$22,400,000	TBD		

C45-09	N/A	BUS 190 Phase 2c	Robertson Ave to E Ave D	Remove CLT to change to 4D with median, 11' shared use path, 6' sidewalk	42	43	\$9,689,120	2027		
C45-06	N/A	Big Divide Rd Phase 1	Colorado Dr to W Ave B (FM 1113)	Expand to 4 CLT, 6' sidewalk both sides	43	44	\$13,552,000	2025		
B40-09	N/A	Avenue D West	Near Kennedy Ave to Wheat Rd	New construction 2 In 10' shared use path	44	45	\$5,508,720	TBD		
B45-10	N/A	Southwest Parkway South	Loop 121 to Shanklin Rd W	New construction 3 ln, 10' shared use path, 5' sidewalk	45	46	\$6,272,000	TBD		
N40-07	N/A	Warrior's Path Extension Phase 1	Old Nolanville Rd to IH-14	New construction 2 In	47	47	\$6,387,646	2027		
H45-02	N/A	E FM 2410 (Knight's Way) Phase 2	Warriors Path to Rummel Rd	Widen 2 In to 4 In CLT	48	48	\$6,354,320	2030		
B30-02	N/A	Shanklin Rd W Outer Loop	E end of Three Creeks Subdivision to IH-35	New construction 4 In 10' shared use path	49	49	\$13,238,400	TBD		
N40-06	N/A	Railroad Crossing Safety	RR Crossings @ Pleasant Hill Rd, N 5th St, Main St, & Jackrabbit Rd	Upgrade RR crossings	50	50	\$903,578	2021		
B45-11	N/A	Shanklin Rd N-S	Loop 121 to Shanklin Rd E-W	New construction 3 ln, 10' shared use path, 5' sidewalk	51	51	\$6,720,000	TBD		Regionally Significant Unfunded List: \$530,942,577
B30-03	N/A	Belton Outer Loop East	IH-35 @ Shanklin Rd to FM 436	New construction 2 ln, 10' shared use path	52	52	\$13,507,200	TBD		
B45-09	N/A	Toll Bridge Rd	Elmer King Rd to Shanklin Rd	Widen to 4 In collector, 10' shared use path	53	53	\$10,080,000	TBD		
B40-02	N/A	Southwest Parkway North	Loop 121 to Huey Dr	Widen to collector and extend, 5' sidewalk both sides	54	54	\$1,579,200	2024		
N40-12	N/A	Paddy Hamilton Rd/Jackrabbit Rd	IH-14 @ Paddy Hamilton Rd to IH-14 @ Jackrabbit Rd	Widen roads with shoulders	55	55	\$7,022,400	2024		
N45-01	N/A	FM 439 Spur	IH-14 to Lonesome Oak Dr	Add traffic light and turn lane	56	56	\$1,310,400	2022		
B30-01	N/A	George Wilson Rd extension	FM 93 to FM 439	New construction 2 ln, 10' shared use path	57	57	\$1,553,422	TBD		
B45-08	N/A	Mesquite Rd	IH-35 to Shanklin Rd	Widen to collector and extend, 5' sidewalk both sides	58	58	\$5,936,000	TBD		
H30-03	N/A	FM 3219	BUS US 190 (VMB) to FM 439	Widen from 2 In to 4 In divided and elevate, 6' sidewalks on both sides	59	59	\$15,320,256	2050		
C25-02	N/A	FM 1113	Signal Light at FM 116/Ave B to Summers Rd	Widen from 2 to 4 lanes with ADA-compliant sidewalks	N/A	N/A	N/A	N/A	н	
C25-04	N/A	North Side Loop	FM 1113 to FM 116	Widen from 2 to 4 lanes with raised median curb and gutter with enclosed storm drainage	N/A	N/A	N/A	N/A	-	
C40-01	N/A	FM 116 South	Copperas Cove City Limits to SH 201	Upgrade Ivy Gap Rd and Ivy Mountain Rd to FM status, widen roadway from 2 to 5 lanes with curb and gutter	N/A	N/A	N/A	N/A	EJ, L, H, ARZ	
H30-05c	N/A	Warriors Path Upgrade Phase 3	Nolan Middle School to Old Nolanville Rd (northern limit)	Upgrade existing roadway and sidewalks; add traffic signal at Old Nolanville Rd	N/A	N/A	\$9,150,700	N/A	No	
H40-04	N/A	E FM 2410	E side from FM 2410 Community Park to Simmons Rd	Expand roadway to include curb and gutter, access management control, turning lanes, drainage improvements, and context sensitive solutions	N/A	N/A	N/A	N/A	EJ, L, H	
H40-03 ⁶	N/A	Chaparral Rd	FM 3481 to Killeen City Limits on Chaparral Rd	Widen and straighten roadway and construct hike and bike trail	N/A	N/A	N/A	N/A	н	Unscored/Unfunded List
K30-13b	0909-36-172	Chaparral Rd Phase 2	Chaparral @ E Trimmier Rd to Chaparral @ FM 3481	Widen from 2 to 4 lanes with a center turn lane and curb and gutter. Phase 2	N/A	N/A	\$6,459,248	N/A	_	
N40-08	N/A	Warrior's Path Extension Phase II	US 190 to FM 439	Construct 2 lane roadway	N/A	N/A	N/A	N/A	_	
N40-10	N/A	FM 439 Safety Improvements	FM 439 at Lonesome Oak Dr	Add turning lane, shoulder expansion and possible traffic signals/signs	N/A	N/A	N/A	N/A	_	
W30-06	N/A	Killeen Airport Entrance	SH 201 at Killeen Airport Entrance	Construct interchange	N/A	N/A	N/A	N/A	EJ, H	

				TRANSPORTATION CHOICES/LIVABIL	ITY PRC	DJECTS				
KTMPO ID	CSJ Number	Project Name	Project Limits	Project Description	Project Ranking ¹	Prioritized List ¹	Estimated Cost ²	Estimated Let Date ³	Environmental Considerations ⁴	Funding ^{5,6}
K45-04	N/A	Veterans Memorial Blvd	Ft Hood St (SH 195) to WS Young Dr	Construct 6' wide concrete sidewalk, pedestrian signals, ADA ramps and crosswalks.	7	8	\$3,360,000	TBD		
T40-13b	0909-36-194	Georgetown Railroad Trail Phase 2	Leon River to S 31st St (FM 1741)	Construct 10 ft wide hike/bike trail	8	9	\$2,607,360	2025		Category 9:
K45-02	N/A	Killeen-Ft Hood Regional Trail	W Elms Rd @ Robinett Rd to Clear Creek Rd (SH 201)	Construct a 10'-12' wide concrete sidewalk/trail.	4	6	\$8,400,000	TBD		Years 5-10 Short Range Allocations: \$18,934,384
B45-05	N/A	Commerce/Industrial SUP	Sparta Rd to SH 317	Construct 10 ft wide shared use path on east side of Commerce St and north side of Industrial Park Rd	5	7	\$1,381,333	TBD		UTP 10-Year Fiscal Constraint: \$254,490,702 Available: -\$299,133
B45-07	N/A	Avenue H Sidewalk/Road Improvements	Saunders St to S Pearl St than north to W Ave D	Construct 5' sidewalk on north side of Ave H, reconstruct roadway and widen to 2 lanes with curb and gutter	9	10	\$1,232,000	TBD		
B45-04	N/A	Beal Street Sidewalk	E 24th Ave to Downing St	Construct 5' sidewalk on east side from E. 24th Ave to Downing St, construct 5' sidewalk on both sides	10	11	\$644,000	TBD		
T45-02	N/A	Downtown Sidewalks - 1st and 3rd Street	Mayborn Civic Center to Ave A	Construct and repair sidewalks with ADA-compliance ramps, crosswalks and landscaping	11	12	\$3,046,400	2025		
B45-01	N/A	Belton's Georgetown Rails to Trails SUP	E Ave B to Leon River Bridge	Construct 10 ft. wide shared use path to connect KTMPO projects B40-05 and T40- 13	12	13	\$2,352,000	TBD		
N40-11	N/A	Nolan Creek Trail	Bridge on Old Nolanville Rd to Levy Crossing	Construct 10 ft multi-use trail boarding Nolan Creek	13	14	\$1,691,152	2025		
B45-06	N/A	Central Avenue Sidewalk	Main St (SH 317) to Pearl St	Replace sidewalk along W. Central Ave with 5' wide ADA compliant sidewalk on north side of Central Ave	14	15	\$476,000	TBD		
T45-03	N/A	Downtown Sidewalks - East Central	Martin Luther King Jr Dr to N 22nd St	Construct 6 ft wide sidewalks, repair existing sidewalks with crosswalks and landscaping	15	16	\$672,000	2025		
T25-05	N/A	FM 2271 Trail	FM 2305 to Miller Springs Nature Area	Construct 8 ft wide trail	16	17	\$1,064,000	2025		Category 9 Funding:
T45-09	N/A	Apache Drive Sidewalk	West Adams Ave to Gila Trail	Construct 6 ft. wide sidewalks and crosswalks	17	18	\$436,837	2025		Years 11-25 Long Range Allocations: \$24,603,088 MTP Long Range Fiscal Constraint: \$41,600,000
S45-04	N/A	Thomas Arnold Road Sidewalks	Salado School Rd to IH-14	Construct ADA accessible concrete sidewalks.	18	19	\$259,728	2025		Available: \$16,996,912
S45-06	N/A	Salado School Road Sidewalks	Thoomas Arnold Rd to W Village Rd	Construct ADA accessible concrete sidewalks.	20	20	\$299,376	2025		
N40-09	N/A	Pleasant Hill Bike Lanes	600 ft N of Wayne Dr to IH-14	Construct Class 2, buffered on-street bike lane	21	21	\$856,800	2025		
S45-05	N/A	West Village Road Sidewalks	Thomas Arnold Rd to Williams Rd	Construct ADA accessible concrete sidewalks.	22	22	\$521,360	2025		
N40-13	N/A	Wildwood Trail	Lonesome Oak Dr to Ave I	Construct an 8 ft. wide multi use trail	23	23	\$952,000	2025		
S45-02	N/A	Salado Creek Crossing Project	Pace Park to Royal Street	Construct a stone path across the Salado Creek that would connect the north and south sides	24	24	\$318,102	2025		
N40-12	N/A	Jack Rabbit Road Bike Thoroughfare	US 190 to FM 439 and through Park to School	Add Class 2 Bike Lanes on system	N/A	N/A	N/A	N/A		
S40-04b	<i>'</i>	Main St Sidewalks Phase 2	College Hill Dr to Salado Plaza Dr	Main St improvements to include pavement widening, bike paths, drainage improvements.	N/A	N/A	\$2,223,044	N/A	H, ARZ, ES	Unscored/Unfunded List
K40-21b	N/A	Heritage Oaks Hike & Bike Trail Segment 5	Chaparral Rd @ Rosewood Dr to USACE Property	Construct shared use path for bicyclists and pedestrians	N/A	N/A	\$1,300,000	N/A	EJ, ARZ	

				TRANSIT PR	OJECTS						
MPO ID	CSJ Number	Project Name	Project Limits	Project Description	Project Ranking ¹	Prioritized	Estimated Cost ²		Estimated Let Date ³	Environmental Considerations ⁴	Funding ^{5,6}
N/A	N/A	N/A	N/A	N/A	N/A	N/A	N/A		N/A	N/A	
	·		GROUPED PRC	JECTS							
			Short Range Funded (201								
rmpo id	F	Project Name	Description		Funding	1					
G01-PE	Preventative Projects		Various Locations			1					
G03-MT	Maintenance Projects		Various Locations	Grouped CSJ Placeholder	Short Range Funding:						
G04-BR	Bridge Projects		Various Locations	Grouped C33 Flaceholder	\$165,803,999						
G06-SA	Safety Projects		Various Locations								
			Long Range Funded (202	9-2045)							
MPO ID		Project Name	Description		Funding						
	Preventative Projects		Various Locations		Long Range						
G03-MT	Maintenance Projects		Various Locations	Grouped CSJ Placeholder	Funding:						
	Bridge Projects Safety Projects		Various Locations Various Locations		\$295,989,993						
						-					
					⁵ Fiscal Constra	nts are determin	ed by inputs into th	e TRENDS model as	approved on Mar	ch . Short range fundin	g is estimated funding for FY2019-2028 and Lor
otes:						nated funding for					
	project ranking and prior	itized list is based on the scoring criteri	a at the time those projects were selected for			Constraint Note					
ding.								m the latest TxDOT			
			ect covered by federal and state sources. Categories and by these sources. See latest KTMPO TIP for full	2	Long Range fur	ding amounts (1	0-15 years) are dete	rmined by outputs f	from the TRENDS r	nodel (see note ⁵)	
9SRTS are 10			ect covered by federal and state sources. Categories erd by these sources. See latest KTMPO TIP for full	2		the list are fund		rmined by outputs f	from the TRENDS r	nodel (see note ⁵)	
9SRTS are 10 oject financia	0% covered by these sou al information.	rces, Categories 7 & 9TAP are 80% cove		2	How projects in White - Project	the list are fund in the TIP are lis	ed: ited first, their total	estimated cost is de	educted from the t	otal UTP fiscal constrai	
9SRTS are 10 oject financia stimated Let	0% covered by these sou Il information. Date for TIP projects bas	rces, Categories 7 & 9TAP are 80% cove	erd by these sources. See latest KTMPO TIP for full KDOT and the project sponsor. For Long Range	2	How projects in White - Project Green - The re	the list are fund in the TIP are lis naining UTP fund	ed: ited first, their total ing is then allocated	estimated cost is de I to the next highest	educted from the t t ranked projects f	otal UTP fiscal constrai rom both the Roadway	
9SRTS are 10 oject financia stimated Let ojects, the da nvironmenta	0% covered by these sou al information. Date for TIP projects bas ate listed was provided b I considerations is based	rces, Categories 7 & 9TAP are 80% cove ed on latest information provided by T> y the sponsor when they submitted the on the environmental conditions when	erd by these sources. See latest KTMPO TIP for full KDOT and the project sponsor. For Long Range	2	How projects in White - Project Green - The re Green colored	the list are fund s in the TIP are lis naining UTP fund projects are proje	ed: ted first, their total ing is then allocated ected to receive fun	estimated cost is de d to the next highest ding within the first	educted from the t t ranked projects fr 10 years of the pla	otal UTP fiscal constrai rom both the Roadway anning period.	and Livability tracks until the funding cap is rea
SRTS are 10 ject financia timated Let jects, the da vironmenta	0% covered by these sou al information. Date for TIP projects bas ate listed was provided b I considerations is based	rces, Categories 7 & 9TAP are 80% cove ed on latest information provided by Tx y the sponsor when they submitted the	erd by these sources. See latest KTMPO TIP for full RDOT and the project sponsor. For Long Range project.	2	How projects i White - Project Green - The re Green colored Blue - Projects funding cap is i	the list are fund s in the TIP are lis naining UTP fund projects are proje collowing the Sho eached. Blue pro	ed: ited first, their total ing is then allocated ected to receive fun rt Range funding se jects are projected	estimated cost is de d to the next highest ding within the first ction are allocated to receive funding d	educted from the t t ranked projects fi 10 years of the pla funds from the est luring the last 15 y	otal UTP fiscal constrai rom both the Roadway inning period. imated Long Range MT ears of the planning pe	and Livability tracks until the funding cap is rea P funding from highest ranking on down until th riod.
SRTS are 10 ject financia timated Let jects, the da vironmenta	0% covered by these sou al information. Date for TIP projects bas ate listed was provided b I considerations is based	rces, Categories 7 & 9TAP are 80% cover ed on latest information provided by Ty y the sponsor when they submitted the on the environmental conditions when ey below for identification purposes.	erd by these sources. See latest KTMPO TIP for full RDOT and the project sponsor. For Long Range project.	2	How projects i White - Project Green - The re Green - Colored Blue - Projects funding cap is Orange - Wher	the list are fund s in the TIP are lis naining UTP fund projects are proje following the Sho eached. Blue pro all estimated fur	ed: ted first, their total ing is then allocated ected to receive fun rt Range funding se jects are projected iding sources have l	estimated cost is de d to the next highest ding within the first ction are allocated to receive funding d	educted from the t t ranked projects fi 10 years of the pla funds from the est luring the last 15 yo ny remaining proje	otal UTP fiscal constrai rom both the Roadway Inning period. imated Long Range MT ears of the planning pe	and Livability tracks until the funding cap is rea P funding from highest ranking on down until th riod.
ISRTS are 10 ject financia timated Let jects, the da vironmenta ject was sul	0% covered by these sou al information. Date for TIP projects bas ate listed was provided b I considerations is based mitted to KTMPO. Use k	rces, Categories 7 & 9TAP are 80% cover ed on latest information provided by Ty y the sponsor when they submitted the on the environmental conditions when ey below for identification purposes.	erd by these sources. See latest KTMPO TIP for full RDOT and the project sponsor. For Long Range project.	2	How projects in White - Project Green - The re Green colored Blue - Projects funding cap is Orange - Wher Orange project	the list are fund s in the TIP are lis naining UTP fund projects are proje following the Sho eached. Blue pro all estimated fun s are NOT project	ed: ted first, their total ing is then allocate cted to receive fun rt Range funding se jects are projected iding sources have l ced to receive fundi	estimated cost is de d to the next highest ding within the first ction are allocated i to receive funding d seen exhauseted, ar ng during the planni	educted from the t t ranked projects fi 10 years of the pla funds from the est luring the last 15 y ny remaining proje ing period	otal UTP fiscal constrai rom both the Roadway Inning period. imated Long Range MT ears of the planning pe	and Livability tracks until the funding cap is rea P funding from highest ranking on down until th riod. to low in the Regionally Significant Unfunded li
SRTS are 10 ject financia timated Let jects, the da vironmenta ject was sul	0% covered by these sou al information. Date for TIP projects bas ate listed was provided b I considerations is based mitted to KTMPO. Use k	rces, Categories 7 & 9TAP are 80% cove ed on latest information provided by To the sponsor when they submitted the on the environmental conditions when ey below for identification purposes. Considerations	erd by these sources. See latest KTMPO TIP for full RDOT and the project sponsor. For Long Range project.	2	How projects in White - Project Green - The re Green colored Blue - Projects funding cap is Orange - Wher Orange project	the list are fund s in the TIP are lis naining UTP fund projects are proje following the Sho eached. Blue pro all estimated fun s are NOT project	ed: ted first, their total ing is then allocate cted to receive fun rt Range funding se jects are projected iding sources have l ced to receive fundi	estimated cost is de d to the next highest ding within the first ction are allocated i to receive funding d seen exhauseted, ar ng during the planni	educted from the t t ranked projects fi 10 years of the pla funds from the est luring the last 15 y ny remaining proje ing period	otal UTP fiscal constrai rom both the Roadway anning period. imated Long Range MT ears of the planning pe cts are listed from high	and Livability tracks until the funding cap is rea P funding from highest ranking on down until t riod. to low in the Regionally Significant Unfunded I
SRTS are 10 iject financia timated Let ijects, the da vironmenta iject was sul Symbol EJ	0% covered by these sou linformation. Date for TIP projects bas tellisted was provided b considerations is based omitted to KTMPO. Use k Environmental Environmental Justice C	rces, Categories 7 & 9TAP are 80% cove ed on latest information provided by To the sponsor when they submitted the on the environmental conditions when ey below for identification purposes. Considerations	erd by these sources. See latest KTMPO TIP for full RDOT and the project sponsor. For Long Range project.	2	How projects if White - Project Green - The re Green colored Blue - Project funding cap is Orange - Wher Orange project Yellow - Projec	the list are fund in the TIP are lis naining UTP fund projects are projo iollowing the Sho ached. Blue pro all estimated fur a are NOT project s that are unscor	ed: ted first, their total ing is then allocate cted to receive fun rt Range funding se jects are projected ding sources have l dt o receive fundi ed are listed at the	estimated cost is de d to the next highest ding within the first ction are allocated i to receive funding d seen exhauseted, ar ng during the planni	educted from the t t ranked projects fi 10 years of the pla funds from the est luring the last 15 y ny remaining proje ing period	otal UTP fiscal constrai rom both the Roadway anning period. imated Long Range MT ears of the planning pe cts are listed from high	and Livability tracks until the funding cap is rea P funding from highest ranking on down until t riod. to low in the Regionally Significant Unfunded I
OSRTS are 10 oject financia timated Let ojects, the d ovironmenta oject was sul Symbol	0% covered by these sou linformation. Date for TIP projects bas tel listed was provided b I considerations is based mitted to KTMPO. Use k Environmental	rces, Categories 7 & 9TAP are 80% cove ed on latest information provided by To the sponsor when they submitted the on the environmental conditions when ey below for identification purposes. Considerations	erd by these sources. See latest KTMPO TIP for full RDOT and the project sponsor. For Long Range project.	2	How projects in White - Project Green - The re Green colored Blue - Project funding cap is Orange - Wher Orange project Yellow - Projec	the list are fund s in the TIP are lis anining UTP fund projects are proje ollowing the Shk eached. Blue pro all estimated fur s are NOT project s that are unscor	ed: ted first, their total ing is then allocates cted to receive fun r Range funding se jects are projected diding sources have I ed to receive fundi ed are listed at the acks:	estimated cost is de t to the next highest ding within the first citon are allocated i to receive funding d been exhauseted, ar ng during the planni bottom of each sect	educted from the t t ranked projects fi 10 years of the pja funds from the est furing the last 15 y ny remaining proje ing period tion and have no e	otal UTP fiscal constrai rom both the Roadway anning period. imated Long Range MT ears of the planning pe cts are listed from high	and Livability tracks until the funding cap is rea P funding from highest ranking on down until th riad. to low in the Regionally Significant Unfunded li receiving funding.
OSRTS are 10 oject financia timated Let ojects, the da ovironmenta oject was sul Symbol EJ	0% covered by these sou II information. Date for TIP projects bas tel listed was provided b considerations is based mitted to KTMPO. Use k Environmental Environmental Justice C Landfill	rces, Categories 7 & 9TAP are 80% cove ed on latest information provided by To the sponsor when they submitted the on the environmental conditions when ey below for identification purposes. Considerations	erd by these sources. See latest KTMPO TIP for full RDOT and the project sponsor. For Long Range project.	2	How projects in White - Project Green - The re Green colored Blue - Projects funding cap is Orange - Vinder Orange project Yellow - Projec	the list are fund is in the TIP are lis haining UTP fund projects are projo following the Sho all estimated fur s are NOT project s that are unscor	ed: ted first, their total ing is then allocates ted to receive fun rt Range funding so jets are projected inding sources have l red to receive fundi ed are listed at the acks: e allocated funding	estimated cost is de to the next highest ding within the first ction are allocated 1 to receive funding d een exhauseted, ar ng during the planni bottom of each sect from the latest Cate	educted from the t t ranked projects f J 10 years of the pla funds from the est furing the last 15 y ny remaining proje ing period tion and have no e egory 7 and Catego	otal UTP fiscal constrai rom both the Roadway imated Long Range MT ears of the planning pe cts are listed from high stimated timetable for	and Livability tracks until the funding cap is rea P funding from highest ranking on down until th riod. to low in the Regionally Significant Unfunded I receiving funding.
DSRTS are 10 oject financia timated Let ojects, the d vivironmenta oject was sul Symbol EJ L	0% covered by these sou II information. Date for TIP projects bas tel listed was provided b considerations is based mitted to KTMPO. Use k Environmental Environmental Justice C Landfill	rces, Categories 7 & 9TAP are 80% cove ed on latest information provided by Tx / the sponsor when they submitted the on the environmental conditions when ey below for identification purposes. Considerations	erd by these sources. See latest KTMPO TIP for full RDOT and the project sponsor. For Long Range project.	2	How projects in White - Project Green - The re Green colored Blue - Projects funding cap is: Orange - Wher Orange project Yellow - Projec Note on Roadw Projects in the Porjects in the	the list are fund in the TIP are lis naining UTP fund projects are project ollowing the Shc eached. Blue pro all estimated fur all estimated fur all estimated fur are NOT project s that are unscor	ed: ted first, their total ing is then allocates ted to receive fun rt Range funding so jects are projected ing sources have l red to receive fundi ed are listed at the acks: e allocated funding re allocated funding	estimated cost is de to the next highest ding within the first ction are allocated 1 to receive funding d een exhauseted, ar ng during the planni bottom of each sect from the latest Cate	educted from the t t ranked projects f J 10 years of the pla funds from the est furing the last 15 y ny remaining proje ing period tion and have no e egory 7 and Catego	otal UTP fiscal constrai rom both the Roadway imated Long Range MT ears of the planning pe- cits are listed from high stimated timetable for ory 9 funding estimates ory 7 funding estimates Current MTP Estimate	and Livability tracks until the funding cap is rea P funding from highest ranking on down until th rod. to low in the Regionally Significant Unfunded II receiving funding.
OSRTS are 10 oject financia titimated Let ojects, the d nvironmenta oject was sul Symbol EJ L H	0% covered by these sou il information. Date for TIP projects bas tet listed was provided b considerations is based mitted to KTMPO. Use k Environmental Environmental Justice C Landfill Cemeteries, Archaeolog	rces, Categories 7 & 9TAP are 80% cove ed on latest information provided by Tx / the sponsor when they submitted the on the environmental conditions when ey below for identification purposes. Considerations	erd by these sources. See latest KTMPO TIP for full RDOT and the project sponsor. For Long Range project.	2	How projects in White - Project Green - The re Green colored Blue - Project Urange - Wher Orange roject Yellow - Projec Yellow - Projects in the Porjects in the Current UTP Es Category 7 - 52 Category 7 - 52	the list are fund in the TIP are list naining UTP fund rojects are projo lolowing the She ached. Blue pro- all estimated fur a are NOT project s that are unscor- ay vs Livability Track ar Noadway Track a imates by Catego 19,232,733 1,317,869	ed: ted first, their total ing is then allocates ted to receive fun rt Range funding so jects are projected ing sources have l red to receive fundi ed are listed at the acks: e allocated funding re allocated funding	estimated cost is de to the next highest ding within the first ction are allocated 1 to receive funding d een exhauseted, ar ng during the planni bottom of each sect from the latest Cate	educted from the t t ranked projects f J 10 years of the pla funds from the est furing the last 15 y ny remaining proje ing period tion and have no e egory 7 and Catego	otal UTP fiscal constrai rom both the Roadway imated Long Range NT aers of the planning pe- cts are listed from high stimated timetable for by 9 funding estimates ory 7 funding estimates Current MTP Estimate Category 2 - 5216,900	and Livability tracks until the funding cap is rear P funding from highest ranking on down until th rod. to low in the Regionally Significant Unfunded li: receiving funding.
SRTS are 10 ject financia imated Let jects, the d vironmenta ject was sul Symbol EJ L H ARZ	O% covered by these sou al information. Date for TIP projects bas tee listed was provided b considerations is based mitted to KTMPO. Use k Environmental Environmental Justice C Landfill Cemeteries, Archaeolog Aquifer Recharge Zone	rces, Categories 7 & 9TAP are 80% cove ed on latest information provided by Tx / the sponsor when they submitted the on the environmental conditions when ey below for identification purposes. Considerations	erd by these sources. See latest KTMPO TIP for full RDOT and the project sponsor. For Long Range project.	2	How projects in White - Project Green - The re Green colored Blue - Project Orange - Wher Orange roject Yellow - Projec Yellow - Project Note on Roadw Projects in the Porjects in the Current UTP Es Category 2 - S1 Category 2 - S2 Category 9 - S3	the list are fund in the IP are lis naining UTP functory orgets are projects are projects and projects are projects all estimated fur all estimated fur are NOT project s that are unscor- ally subvisitive that are unscor- ally subvisitive that are unscor- ally subvisitive that are NOT project and subvisitive that are a vs. Livability Track and a vs. Livability Track and	ed: ted first, their total ing is then allocates ted to receive fun rt Range funding se jects are projected iding sources have I ed to receive fundi ed are listed at the acks: e allocated funding rry (2021-2030):	estimated cost is de to the next highest (ding within the first ction are allocated) to receive funding d been exhauseted, ar ng during the planni bottom of each sect from the latest Catt from the latest Cat	educted from the t t ranked projects f 10 years of the pla funds from the est funds from the est tring the last 15 y ny remaining proje ing period tion and have no e egory 7 and Catego egory 2 and Catego	otal UTP fiscal constrai rom both the Roadway imated Long Range NT aers of the planning pe- cts are listed from high stimated timetable for ory 9 funding estimates ory 7 funding estimates Current MTP Estimate Category 2 - \$115,800 Category 9 - \$41,600,0	and Livability tracks until the funding cap is rea P funding from highest ranking on down until t rod. to low in the Regionally Significant Unfunded I receiving funding.
DSRTS are 1C oject financi. itimated Let ojects, the d vivironmenta oject was sul Symbol EJ L H ARZ ES P tote - for full	O% covered by these sou al information. Date for TIP projects bas tet listed was provided b I considerations is based mitted to KTMPO. Use k Environmental Justice C Landfill Cemeteries, Archaeolog Aquifer Recharge Zone Endangered Species Park information and detials i	rces, Categories 7 & 9TAP are 80% cove ed on latest information provided by T3 the sponsor when they submitted the on the environmental conditions when yeleow for identification purposes. Considerations community of Concern ical Sites, Historical Markers egarding the project selection process,	erd by these sources. See latest KTMPO TIP for full (DOT and the project sponsor. For Long Range project. that project was selected for funding and/or when	ct funding, and any other topic please visit the KTMPO website (www.k	How projects in White - Project Green - The re Green colored Blue - Projects funding cap is 1 Orange - Wher Orange project Yellow - Project Note on Roadd Projects in the Porjects in the Current UTP ES Category 2 - \$1 Category 2 - \$2 Category 9 - \$3 *Note - fundin	the list are fund in the IP are lis naining UTP functory orgets are projects are projects and projects are projects all estimated fur all estimated fur are NOT project s that are unscor- ally subvisitive that are unscor- ally subvisitive that are unscor- ally subvisitive that are NOT project and subvisitive that are a vs. Livability Track and a vs. Livability Track and	ed: ted first, their total ing is then allocates ted to receive fun rt Range funding se jects are projected iding sources have I ed to receive fundi ed are listed at the acks: e allocated funding rry (2021-2030):	estimated cost is de to the next highest (ding within the first ction are allocated) to receive funding d been exhauseted, ar ng during the planni bottom of each sect from the latest Catt from the latest Cat	educted from the t t ranked projects f 10 years of the pla funds from the est funds from the est tring the last 15 y ny remaining proje ing period tion and have no e egory 7 and Catego egory 2 and Catego	otal UTP fiscal constrai rom both the Roadway imated Long Range NT aers of the planning pe- cts are listed from high stimated timetable for ory 9 funding estimates ory 7 funding estimates Current MTP Estimate Category 2 - \$115,800 Category 9 - \$41,600,0	and Livability tracks until the funding cap is rea P funding from highest ranking on down until th rod. to low in the Regionally Significant Unfunded I receiving funding.
DSRTS are 1(D) Diget financia timated Let et digets, the d nvironmenta oject was sul Symbol EJ L H ARZ ES P Note - for full e meeting m	O% covered by these sou al information. Date for TIP projects bas tel listed was provided b I considerations is based mitted to KTMPO. Use k Environmental Landfill Cemeteries, Archaeolog Aquifer Recharge Zone Endangered Species Park information and detials nutes and/or meeting re ent Dates	crees, Categories 7 & 9TAP are 80% cove ed on latest information provided by To the sponsor when they submitted the on the environmental conditions when ey below for identification purposes. Considerations community of Concern cal Sites, Historical Markers cal Sites, Historical Markers egarding the project selection provided	erd by these sources. See latest KTMPO TIP for full dDOT and the project sponsor. For Long Range project. that project was selected for funding and/or when project ranking discussions, determination of project here is for informational purposes only and is subj	ct funding, and any other topic please visit the KTMPO website (www.ki ct to frequent change.	How projects in White - Project Green - The re Green colored Blue - Project funding cap is Orange - Wher Orange project Yellow - Project Yellow - Project Note on Roadw Projects in the Porjects in the Current UTP Es Category 2 - S Category 2 - S Category 9 - S Note - fundin	the list are fund in the IP are lis naining UTP func rojects are projects are projects are project all estimated fur are NOT project s that are unscor- ay vs Livability Track ar oadway Track at oadway Track at ja72,869 940,100 (for projects in th	ed: ted first, their total ing is then allocates ted to receive fun rt Range funding se jects are projected iding sources have I ed to receive fundi ed are listed at the acks: e allocated funding rry (2021-2030):	estimated cost is de to the next highest (ding within the first ction are allocated) to receive funding d been exhauseted, ar ng during the planni bottom of each sect from the latest Catt from the latest Cat	educted from the t t ranked projects f 10 years of the pla funds from the est funds from the est tring the last 15 y ny remaining proje ing period tion and have no e egory 7 and Catego egory 2 and Catego	otal UTP fiscal constrai rom both the Roadway imated Long Range NT aers of the planning pe- cts are listed from high stimated timetable for ory 9 funding estimates ory 7 funding estimates Current MTP Estimate Category 2 - \$115,800 Category 9 - \$41,600,0	and Livability tracks until the funding cap is rea P funding from highest ranking on down until th rod. to low in the Regionally Significant Unfunded I receiving funding.
SSRTS are 1C oject financia stimated Lete ojects, the d nvironmenta oject was sui Symbol EJ L H ARZ ES P Iote - for full e meeting m TP Amendm July	O% covered by these sou al information. Date for TIP projects bas the listed was provided b considerations is based mitted to KTMPO. Use k Environmental Environmental Justice C Landfill Cemeteries, Archaeolog Aquifer Recharge Zone Endangered Species Park information and detials nutes and/or meeting re ent Dates	rces, Categories 7 & 9TAP are 80% cove ed on latest information provided by T5 the sponsor when they submitted the on the environmental conditions when ey below for identification purposes. Considerations community of Concern ical Sites, Historical Markers egarding the project selection process, cording files. The information provided 115, 2020	erd by these sources. See latest KTMPO TIP for full dDOT and the project sponsor. For Long Range project. that project was selected for funding and/or when project ranking discussions, determination of proje here is for informational purposes only and is subj July 21, 2021	ct funding, and any other topic please visit the KTMPO website (www.kt ct to frequent change. July 20, 2022*	How projects in White - Project Green - The re Green colored Blue - Projects funding cap is 1 Orange - Wher Orange project Yellow - Project Note on Roadd Projects in the Porjects in the Current UTP ES Category 2 - \$1 Category 2 - \$2 Category 9 - \$3 *Note - fundin	the list are fund in the IP are lis naining UTP func rojects are projects are projects are project all estimated fur are NOT project s that are unscor- ay vs Livability Track ar oadway Track at oadway Track at ja72,869 940,100 (for projects in th	ed: ted first, their total ing is then allocates ted to receive fun rt Range funding se jects are projected iding sources have I ed to receive fundi ed are listed at the acks: e allocated funding rry (2021-2030):	estimated cost is de to the next highest (ding within the first ction are allocated) to receive funding d been exhauseted, ar ng during the planni bottom of each sect from the latest Catt from the latest Cat	educted from the t t ranked projects f 10 years of the pla funds from the est funds from the est tring the last 15 y ny remaining proje ing period tion and have no e egory 7 and Catego egory 2 and Catego	otal UTP fiscal constrai rom both the Roadway imated Long Range NT aers of the planning pe- cts are listed from high stimated timetable for ory 9 funding estimates ory 7 funding estimates Current MTP Estimate Category 2 - \$115,800 Category 9 - \$41,600,0	and Livability tracks until the funding cap is rea P funding from highest ranking on down until th rod. to low in the Regionally Significant Unfunded I receiving funding.
SSRTS are 10 oject financia timated Let e ojects, the d invironmenta oject was sul Symbol EJ L H ARZ ES P ote - for full e meeting m TP Amendm July : Septeml	O% covered by these sou all information. Date for TIP projects bas tet listed was provided b I considerations is based mitted to KTMPO. Use k Environmental Justice C Landfill Cemeteries, Archaeolog Aquifer Recharge Zone Endangered Species Park information and detials nutes and/or meeting re ent Dates 17, 2019* Apri er 18, 2019* Sept	rces, Categories 7 & 9TAP are 80% cove ed on latest information provided by T3 the sponsor when they submitted the on the environmental conditions when y below for identification purposes. Considerations community of Concern ical Sites, Historical Markers egarding the project selection process, cording files. The information provided 115, 2020 ember 16, 2020	erd by these sources. See latest KTMPO TIP for full dDT and the project sponsor. For Long Range project. that project was selected for funding and/or when project ranking discussions, determination of project here is for informational purposes only and is subj July 21, 2021 September 22, 2021	ct funding, and any other topic please visit the KTMPO website (www.kt ct to frequent change. July 20, 2022* December 14, 2022	How projects in White - Project Green - The re Green colored Blue - Project funding cap is Orange - Wher Orange project Yellow - Project Yellow - Project Note on Roadw Projects in the Porjects in the Current UTP Es Category 2 - S Category 2 - S Category 9 - S Note - fundin	the list are fund in the IP are lis naining UTP func rojects are projects are projects are project all estimated fur are NOT project s that are unscor- ay vs Livability Track ar oadway Track at oadway Track at ja72,869 940,100 (for projects in th	ed: ted first, their total ing is then allocates ted to receive fun rt Range funding se jects are projected iding sources have I ed to receive fundi ed are listed at the acks: e allocated funding rry (2021-2030):	estimated cost is de to the next highest (ding within the first ction are allocated) to receive funding d been exhauseted, ar ng during the planni bottom of each sect from the latest Catt from the latest Cat	educted from the t t ranked projects f 10 years of the pla funds from the est funds from the est tring the last 15 y ny remaining proje ing period tion and have no e egory 7 and Catego egory 2 and Catego	otal UTP fiscal constrai rom both the Roadway imated Long Range NT aers of the planning pe- cts are listed from high stimated timetable for ory 9 funding estimates ory 7 funding estimates Current MTP Estimate Category 2 - \$115,800 Category 9 - \$41,600,0	and Livability tracks until the funding cap is rea P funding from highest ranking on down until th rod. to low in the Regionally Significant Unfunded I receiving funding.
9SRTS are 1(oject financia stimated Let et ojects, the d nvironmenta oject was sul Symbol EJ L H ARZ ES P Note - for full e meeting m TP Amendm July : Septemt Octob	O% covered by these sou al information. Date for TIP projects bas tel listed was provided b l considerations is based bl considerations is based Environmental Environmental Justice C Landfill Cemeteries, Archaeolog Aquifer Recharge Zone Endangered Species Park information and detials nutes and/or meeting re ent Dates r, 2019* Apr er 18, 2019* Sept er 23, 2019 Jan	rces, Categories 7 & 9TAP are 80% cove ed on latest information provided by T5 the sponsor when they submitted the on the environmental conditions when ey below for identification purposes. Considerations community of Concern ical Sites, Historical Markers egarding the project selection process, cording files. The information provided 115, 2020	erd by these sources. See latest KTMPO TIP for full dDOT and the project sponsor. For Long Range project. that project was selected for funding and/or when project ranking discussions, determination of proje here is for informational purposes only and is subj July 21, 2021	ct funding, and any other topic please visit the KTMPO website (www.kt ct to frequent change. July 20, 2022*	How projects in White - Project Green - The re Green colored Blue - Project funding cap is Orange - Wher Orange project Yellow - Project Yellow - Project Note on Roadw Projects in the Porjects in the Current UTP Es Category 2 - S Category 2 - S Category 9 - S Note - fundin	the list are fund in the IP are lis naining UTP func rojects are projects are projects are project all estimated fur are NOT project s that are unscor- ay vs Livability Track ar oadway Track at oadway Track at ja72,869 940,100 (for projects in th	ed: ted first, their total ing is then allocates ted to receive fun rt Range funding se jects are projected iding sources have I ed to receive fundi ed are listed at the acks: e allocated funding rry (2021-2030):	estimated cost is de to the next highest (ding within the first ction are allocated) to receive funding d been exhauseted, ar ng during the planni bottom of each sect from the latest Catt from the latest Cat	educted from the t t ranked projects f 10 years of the pla funds from the est funds from the est tring the last 15 y ny remaining proje ing period tion and have no e egory 7 and Catego egory 2 and Catego	otal UTP fiscal constrai rom both the Roadway imated Long Range NT aers of the planning pe- cts are listed from high stimated timetable for ory 9 funding estimates ory 7 funding estimates Current MTP Estimate Category 2 - \$115,800 Category 9 - \$41,600,0	and Livability tracks until the funding cap is rea P funding from highest ranking on down until t rod. to low in the Regionally Significant Unfunded I receiving funding.

* Administrative Amendments



2045 Metropolitan Transportation Plan Project Listing

				MTP LET PROJECTS THAT ARE ST	ILL ACTIVE							
KTMPO ID	CSJ Number	Project Name	Project Limits	Project Description	Project Ranking ¹	Prioritized List ¹	Estimated Cost	Estimated Let Date	CMP Network ²	Environmental Considerations ³	Funding Amounts	
H15-02b	2304-02-036 2304- 02-040	FM 2410	Roy Reynolds Dr to Commercial Dr	Widen from 2 to 4 lane roadway with sidewalks, median and turn lanes incorporating context sensitive design	N/A	N/A	\$8,800,000	2016	Yes	N/A	FY15-FY17 MPO Proposition 1: \$17,800,000	
W40-02	0231-03-143	US 190	1.0 mi W of FM 2410 to FM 3423 (Indian Trail)	Widen main lanes from 4 to 6 lane divided freeway and ramp alignments	1	N/A	\$9,000,000	2018	Yes	N/A	1115-1117 WPO Proposition 1. 517,800,000	
W40-06	0231-03-145 0231-04-061	US 190	Knights Way to FM 2410 in W Belton	Widen main lanes from 4 to 6 lane divided freeway and ramp alignments	1	1	\$39,000,000	2019	Yes	н	FY18-20 Category 2: \$74,000,000	
W40-05	0231-04-060	US 190	FM 2410 in W Belton to IH-35	Widen main lanes from 4 to 6 lanes and resurface	3	3	\$35,000,000	2020	Yes	EJ		
W40-03	0231-03-146	US 190 Turnaround	At Clear Creek Rd	Roadway reconfiguration to improve turning movements (Turnaround)	42	6	\$4,000,000	2018	No	EJ	FY18-20 Category 2 Funds (\$2,100,000) and Category 7 Funds (\$1,900,000): \$4,000,000	
W35-12	0185-01-030	US 190 (Rogers Relief Route)	2.0 mi S of FM 436 in Heidenheimer to Milam County Line	Widen from 2 to 4 lane divided rural highway	36	38	\$62,800,000	2020	Yes	н	FY19 Category 4 Funds: \$62,800,000	
H40-02	0909-36-153	Traffic Circle at Commercial Dr	Intersection of Commercial Dr and Heights Dr	Construct traffic circle at intersection of Commercial Dr and Heights Dr	6	5	\$489,249	2018	No	EJ		
K30-02	0909-36-156	Rosewood Dr Extension	Riverstone Dr to Chaparral Dr	Construction of a 4 lane roadway with center median and an off-system bridge	4	6	\$7,965,049	2018	No	EJ, ARZ		
N40-01	2057-01-009	Main St Connectivity	Ave I to US 190 Frontage Rd	Construct ADA bicycle and pedestrian pathways along Main St and under US 190	3	3	\$596,386	2018	No	N/A	FY15-17 Category 7 Funds: \$15,530,684	
T35-24	0909-36-155	Prairie View Road Enhancements	W of SH 317 to N Pea Ridge Rd	Construction of a 4 lane roadway, aligning FM 2483 to Prairie View Rd with a signalized intersection	5	4	\$6,480,000	2018	Yes	N/A		
K40-27 ¹	0836-02-073	SH 195	0.1 mi N of FM 3470 to 0.1 mi S of FM 3470	Turnaround underpass for northbound and southbound traffic on SH 195 frontage roads and FM 3470 (Stan Schlueter)	41	7	\$800,000	2019	Yes	EJ		
H35-01	0231-03-147	US 190 at FM 2410	East Central Tx Expy W to East Central Tx Expy E	Construction of a west to east turnaround at FM 2410	6	8	\$5,000,000	2020	Yes	N/A		
T40-12	1835-02-058	31st St Sidewalks (FM 1741)	Marlandwood Rd to Canyon Creek Rd	Installation of 6 ft sidewalks on both sides of FM 1741	1	1	\$500,000	2019	Yes	N/A		
C40-05	3128-01-013 3131-01-007	FM 116 & 3046 Sidewalks	Business 190 to Dennis St	Construct ADA compliant sidewalks and bike lanes	5	4	\$975,000	2020	Yes	Н, Р	FY18-20 Category 7 Funds: \$10,206,956	
C40-04c	0909-39-133	The Narrows (Charles Tillman Way)		Construct shared use path for bicycle and pedestrian use	11	6	\$170,000	2020	No	EJ, H		
S40-04a	2136-01-020	Main St Sidewalks Phase 1	Salado Plaza Dr to College Hill Dr (North End)	Main St. improvements to include lighting, sidewalks, and striping for bicycles	3	7	\$1,616,956	2019	No	H, ARZ, ES		
A45-01	0909-36-170	HCTD Fleet Replacement Project	Hill Country Transit, Killeen UZA- Two, Temple UZA-One	Purchase Buses to Provide Transportation	N/A	N/A	\$1,145,000	2019	N/A	N/A		

C40-04a	0909-39-131	The Narrows (Constitution Drive)	Constitution Dr from Bowen Ave to 0.2 mi S Martin Luther King Jr. Blvd	Construction of sidewalks for bicycle and pedestrian use	8	9	\$850,000	2020	No	EJ,H	FY 18-20 Category 7 (\$360,000) and Category 9 (\$490,000): \$850,000
К40-23	0909-36-160	Heritage Oaks Hike and Bike Trail, Segment 3A	Rosewood Dr from Nickelback Dr to Pyrite Dr	Construction of a hike and bike trail with lighting	1	1	\$800,000	2018	No	EJ, ARZ	FY15-17 Category 9 Funds: \$800,000
C40-04b	0909-39-132	The Narrows (RG III at Old Copperas Cove Rd)	RG III Blvd from Constitution Dr to Old Copperas Cove Rd at Constitution Dr	Construct sidewalks for bicycle and pedestrian use	9	10	\$680,000	2020	No	EJ, H	FY18-20 Category 9 Funds: \$680,000
B40-04	0909-36-157	Chisholm Trail Corridor Hike and Bike Facility Phase II		Construct sidewalks and shared use pathwidths vary from 8 ft to 10 ft; includes landscaping and lighting.	N/A	N/A	\$2,670,615	2019	No	N/A	FY15 Statewide TAP Funds: \$6,118,899
K40-21a	0909-36-152	Killeen Heritage Oaks Hike and Bike Trail, Segment 4	Platinum Dr to Chaparral Rd	Construct shared use path for pedestrians and bicyclists	N/A	N/A	\$3,448,284	2018	No	EJ, ARZ	
W45-01	0231-03-152	IH 14 Advanced Traffic Management System	Coryell County Line to FM 3423 (Indian Trail)	Construction of fiber optics, traffic cameras and Dynamic Message Boards	2	11	\$6,200,000	2021	Yes	EJ, L, H	FY21 Cat 8 Allocation: \$6,200,000
C30-03b	0231-02-062	Business US 190 Phase I	FM 1113 (Avenue D) to Constitution Dr	Construction of a raised median and conversion of one travel lane in each direction to a sidewalk/bicycle lane	4	4	\$10,420,000	2021	Yes	EJ	FY21 Cat 2M Allocation: \$10,000,000 FY21 Cat 10 Allocation: \$420,000
B40-05	0909-36-163	Belton Hike and Bike Trail Extension South (South Belton Shared Use Path)	IH-35 from FM 436 to Confederate Park Dr	Construct 12 ft wide hike and bike trail. Project will extend along FM 436, IH-35 northbound frontage road and Confederate Park Drive.	N/A	N/A	\$1,582,363	2021	No	EJ, P	FY21 Cat 9 TASA Allocation: \$1,582,363
W40-04a (1)	2502-01-021	Loop 121 Phase 1a	Lake Rd (FM 439) to South of W Ave O	Widen from two lanes to four lanes with a raised median	14	5	\$30,800,000	2021	Yes	EJ, H, P	FY21 Cat 2M Allocation: \$30,800,000
T40-15	0184-03-039 0232-01-053	Adams Ave/Central Ave. Bicycle/Pedestrian Improvements		Installation of ADA compliant sidewalks traveling east on Central Avenue from 31st Street to 3rd Street and west on Adams Avenue from 3rd Street to 31st Street with tapered connections to existing sidewalks at bridges	2	2	\$1,913,044	2021	Yes	EJ, H	FY21 Cat 7 Allocation: \$1,913,044
N40-04	0909-36-167		Park (North Mesquite) along Ave H to 10th St	Construct ADA compliant sidewalks, ramps, and crosswalks	6	3	\$1,247,042	2021	No	Р	FY21 Cat 7 Allocation: \$1,247,042

April 7, 2022



_

This page intentionally left blank.

End of Packet