

Technical Advisory Committee

March 2, 2022 9:30 a.m.



Agenda



Killeen-Temple Metropolitan Planning Organization Technical Advisory Committee Wednesday, March 2, 2022

Central Texas Council of Governments Building 2180 North Main Street, Belton, Texas 76513

Regular Meeting: 9:30 A.M.

Please join my meeting from your computer, tablet or smartphone. <u>https://meet.goto.com/756809085</u>

> You can also dial in using your phone. United States: <u>+1 (872) 240-3212</u> Access Code: 756-809-085

AGENDA

1. Call to Order.

P.O. BOX 729

- 2. Opportunity for Public Comment.
- 3. Staff Update (pgs. 8-10):
 - a) Meeting Schedule;
 - b) Other Updates;
 - c) Administrative Amendments; and
 - d) Air Quality.
- 4. Action Item: Regarding approval of minutes from the February 2, 2022 meeting (pgs. 12-14).
- 5. **Discussion and Action Item**: Regarding approval of the draft FY23-26 Transportation Improvement Program (TIP) and initiation of public involvement pending TXDOT's review (pgs. 16-20).
- 6. **Discussion and Action Item**: Regarding Resolution 2022-03 supporting Hill Country Transit District's (HCTD) Transit Asset Management/State of Good Repair Performance Measures for the region (pgs. 22-24).
- 7. **Discussion and Action Item**: Regarding Resolution 2022-04 supporting Hill Country Transit District's (HCTD) Public Transportation Agency Safety Plan (PTASP) targets as the MPO performance targets for the region (pgs. 26-28).
- 8. **Discussion and Action Item**: Regarding Resolution 2022-05 supporting April 2022 as National Distracted Driving Month (pgs. 30-32).
- 9. Discussion Item: Regarding Kimley Horn presentation on ACS Dashboard Tool (pgs. 34).
- 10. **Discussion Item**: Regarding FY21 Annual Project Listing (APL) (pgs. 36-52).

BELTON, TX 76513

The Killeen-Temple Metropolitan Planning Organization is committed to compliance with the Americans with Disabilities Act (ADA). Reasonable accommodations and equal opportunity for effective communications will be provided upon request. Please contact the KTMPO office at 254-770-2200 24 hours in advance if accommodation is needed. Citizens who desire to address the Board on any matter may sign up to do so prior to this meeting. Public comments will be received during this portion of the meeting. Comments are limited to 3 minutes maximum. No discussion or final action will be taken by the Board.

FAX 254-770-2360

254-770-2200

WWW.KTMPO.ORG



- 11. Discussion Item: Regarding FY21 Annual Expenditure Report (APER) (pgs. 54-80).
- 12. Discussion Item: Regarding public input received through February 2022 (pgs. 82-84).
- 13. Member comments.
- 14. Adjourn.

The Killeen-Temple Metropolitan Planning Organization is committed to compliance with the Americans with Disabilities Act (ADA). Reasonable accommodations and equal opportunity for effective communications will be provided upon request. Please contact the KTMPO office at 254-770-2200 24 hours in advance if accommodation is needed. Citizens who desire to address the Board on any matter may sign up to do so prior to this meeting. Public comments will be received during this portion of the meeting. Comments are limited to 3 minutes maximum. No discussion or final action will be taken by the Board.

| P.O. BOX 729 | | BELTON, TX 76513 | 254-770-2200 | | FAX 254-770-2360 | W W W . K T M P O . O R G _E |
|--------------|---|------------------|--------------|---|------------------|--|
| | _ | | | _ | | |



_

Item 3: Staff Update



Staff Update

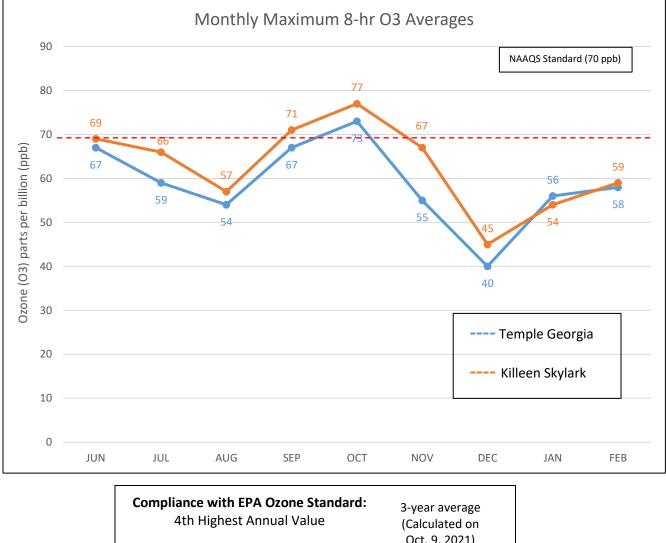
- a) Listed below are the upcoming KTMPO meetings:
 - March 8, 2022 Bicycle Pedestrian Advisory Committee
 - March 16, 2022 Transportation Planning Policy Board
 - April 6, 2022 Technical Advisory Committee
 - April 20, 2022 Transportation Planning Policy Board
 - May 4, 2022 Technical Advisory Committee
 - May 18, 2022 Transportation Planning Policy Board

All meetings are scheduled for 9:30am at the Central Texas Council of Governments offices in Belton, Texas, unless otherwise noted (ie – electronic meeting).

- b) Other Updates:
 - KTMPO will be undergoing a Federal Certification Review (FCR) during Spring 2022, staff is beginning to prepare for this.
 - Every four years, the Secretary of the U.S. Department of Transportation (DOT) must certify that each metropolitan planning organization (MPO) serving a transportation management area (TMA) is carrying out the metropolitan planning process in adherence with federal statutes and regulations.
 - FTA and FHWA conduct a review of the metropolitan planning process within each TMA and jointly issue this certification on behalf of the DOT Secretary, in accordance with 49 U.S.C. 5303(k).
- c) Administrative Amendments:
 - D45-02 Troy Mays Middle School SRTS (CSJ: 0909-36-180)
 Let date changed from 2021 to 2022
 - D45-01 W Main St/Luther Curtis Rd (CSJ: 0909-36-186)
 Let date changed 2022 to 2023
 - T40-13a Georgetown Railroad Trails (CSJ: 0909-36-173)
 Let date changed from 2022 to 2023
 - T45-18 SH 95 Turn Lanes (CSJ: 0320-01-079)
 - Let date changed from 2022 to 2023



d) Air Quality



| | 2019 | 2020 2021 | | Oct. 9, 2021) |
|---------|------|-----------|----|---------------|
| Temple | 63 | 64 | 67 | 65 |
| Killeen | 67 | 63 | 70 | 67 |
| | | | | |

Action Needed: No action needed; for discussion only.



_

Item 4: Meeting Minutes



KILLEEN-TEMPLE METROPOLITAN PLANNING ORGANIZATION (KTMPO) TECHNICAL ADVISORY COMMITTEE (TAC)

Wednesday, February 2, 2022 9:30 AM

Electronic Meeting

Central Texas Council of Governments (CTCOG) 2180 North Main Street Belton, TX 76513

Technical Advisory Committee Voting Members

Bob van Til – City of Belton Robert Lewis – City of Copperas Cove Kristina Ramirez – City of Harker Heights Andrew Zagars for Kent Cagle – City of Killeen Jason Deckman – City of Temple Bryan Neaves – Bell County Judge Roger Miller – Coryell County Davis Williams for Bobby Carroll – Lampasas County Darrell Burtner – Hill Country Transit District Victor Goebel – TxDOT Waco District Jodie Kelly for Jason Scantling – TxDOT Brownwood

Additional Attendees

Ryan Haverlah – City of Copperas Cove Anthony Woolstrum – City of Rogers Gary Smith – City of Troy Brenton Lane – TxDOT Waco District Christi Bonham – TxDOT Waco District Amanda Mooney – TxDOT Waco District Stephen Kasberg – TxDOT Bell County Office Gary Rushing – TXDOT Steven Beck – HCTD Derek Czapnik – HCTD Brigida Gonzalez – TxDOT TPP Mario Perez – Fort Hood Dan Malsom – Kimley Horn Caroline Leonard – Kimley Horn Lance Ballard – Kimley Horn Uryan Nelson – KTMPO James McGill – KTMPO Dominic Elizondo – KTMPO Anna Olvera – CTCOG Hope Geiger – CTCOG

Meeting Minutes:

1. Call to Order: Uryan Nelson called the meeting to order at 9:31 a.m.

2. Opportunity for Public Comment: No comments were made by the public.

3. Staff Update: Meeting Schedule; Other Updates; Administrative Amendments; Air Quality.

Uryan Nelson informed the TAC of upcoming KTMPO meetings through April and stated that the March meetings are tentatively planned to be in person at this time. Mr. Nelson reminded the TAC that staff are preparing for the Federal Certification Review (FCR) that KTMPO will be undergoing in the spring. Mr.

Nelson notified the members of three administrative amendments to project let dates. Maximum ozone air quality readings for the month of January were 56 parts per billion (ppb) at the Temple station and 54 ppb at the Killeen station.

4. Action Item: Approve minutes from the January 5, 2022 meeting.

David Williams noticed a clerical error in the minutes date.

Bobby Lewis made a motion to approve the January 5, 2022 meeting minutes with the corrected date, seconded by Jason Deckman; the motion passed unanimously.

5. Discussion and Action Item: Regarding Resolution 2022-02 supporting Safety Performance Measure Targets (PM1) for the region.

Bob van Til and Jason Deckman expressed some concerns with approving "higher" safety targets that could appear to be condoning traffic injuries and fatalities in the transportation system. Mr. Deckman recommended to add a clause to the resolution stating that the MPO supports the ultimate statewide goal of zero traffic fatalities and Mr. van Til concurred.

David Williams made a motion to recommend approval of Resolution 2022-02 supporting Safety Performance Measure Targets (PM1) for the region with the clause recommendation, seconded by Bob van Til; the motion passed unanimously.

6. Discussion Item: Regarding review of Draft FY23-26 Transportation Improvement Program (TIP).

James McGill informed the TAC that staff has begun development of the FY23-26 TIP and is planning to add projects for FY25-26. Mr. McGill shared a tentative development schedule and how much funding was estimated to be available for additional projects. The floor opened for discussion.

Multiple TAC members shared thoughts on project readiness and which projects they felt most deserving to be added to the TIP. Projects discussed included Belton's E 6th Ave project, Killeen's Chaparral Rd Phase 1, Copperas Cove's SH 9 Offramp, and Temple's Georgetown Railroad Trail Phase 2.

7. Discussion Item: Regarding Kimley Horn presentation on Dashboard Safety Tool.

Dan Malsom and Caroline Leonard with Kimley Horn presented the KMTPO Safety Tool Dashboard to the members and gave a brief training on how to navigate the dashboard.

8. Discussion Item: Regarding public input received through January 2022.

Public input received through January 2022 was presented to the TAC. No new comments were submitted since the last meeting.

9. Member Comments:

Jason Deckman updated the group on Temple's Mobility Master Plan progress. Uryan Nelson shared that staff was monitoring new grant programs from the BIL to potentially fund KTMPO projects.

10. Adjourn: The meeting adjourned at 10:34 a.m.

These meeting minutes were approved by TAC at their ______ meeting.

Uryan Nelson, KTMPO Director



_

Item 5: Draft FY23-26 TIP



Development of the FY 23-26 Transportation Improvement Program (TIP)

The Transportation Improvement Program (TIP) is a 4-year transportation planning document that includes a detailed listing of projects reasonably expected to be let within a four-year period. The TIP is to be updated every two years with the last update occurring in 2020. The current TIP covers FY21 through FY24.

Projects included in the TIP must be consistent with the Metropolitan Transportation Plan (MTP) and are chosen based on regional priority and available funding. The TxDOT Waco District and KTMPO have begun coordinating to complete a draft FY23-26 TIP using the latest 2022 Unified Transportation Plan (UTP) forecasts for Category Distribution.

A draft version of the FY23-26 TIP is included in the packet for your review along with the previously discussed funding scenario for new projects.

The final FY23-26 TIP must be submitted to TxDOT by June 10, 2022. A timeline for the STIP is included in your packet for review and the proposed schedule for the KTMPO TIP is provided below.

Schedule:

- January 19, 2022 TPPB review of FY23-26 TIP timeline; for discussion only;
- February 2, 2022 TAC review of draft FY23-26 TIP; for discussion only;
- February 16, 2022 TPPB review of draft FY23-26 TIP; for discussion only;
- March 2, 2022 TAC recommends approval of draft FY23-26 TIP and initiation of the public involvement process once KTMPO receives approval from TxDOT;
- March 16, 2022 TPPB approves draft FY23-26 TIP and initiates public involvement process once KTMPO receives approval from TxDOT;
- April 9, 2022 May 8, 2022 30 day public comment period (Tentative);
 Date TBD Two Public Hearings;
- May 4, 2022 TAC recommends approval of FY23-26 TIP (pending public comments);
- May 18, 2022 TPPB approves FY23-26 TIP;
- June 10, 2022 KTMPO submits FY23-26 TIP to TxDOT.

<u>Action Needed:</u> Recommend approval of draft FY23-26 TIP and initiation of the public involvement process once KTMPO receives approval from TxDOT.

| | Cat 2 | Cat 7 | Cat 9 |
|-----------------------|--------------|--------------|-----------|
| FY25-26 UTP Estimates | \$39,033,535 | \$13,068,577 | \$788,020 |

| | Alternative #3 | | | | | | | | | | |
|---------|------------------|-------------------------|----------------|---------------------|----------------------|----------|--|--|--|--|--|
| MPO ID | Priority Rank | Project Name | Estimated Cost | Funding Category | Programmed Amount | Let Date | | | | | |
| W35-01 | 3 | US 190 Bypass | \$72,464,000 | 2 | \$35,514,000 | 2025 | | | | | |
| C45-02 | 6 | SH 9 Offramp | \$1,960,000 | 2 | \$1,960,000 | 2025 | | | | | |
| K30-13a | 1 | Chaparral Rd Phase 1 | \$12,880,000 | 7 | \$10,304,000 | 2026 | | | | | |
| B45-02 | 2 | E 6th Ave Sidewalk | \$2,550,480 | 7 | \$2,040,384 | 2026 | | | | | |

New TIP Sheets

| DISTRICT | COUNTY | CSJ | HWY | LET DATE | PHASE | CITY | | PROJECT SPONSOR | YOE COST |
|-------------------|----------------------|----------------------|--|----------------------|-------------|--------------------------------|--------|---|-------------|
| BROWNWOOD | Lampasas | 0231-01-003 | US 190 | 2025 | С | Copperas Cove | | TxDOT | \$5,264,000 |
| LIMITS FROM: | 0.6 mi. W of FM 2657 | | | | | | | | |
| LIMITS TO: | Coryell County Line | | | | | REVISION DATE: | | May-22 | |
| DESCRIPTION: | Widen fro | m two to four lane | o four lane divided highway and construct interchange. | | | MPO ID: | | W35-01 | |
| | Widen inc | | amaca nigriway ana | construct interonang | . | FUNDING CATEGORY: | | 2M | |
| REMARKS: | | 3 190 Bypass Project | 190 Bypass Project (W35-01) | | | PROJECT HISTORY: | | KTMPO selected the FY21-24 TIP, to fiscal constraint ues | |
| TOTAL PROJECT CO | ST INFORMATION: | | COST OF APPROVED PHASES: | | | AUTHORIZED FUNDING BY CATEGORY | | | |
| PRELIMINARY ENGIN | EERING: | \$230,300 | | CATEGORY: | FEDERAL: | STATE: | LOCAL: | LOCAL CONT: | TOTAL: |
| RIGHT OF WAY: | | \$0 | | 2M | \$4,211,200 | \$1,052,800 | | | \$5,264,000 |
| CONSTRUCTION: | | \$5,264,000 | \$5,264,000 | | | | | | |
| CONSTRUCTION ENG | BINEERING: | \$0 | | TOTAL | \$4,211,200 | \$1,052,800 | \$0 | \$0 | \$5,264,000 |
| CONTINGENCIES: | | \$0 | | | | | | | |
| INDIRECTS: | | \$0 | | | | | | | |
| BOND FINANCING: | | \$0 | | | | | | | |
| TOTAL PROJECT CO | ST (YOE): | \$5,494,300 | | | | | | | |

| DISTRICT | COUNTY | CSJ | HWY | LET DATE | PHASE | CITY | | PROJECT SPONSOR | YOE COST |
|------------------|-----------------------|--|-----------------------|----------------------|--------------------------------|--|--------|--------------------|--------------|
| WACO | Coryell | 0231-19-003 | US 190 | 2025 | С | Copperas Cove | | TxDOT | \$60,480,000 |
| LIMITS FROM: | Coryell County Line | | | | | | | | |
| LIMITS TO: | US 190 W of Clarke Rd | | | | | REVISION DATE: | | May-22 | |
| DESCRIPTION: | Widen fro | m two to four lane | divided highway and o | construct interchand | 9 | MPO ID: | | C45-02 | |
| | Widen no | | anded highway and t | Sonatuot interchang | . | FUNDING CATEGORY: | | 2M | |
| REMARKS: | (W35-01) | December 2018 KTM PROJECT HISTORY: project; originally in the but moved out due to f issues | | | | n the FY21-24 TIP, to fiscal constraint | | | |
| TOTAL PROJECT CO | OST INFORMATION: | COST OF APPROVED PHASES: | | | AUTHORIZED FUNDING BY CATEGORY | | | PRY | |
| PRELIMINARY ENGI | NEERING: | \$1,925,700 | | CATEGORY: | FEDERAL: | STATE: | LOCAL: | LOCAL CONT: | TOTAL: |
| RIGHT OF WAY: | | \$206,000 | | 2M | \$18,824,000 | \$4,706,000 | | | \$23,530,000 |
| CONSTRUCTION: | | \$60,480,000 | \$60,480,000 | 4U | \$29,560,000 | \$7,390,000 | | | \$36,950,000 |
| CONSTRUCTION EN | GINEERING: | \$0 | | TOTAL | \$48,384,000 | \$12,096,000 | \$0 | \$0 | \$60,480,000 |
| CONTINGENCIES: | | \$0 | | | | | | | |
| INDIRECTS: | | \$0 | | | | | | | |
| BOND FINANCING: | | \$0 | | | | | | | |
| TOTAL PROJECT CO | OST (YOE): | \$62,611,700 | | | | | | | |

| DISTRICT | COUNTY | CSJ | HWY | LET DATE | PHASE | CITY | | PROJECT SPONSOR | YOE COST |
|---|------------------|--------------------------------|--------------------|-----------|--------------------------------|------------------|----------|--------------------|-------------|
| WACO | Coryell | 0231-02-067 | US 190 | 2025 | С | Copperas Cove | | TxDOT | \$6,720,000 |
| LIMITS FROM: | SH 9 | | | | | | | | |
| LIMITS TO: | Business 190 | | | | | REVISION DATE: | | May-22 | |
| DESCRIPTION: | | Con | struct Interchange | | | MPO ID: | | C45-02 | |
| | | 601 | struct interchange | | | FUNDING CATEGORY | : | 2M | |
| REMARKS: Part 3 of the LIS 100 Bynass Project (M/35.01) PRO IECT HISTORY: Project | | | | | | | | | |
| TOTAL PROJECT CO | OST INFORMATION: | COST OF APPROVED PHASES: | | | AUTHORIZED FUNDING BY CATEGORY | | | ORY | |
| PRELIMINARY ENGI | NEERING: | \$323,370 | | CATEGORY: | FEDERAL: | STATE: | LOCAL: | LOCAL CONT: | TOTAL: |
| RIGHT OF WAY: | | \$0 | | 2M | \$5,376,000 | \$1,344,000 | | | \$6,720,000 |
| CONSTRUCTION: | | \$6,720,000 | \$6,720,000 | | | | | | |
| CONSTRUCTION EN | GINEERING: | \$0 | | TOTAL | \$5,376,000 | \$1,344,000 | \$0 | \$0 | \$6,720,000 |
| CONTINGENCIES: | | \$0 | | | | | | | |
| INDIRECTS: | | \$0 | | | | | | | |
| BOND FINANCING: | | \$0 | | | | | | | |
| TOTAL PROJECT CO | DST (YOE): | \$7,043,370 | | | | | | | |

| DISTRICT | COUNTY | CSJ | HWY | LET DATE | PHASE | CITY | | PROJECT SPONSOR | YOE COST |
|--------------------|--------------------------------|----------------------|---|--------------------------------|-------------|-------------------|--------|--------------------|--------------------|
| WACO | Coryell | | SH 9 | 2025 | С | Copperas Cove | | Copperas Cove | \$1,960,000 |
| LIMITS FROM: | SH 9 | | | | | | | | |
| LIMITS TO: | Business 190 | | | | | REVISION DATE: | | May-22 | |
| DESCRIPTION: | Construct an int | erchange turnaround | from easthound SH | 9 to westbound Bus | iness 100 | MPO ID: | | C45-02 | |
| | Construct an int | lerenange turnaround | d from eastbound SH 9 to westbound Business 190 | | | FUNDING CATEGORY: | | 2M | |
| REMARKS: | | | | | | PROJECT HISTORY: | | March 2022 KTMP | O selected project |
| TOTAL PROJECT COS | COST OF APPROVED PHASES: | | | AUTHORIZED FUNDING BY CATEGORY | | | | | |
| PRELIMINARY ENGINE | ERING: | \$143,132 | | CATEGORY: | FEDERAL: | STATE: | LOCAL: | LOCAL CONT: | TOTAL: |
| RIGHT OF WAY: | | \$300,000 | | 2M | \$1,568,000 | \$392,000 | | | \$1,960,000 |
| CONSTRUCTION: | | \$1,960,000 | \$1,960,000 | | | | | | |
| CONSTRUCTION ENGI | NEERING: | \$143,131 | | TOTAL | \$1,568,000 | \$392,000 | \$0 | \$0 | \$1,960,000 |
| CONTINGENCIES: | | \$176,162 | | | | | | | |
| INDIRECTS: | | \$0 | | | | | | | |
| BOND FINANCING: | | \$0 | | | | | | | |
| TOTAL PROJECT COS | T (YOE): | \$2,722,425 | | | | | | | |

| DISTRICT | COUNTY | CSJ | HWY | LET DATE | PHASE | CITY | | PROJECT SPONSOR | YOE COST |
|--------------------|----------------------|--------------------------------|------------------|--|--------------------------------|---------------------|-------------|--------------------|--------------|
| WACO | Bell | 0909-36-175 | CS | 2026 | С | Killeen | | Killeen | \$12,880,000 |
| LIMITS FROM: | SH 195 | | | | | | | | |
| LIMITS TO: | E Trimmier Rd | | | | | REVISION DATE: | | May-22 | |
| DESCRIPTION: | | between SH 195 and I | | | | MPO ID: | | K30-13a | |
| | center turn lane. At | | road | ft sidewalk or Shared Use Path on both sides of the road | | | | 7 | |
| REMARKS: | | | PROJECT HISTORY: | | March 2022 KTMF | PO selected project | | | |
| TOTAL PROJECT COS | T INFORMATION: | COST OF APPROVED PHASES: | | | AUTHORIZED FUNDING BY CATEGORY | | | | |
| PRELIMINARY ENGINE | ERING: | \$0 | | CATEGORY: | FEDERAL: | STATE: | LOCAL: | LOCAL CONT: | TOTAL: |
| RIGHT OF WAY: | | \$0 | | 7 | \$10,304,000 | \$0 | \$2,576,000 | | \$12,880,000 |
| CONSTRUCTION: | | \$12,880,000 | \$12,880,000 | | | | | | |
| CONSTRUCTION ENGI | NEERING: | \$0 | | TOTAL | \$10,304,000 | \$0 | \$2,576,000 | \$0 | \$12,880,000 |
| CONTINGENCIES: | | \$0 | | | | | | | |
| INDIRECTS: | | \$0 | | | | | | | |
| BOND FINANCING: | | \$0 | | | | | | | |
| TOTAL PROJECT COS | T (YOE): | \$12,880,000 | | | | | | | |

| DISTRICT | COUNTY | CSJ | HWY | LET DATE | PHASE | CITY | | PROJECT SPONSOR | YOE COST | |
|---------------------------------|----------------------|-----------------------|-----------------------------------|-----------------------|---------------|-------------------|--------------------------------|--------------------|---------------------|--|
| WACO | Bell | | CS | 2026 | С | Belton | | Belton | \$2,550,480 | |
| LIMITS FROM: | Main St (SH 317) | | | | | | | | | |
| LIMITS TO: | IH-35 | | | | | REVISION DATE: | | May-22 | | |
| DESCRIPTION: | Construct 5 ft sidev | valks along both sid | es of E 6 th Ave (FM 9 | 3) from Main St (SH ' | 317) to IH-35 | MPO ID: | | B45-02 | | |
| | | valite along beth sid | | o) nom main or (or r | | FUNDING CATEGORY: | | 7 | | |
| REMARKS: | | | | | | PROJECT HISTORY: | | March 2022 KTMF | PO selected project | |
| TOTAL PROJECT COST INFORMATION: | | | COST OF APPROVED PHASES: | APPROVED | | | AUTHORIZED FUNDING BY CATEGORY | | | |
| PRELIMINARY ENGIN | NEERING: | \$276,000 | | CATEGORY: | FEDERAL: | STATE: | LOCAL: | LOCAL CONT: | TOTAL: | |
| RIGHT OF WAY: | | \$0 | | 7 | \$2,040,384 | | \$510,096 | | \$2,550,480 | |
| CONSTRUCTION: | | \$2,550,480 | \$2,550,480 | | | | | | | |
| CONSTRUCTION EN | GINEERING: | \$275,000 | | TOTAL | \$2,040,384 | \$0 | \$510,096 | \$0 | \$2,550,480 | |
| CONTINGENCIES: | | \$510,096 | | | | | | | | |
| INDIRECTS: | | \$0 | | | | | | | | |
| BOND FINANCING: | | \$0 | | | | | | | | |
| TOTAL PROJECT CO | OST (YOE): | \$3,611,576 | | | | | | | | |



Item 6: Resolution 2022-03: State of Good Repair Performance Targets



Transit Asset Management / State of Good Repair Performance Targets

The Transit Asset Condition Performance Rule, found in 49 CFR 625.43, establishes performance measures to assess the condition of regional transit networks as defined as State of Good Repair (SOGR) and documented in a transit agency's Transit Asset Management Plan (TAMP).

HCTD evaluates all assets annually using SOGR ratings and their useful life benchmark (ULB) in the TAMP and utilizes the data as part of their overall maintenance strategy and to determine compliance with performance benchmarks.

KTMPO initially adopted Hill Country Transit District (HCTD) State of Good Repair performance targets and objectives for urban and rural systems as the MPO performance targets for the region on June 21, 2017 as required under Federal Transit Administration's (FTA) Transit Asset Management (TAM) Final Rule.

KTMPO approved adoption of the HCTD State of Good Repair performance targets again in January 2019, February 2020, and March 2021 as required by law.

The 2022 TAMP Annual Report and Resolution 2022-03, supporting the adoption of SOGR targets for the region are included in the meeting packet for review.

<u>Action Needed:</u> Recommend approval of Resolution 2022-03 supporting HCTD's State of Good Repair performance targets for the region.



RESOLUTION NO. 2022-03

A RESOLUTION OF THE KILLEEN-TEMPLE METROPOLITAN PLANNING ORGANIZATION ANNUAL ADOPTION OF TARGETS FOR FEDERAL TRANSIT ADMINISTRATION TRANSIT ASSET MANAGEMENT PERFORMANCE MEASURES ESTABLISHED BY THE TEXAS DEPARTMENT OF TRANSPORTATION.

- **WHEREAS;** Hill Country Transit District (HCTD) serves as the transit operator and designated recipient for federal transit funding within the urban service area; and
- WHEREAS; HCTD established State of Good Repair performance targets and objectives for both their urban and rural systems in their Transit Asset Management Plan (TAMP) as required under the Transit Asset Management (TAM) Final Rule by the Federal Transit Administration (FTA); and
- WHEREAS;the TAMP supports the basic objective of ensuring all equipment is in a State of Good
Repair (SOGR) and is utilized as a tool to guide HCTD asset maintenance decisions; and
- **WHEREAS;** and all HCTD assets including, fleet vehicles, maintenance equipment, and facilities are evaluated using SOGR Ratings; and
- WHEREAS; the performance target is to have less than 30% of the assets within each group exceed their useful life benchmark (ULB); and
- NOW, THEREFORE, BE IT RESOLVED that the Killeen-Temple Metropolitan Planning Organization (KTMPO) Transportation Planning Policy Board has agreed to adopt HCTD's State of Good Repair urban and rural performance targets identified in the TAMP as the MPO performance targets for the region for 2022; and
- WHEREAS; the KTMPO Policy Board authorizes future revisions of HCTD's TAMP to be administratively approved by KTMPO and presented to the Technical Advisory Committee and Policy Board; and
- **BE IT FURTHER RESOLVED** that the KTMPO Policy Board will plan and program projects that contribute to the accomplishment of said targets.
- PASSED AND ADOPTED on this 16th day of March 2022, at a regular meeting of the KTMPO Policy Board, which was held in compliance with the Open Meetings Act, Texas Government Code, 551.001, et seq., and at which meeting a quorum was present and voting.

ATTEST:



Item 7: Resolution 2022-04: PTASP Performance Targets



Public Transit Agency Safety Plan (PTASP) Performance Targets

The Transit Safety Performance Rule, found in 49 CFR 673.11, establishes performance measures to assess the safety management systems of regional transit networks documented in a transit agency's Public Transit Agency Safety Plan (PTASP). These performance targets measure the safety management activities an agency undertakes and evaluate how well agency's safety management systems are performing.

KTMPO initially adopted Hill Country Transit District (HCTD) Safety Performance Targets and objectives for the transit system as the MPO performance targets for the region on December 16, 2020 as required under Federal Transit Administration's (FTA) Public Transit Agency Safety Plan (PTASP) Final Rule.

HCTD has not changed the original PTASP and is still being implemented as described in the plan. That plan is still certified by FTA and is currently scheduled to be recertified by HCTD at the end of March.

HCTD's current PTASP and Resolution 2022-04, supporting the adoption of safety performance targets for the region are included in the meeting packet for review.

Action Needed: Recommend approval of Resolution 2022-04 supporting HCTD's transit system safety performance targets for the region.



RESOLUTION NO. 2022-04

A RESOLUTION OF THE KILLEEN-TEMPLE METROPOLITAN PLANNING ORGANIZATION (KTMPO) IN SUPPORT OF THE ADOPTION OF HILL COUNTRY TRANSIT DISTRICT'S PUBLIC TRANSPORTATION AGENCY SAFETY PLAN (PTASP) AND RESPECTIVE PERFORMANCE TARGETS.

- WHEREAS; United States Code, Title 49. Transportation, Subtitle III General and Intermodal Programs, Chapter 53 Public Transportation, Section 5307 Urbanized Area Formula Grants provides that public transportation agencies prepare and maintain an agency safety plan. On July 19, 2018, Federal Transit Administration (FTA) published the Public Transportation Agency Safety Plan (PTASP) Final Rule, which requires certain operators of public transportation systems that receive federal funds under FTA's Urbanized Area Formula Grants to develop safety plans that include the processes and procedures to implement Safety Management Systems (SMS); and
- WHEREAS; Hill Country Transit District (HCTD) serves as the transit operator and designated recipient for federal transit funding within the urban service area and has published a PTASP as required by FTA; and
- WHEREAS; the KTMPO, which serves as the metropolitan planning organization (MPO) for the Killeen-Temple Metropolitan Area, has the responsibility under the provisions of Fixing America's Surface Transportation (FAST) Act for developing and carrying out a continuing, cooperative and comprehensive transportation planning process for the Metropolitan Area; and
- **WHEREAS;** pursuant to KTMPO's responsibilities as the MPO for the region must agree with such PTASP, concur in the performance targets, and accept such targets as being applicable to the Hill County Transit District in the Killeen-Temple Metropolitan Area; and
- NOW, THEREFORE, BE IT RESOLVED that the Killeen-Temple Metropolitan Planning Organization (KTMPO) Transportation Planning Policy Board agrees to support and adopt the Hill Country Transit District PTASP and associated performance targets as the MPO performance targets for the region and reflect these targets in the Transportation Improvement Program and Metropolitan Transportation Plan; and
- **BE IT FURTHER RESOLVED** that the KTMPO Policy Board will plan and program projects that contribute to the accomplishment of said targets.
- PASSED AND ADOPTED on this 16th day of March 2022, at a regular meeting of the KTMPO Policy Board meeting which was held in compliance with the Open Meetings Act, Texas Government Code, 551.001, *et seq.*, and at which meeting a quorum was present and voting.

ATTEST:



Item 8: Resolution 2022-05: National Distracted Driving Awareness Month – April 2022



National Distracted Driving Awareness Month

The National Highway Traffic Safety Administration (NHTSA), in partnership with the US Department of Transportation (DOT), state DOT's, and other national safety organizations promotes April as National Distracted Driving Month.

Distracted driving has become a major issue since the turn of the century driven mostly by the increase in prevalence of cell phones. This issue has quickly become one of the most dangerous traffic safety hazards in the country creating a need to be frequently addressed and combatted against however possible.

For more information: <u>NHTSA - Distracted Driving</u>

Attached to this meeting packet is a resolution supporting National Distracted Driving Month and the safe operation of vehicles in Texas. KTMPO encourages area cities to also support and promote National Distracted Driving Month as deemed appropriate in accordance with city and county orders.

Resolution 2022-05, supporting April 2022 as National Distracted Driving Awareness Month is included in the meeting packet for review.

<u>Action Needed:</u> Recommend approval of Resolution 2022-05 supporting April 2022 as National Distracted Driving Awareness Month.



RESOLUTION NO. 2022-05

A RESOLUTION OF THE KILLEEN-TEMPLE METROPOLITAN PLANNING ORGANIZATION SUPPORTING APRIL 2022 AS NATIONAL DISTRACTED DRIVING MONTH

- WHEREAS;The National Highway Traffic Safety Administration (NHTSA) has declared the month of
April 2022 as National Distracted Driving Month; and
- WHEREAS; distracted driving is any activity that diverts attention from driving, including talking or texting on your phone, eating and drinking, talking to people in your vehicle, adjusting the entertainment or navigation system; and
- **WHEREAS;** you cannot drive safely unless the task of driving has your full attention and any nondriving activity is a potential distraction and increases your risk of crashing; and
- WHEREAS; distracted driving killed 3,142 people in 2019, an increase of 10% from 2018; and
- WHEREAS;distracted driving is the No. 2 reason for traffic related crashes on Texas roadways causing
1 in 5 crashes in 2020 in which 364 people died and 2,200 were seriously injured; and
- **WHEREAS;** since September 1, 2017 it has been illegal to read, write, or send a text while driving in Texas, with fines of up to \$200 for violators; and
- **WHEREAS;** the Texas Department of Transportation (TxDOT) is fully committed to ending all traffic related deaths on Texas roads and is reminding all Texans to put their phones down and give driving their full attention whenever they are behind the wheel;
- **NOW, THEREFORE, BE IT RESOLVED** that the Killeen-Temple Metropolitan Planning Organization hereby recognizes and supports the month of April 2022 as National Distracted Driving Month.
- **BE IT FURTHER RESOLVED** that the Killeen-Temple Metropolitan Planning Organization urges all motorists to put down their phones and focus solely on the task of driving while operating a vehicle for their safety and the safety of those around them.
- **PASSED AND ADOPTED** on this 16th day of March 2022 at a regular meeting of the KTMPO Policy Board, which was held in compliance with the Open Meetings Act, Texas Government Code, 551.001, *et seq.*, and at which a quorum was present and voting.

ATTEST:



_

Item 9: ACS Dashboard Tool Presentation



Kimley Horn ACS (Census) Dashboard Tool

In November, KTMPO began working with Kimley Horn to develop an MPO Dashboard. The purpose of this project is to make transportation related planning information available to policy makers, planners, and the public. The dashboard will also house federally required performance measure data and create a better way for the public to engage with MPO planning process.

Kimley Horn has created a plan to develop the various "tools" of the dashboard in phases and will present draft versions of each "tool" over the coming months.

Today, they will give a presentation and introduction to the American Community Services (ACS) Census tool.

Link: KTMPO Census Dashboard

Action Needed: No action needed; for discussion only.

Item 10: FY21 APL



_ _ _ _ _ _ _

Agenda Item #10

_

FY21 Annual Project Listing (APL)

Each Fiscal Year (FY), all MPO's are required by TxDOT to submit a listing of all projects completed in their region during that FY. This listing includes added capacity, maintenance, and bridge projects.

The attached report contains the FY21 Annual Project Listing for the KTMPO region.

Action Needed: No action needed; for discussion only.



2021 Annual Project Listing (APL) Summary

FY 2021 Annual Project Listing

| Federal Obligations Summary | | | | | | |
|------------------------------------|----|-----------------|-------------|-----------------|--|--|
| Project Type Quantity FHWA FTA Tot | | | | | | |
| Highway | 6 | \$64,070,228.54 | | \$64,070,228.54 | | |
| Bicycle and Pedestrian | 5 | \$4,032,870.38 | | \$4,032,870.38 | | |
| Grouped | 9 | \$18,214,879.93 | | \$18,214,879.93 | | |
| Transit | 6 | | \$5,522,065 | \$5,522,065.00 | | |
| Total Federal Obligations | 26 | \$86,317,978.85 | \$5,522,065 | \$91,840,043.85 | | |

Killeen-Temple Metropolitan Planning Organization

Highway Projects Summary

| | 1 | | |
|---|--|---------------------------------------|-------------------------------|
| Federal-Aid Project Number: 1102054 | | | |
| | | | |
| CSJ Number: 0231-03-129 | MPO Project ID: W30-27 / K30-01 | Sponsor: TxDOT / Killeen | Phase of Work: C, E |
| 0231-03-123 | W30-277 K30-01 | | С, L |
| Project Name/Facility: | Limits: | | Funding Categories: |
| US 190 | From: .2 Mi E of FM 3470 | | 3PTF |
| | To: .3 Mi W of FM 2410 | | |
| Project Description: | | | |
| Construct overpass at Rosewood | Dr | | |
| | Amount of Federa | al Funding Programmed in MPO TIP: | \$ 0.00 |
| Federal-Aid Project Number: 1102054 | | | |
| CSJ Number: | MPO Project ID: | Sponsor: | Phase of Work: |
| 2304-02-035 | H15-02 | Harker Heights | С, Е |
| | | _ | |
| Project Name/Facility: | Limits: | | Funding Categories: |
| FM 2410 | From: FM 3470 | | 3PTF |
| | To: Roy Reynolds Drive | | |
| Project Description: | | | |
| Widen from 2 to 4 lanes with cor | ntinuous left turn | | |
| | Amount of Federa | al Funding Programmed in MPO TIP: | \$ 0.00 |
| | Amount of Fede | ral Funding Obligated in Fiscal Year: | \$ 806,000.00 |
| A.m.o. | unt of Endoral Euroding Romaining | and Available for Subsequent Years: | \$ 0.00 |
| Amo | unt of rederal runding Kemaning a | and Available for Subsequent rears. | \$ 0.00 |
| Federal-Aid Project Number: 2012125 | | | |
| CSJ Number: | MPO Project ID: | Sponsor: | Phase of Work: |
| 0320-06-001 | T15-01 | Temple | С, Е |
| | | - | |
| Project Name/Facility: LP 363 | Limits: From: IH 35 NORTH OF TEMPLE | | Funding Categories: 12, LC |
| LF 303 | To: SH 53 | | 12, LC |
| | 10. 30 33 | | |
| Project Description: CONSTRUCT NORTHBOUND FROM 36/SH 53 | NTAGE ROAD TO PROVIDE INTERIM | 4-LANE DIVIDED HWY & ADD OVERP | ASS AT WENDLAND DR & AT SH |
| | | al Funding Programmed in MPO TIP: | \$ 16 000 000 00 |

| Amount of rederal runding programmed in MPO TP. | \$ 10,000,000.00 |
|---|------------------|
| | |
| Amount of Federal Funding Obligated in Fiscal Year: | \$ 1,024,228.54 |
| | |

Amount of Federal Funding Remaining and Available for Subsequent Years: \$0.00

| Federal-Aid Project Number: | | | |
|-----------------------------------|------------------------------|--|---------------------|
| 2019599 | | | |
| | | | |
| CSJ Number: | MPO Project ID: | Sponsor: | Phase of Work: |
| 0185-01-030 | W35-12 | TxDOT | C |
| | | | |
| Project Name/Facility: | Limits: | | Funding Categories: |
| US 190 | From: 2.0 MI S of FM 436 | in Heidenheimer | 4 |
| | To: Milam C/L | | |
| | | | |
| Project Description: | ided word bighters | | |
| Widen from 2 lane to 4 lane div | ided rural nignway | | |
| | Amount of | Federal Funding Programmed in MPO TIP: | \$ 50,240,000.00 |
| | Amount of | rederar funding riogrammed in the O fire. | \$ 50,240,000.00 |
| | | | |
| | | | |
| Federal-Aid Project Number: | | | |
| 2019599 | | | |
| | | | |
| CSJ Number: | MPO Project ID: | Sponsor: | Phase of Work: |
| 0185-02-036 | | TxDOT | С |
| | | | |
| Project Name/Facility: | Limits: | | Funding Categories: |
| US 190 | From: THE BELL COUNTY I | LINE | 12 |
| | To: 2.0 MI.EAST OF THE B | ELL COUNTY LINE | |
| Γ | | | |
| Project Description: | | | |
| WIDEN FROM 2 LANE TO 4 LAN | E DIVIDED RURAL | | |
| | | | ¢ 11 200 000 00 |
| | Amount of | Federal Funding Programmed in MPO TIP: | \$ 11,360,000.00 |
| | Amount o | of Federal Funding Obligated in Fiscal Year: | \$ 11,000,000.00 |
| | | | ÷ =)••••)•••••• |
| Am | ount of Federal Funding Rema | aining and Available for Subsequent Years: | \$ 0.00 |
| | | | |
| Federal-Aid Project Number: | | | |
| 2021228 | _ | | |
| | | | |
| CSJ Number: | MPO Project ID: | Sponsor: | Phase of Work: |
| 0231-03-152 | W45-01 | TxDOT | С |
| | | | |
| Project Name/Facility: | Limits: | | Funding Categories: |
| IH 14 | From: Coryell County Line | 2 | 2M |
| | To: FM 3423 (Indian Trail | | |
| | | | |
| Project Description: | | | |
| Construction of fiber optics, tra | ffic cameras, and dynamic me | ssage boards | |
| | | | . |
| | Amount of | Federal Funding Programmed in MPO TIP: | \$ 4,960,000.00 |
| | Amount | of Federal Funding Obligated in Fiscal Year: | \$ 1,000,000.00 |
| | Anount e | server and the obligated in Fiscal Teal. | \$ 1,000,000.00 |
| Am | ount of Federal Funding Rema | aining and Available for Subsequent Years: | \$ 0.00 |
| | | | |

Bike Projects Summary

| Federal-Aid Project Number: 2020839 | 4 | | |
|---|--|--|------------------------------|
| CCI Number | | | |
| CSJ Number: 1835-02-059 | MPO Project ID: T40-12 | Sponsor: Temple | Phase of Work: C |
| Project Name/Facility: | Limits: | | Funding Categories: |
| FM 1741 | From: WEST AVENUE A | | 10, LC |
| | To: BLUE MEADOW DRIVE | | |
| Project Description: CONSTRUCTION OF SIDEWALKS | TO FILL IN GAPS IN PEDESTRIAN N | ETWORK ALONG FM 1741 (31ST STREE | т) |
| | Amount of Fede | ral Funding Programmed in MPO TIP: | \$ 594,881.00 |
| | Amount of Fed | leral Funding Obligated in Fiscal Year: | \$ 1,901,290.38 |
| Amo | ount of Federal Funding Remaining | g and Available for Subsequent Years: | \$ 0.00 |
| Federal-Aid Project Number: 2021358 | | | |
| CSJ Number: | MPO Project ID: | Sponsor: | Phase of Work: |
| 0184-03-039 | T40-15 | Temple | C |
| | | | |
| Project Name/Facility: | Limits: | | Funding Categories: |
| SH 53 | From: IH-35 | | |
| | To: Spur 290 | | |
| Project Description: | | | |
| | dewalks traveling east on Central A | venue from 31st Street to 3rd Street a | nd west on Adams Avenue from |
| 3rd Street to 31st Street with ta | pered connection to existing sidew | valks at bridges | |
| | Amount of Fede | eral Funding Programmed in MPO TIP: | \$ 298,435.00 |
| | _ | | |
| Federal-Aid Project Number: 2021358 | | | |
| CSJ Number: | MPO Project ID: | Sponsor: | Phase of Work: |
| 0232-01-053 | T40-15 | Temple | C |
| Project Name/Facility: | Limits: | | Funding Categories: |
| SH 53 | From: Spur 290 | | runung categories. |
| 51155 | To: Martin Luther King Jr. Blvd | | |
| | | | |
| - | dewalks traveling east on Central A pered connection to existing sidew | venue from 31st Street to 3rd Street a valks at bridges | nd west on Adams Avenue from |
| | Amount of Fede | eral Funding Programmed in MPO TIP: | \$ 84,174.00 |
| | Amount of Fed | leral Funding Obligated in Fiscal Year: | \$ 810,548.00 |
| Amo | ount of Federal Funding Remaining | g and Available for Subsequent Years: | \$ 0.00 |

| Federal-Aid Project Number: | | | |
|-----------------------------------|-------------------------------------|---------------------------------------|---------------------------------|
| 2021760 | | | |
| CSJ Number: | MPO Project ID: | Sponsor: | Phase of Work: |
| 0909-36-180 | D45-02 | Тгоу | С, Е |
| Project Name/Facility: | Limits: | | Funding Categories: |
| VA | From: On Lee Mays Blvd and Luth | ner Curtis Rd | |
| | To: Raymond Mays Middle Schoo | bl | |
| Project Description: | | | |
| Construct 0.2 miles of accessible | e sidewalks with crosswalks and ADA | ramps along Lee Mays Blvd and Luth | ner Curtis Rd ending at Raymond |
| Mays MS | | | |
| | Amount of Federa | I Funding Programmed in MPO TIP: | \$ 0.00 |
| | | | |
| | Amount of Feder | ral Funding Obligated in Fiscal Year: | \$ 73,991.00 |
| Amo | ount of Federal Funding Remaining a | and Available for Subsequent Years: | \$ 0.00 |
| | | | |
| Federal-Aid Project Number: | | | |
| 2021786 | _ | | |
| | | | |
| CSJ Number: | MPO Project ID: | Sponsor: | Phase of Work: |
| 0909-36-167 | N40-04 | Nolanville | С |
| Project Name/Facility: | Limits: | | Funding Categories: |
| CS | From: Park (North Mesquite) Alo | ng Ave H | |
| | To: 10th Street | | |
| | ŀ | | |

| Project Descript | ion: |
|------------------|------|
|------------------|------|

Construct ADA compliant sidewalks, ramps, and crosswalks along Mesquite St. beginning at the Park to E Avenue H and from E Avenue H to 10th St

| Amount of Federal Funding Programmed in MPO TIP: | \$ 0.00 |
|---|-----------------|
| Amount of Federal Funding Obligated in Fiscal Year: | \$ 1,247,041.60 |
| Amount of Federal Funding Remaining and Available for Subsequent Years: | \$ 0.00 |

Grouped Projects Summary

| Federal-Aid Project Number: 1902272 | | | |
|---|----------------------------------|--|---------------------|
| CSJ Number: 1835-02-056 | MPO Project ID: | Sponsor: TxDOT | Phase of Work: C |
| | - | | |
| Project Name/Facility: | Limits: | | Funding Categories: |
| FM 1741 | From: WATERS DAIRY RD | | 1 |
| | To: SH 53 | | |
| Project Description: MILL AND OVERLAY | | | |
| | Amount of | Federal Funding Programmed in MPO TIP: | \$ 1,358,450.61 |
| | Amount c | of Federal Funding Obligated in Fiscal Year: | \$ 1,358,450.61 |
| Amo | unt of Federal Funding Rema | aining and Available for Subsequent Years: | \$ 0.00 |
| Federal-Aid Project Number: 2009531 | | | |
| CSJ Number: | MPO Project ID: | Sponsor: | Phase of Work: |
| 0015-06-071 | T15-06B | TxDOT | C, E, R |
| | | | |
| Project Name/Facility: | Limits: | | Funding Categories: |
| IH 35 | From: AMITY ROAD | | 4 |
| | To: US 190 | | |
| Project Description: RECONSTRUCT AND WIDEN FRO | M FOUR TO SIX LANES TO REI | DUCE CONGESTION AND ENHANCE SAFETY | |
| | Amount of | Federal Funding Programmed in MPO TIP: | \$ 2,752,457.33 |
| | Amount o | of Federal Funding Obligated in Fiscal Year: | \$ 2,752,457.33 |
| Amo | unt of Federal Funding Rema | aining and Available for Subsequent Years: | \$ 0.00 |
| Federal-Aid Project Number: 2019313 | | | |
| CSJ Number: | MPO Project ID: | Sponsor: | Phase of Work: |
| 2136-01-015 | PH-3 | TxDOT | С |
| | | | |
| Project Name/Facility: FM 2268 | Limits: From: @ CAMPBELL BRAN | | Funding Categories: |
| FIVI 2208 | To: (STR #004) | | 6 |
| Project Description: | | | |
| REPLACE BRIDGE AND APPROAC | HES | | |
| | Amount of | Federal Funding Programmed in MPO TIP: | \$ 970,629.10 |
| | Amount o | of Federal Funding Obligated in Fiscal Year: | \$ 970,629.10 |
| Amo | unt of Federal Funding Rema | aining and Available for Subsequent Years: | \$ 0.00 |

46

| | _ | | |
|--|-----------------------------------|--|---------------------|
| Federal-Aid Project Number: | _ | | |
| 2019837 | | | |
| CSJ Number: | MPO Project ID: | Sponsor: | Phase of Work: |
| 0015-05-050 | | TxDOT | C |
| | | | |
| Project Name/Facility: | Limits: | | Funding Categories: |
| SH 317 | From: FM 93 | | 8 |
| | To: 0.25 MI S OF FM 93 | | |
| Project Description: | | | |
| IMPROVE AND INTERCONNECT | TRAFFIC SIGNALS | | |
| | | | |
| | Amount of Fee | deral Funding Programmed in MPO TIP: | \$ 595,118.96 |
| | Amount of Fe | ederal Funding Obligated in Fiscal Year: | \$ 595,118.96 |
| | Anount of the | | \$ 333,110.30 |
| Amo | ount of Federal Funding Remaining | ng and Available for Subsequent Years: | \$ 0.00 |
| | | | |
| Federal-Aid Project Number: | | | |
| 2019937 | | | |
| CSJ Number: | MDO Droject ID: | Chancer | Phase of Work: |
| 0836-02-076 | MPO Project ID: | Sponsor: TxDOT | C |
| 0000 02 070 | | | C |
| Project Name/Facility: | Limits: | | Funding Categories: |
| SH 195 | From: 0.2 MI S OF FM 3470 | | 8 |
| | To: 0.7 MI N OF SH 201 | | |
| Draiget Description: | | | |
| Project Description: HAZARD ELIMINATION & SAFET | ✓ | | |
| | • | | |
| | Amount of Fed | deral Funding Programmed in MPO TIP: | \$ 201,374.27 |
| | Amount of F | ederal Funding Obligated in Fiscal Year: | \$ 201,374.27 |
| | Amount of Fe | ederal runding Obligated in Fiscal Year. | \$ 201,374.27 |
| Amo | ount of Federal Funding Remaining | ng and Available for Subsequent Years: | \$ 0.00 |
| | | | |
| Federal-Aid Project Number: | | | |
| 2020191 | | | |
| | | | |
| CSJ Number: 0398-01-042 | MPO Project ID: | Sponsor: TxDOT | Phase of Work: C |
| 0398-01-042 | | | C |
| Project Name/Facility: | Limits: | | Funding Categories: |
| FM 56 | From: @CR 3350 | | 1, 8 |
| | То:. | | |
| | | | |
| Project Description: | | | |
| INCREASE SUPERELEVATION | | | |
| | Amount of Fed | deral Funding Programmed in MPO TIP: | \$ 1,466,878.88 |
| | | | |
| | Amount of Fe | ederal Funding Obligated in Fiscal Year: | \$ 1,466,878.88 |
| | ount of Federal Funding Remaining | ng and Available for Subsequent Years: | \$ 0.00 |

| Federal-Aid Project Number: 2020934 | | | |
|--|------------------------------------|--------------------------------------|---------------------|
| CSJ Number: | MPO Project ID: | Sponsor: | Phase of Work: |
| 0909-36-164 | | TxDOT | C |
| | | | |
| Project Name/Facility: | Limits: | | Funding Categories: |
| CS | From: DOT #024 487 E | | 8 |
| | To: 25TH STREET TEMPLE,TX RRM | 1P 218.980 | |
| Project Description: | | | |
| | FEDERAL SAFETY PROGRAM (FSP) | | |
| | Amount of Federa | I Funding Programmed in MPO TIP: | \$ 135,009.90 |
| | Amount of Feder | al Funding Obligated in Fiscal Year: | \$ 135,009.90 |
| Amou | unt of Federal Funding Remaining a | nd Available for Subsequent Years: | \$ 0.00 |
| Federal-Aid Project Number: 2022089 |] | | |
| CSJ Number: | MPO Project ID: | Sponsor: | Phase of Work: |
| 0054-06-107 | | TxDOT | С |
| | | | |
| Project Name/Facility: | Limits: | | Funding Categories: |
| US 67 | From: BEAVER STREET | | 1 |
| | To: 0.1 MI. E. OF CR 153 | | |
| Project Description: PREVENTIVE MAINTENANCE | | | |
| | Amount of Federa | I Funding Programmed in MPO TIP: | \$ 4,685,539.40 |
| | Amount of Feder | al Funding Obligated in Fiscal Year: | \$ 4,685,539.40 |
| Amou | unt of Federal Funding Remaining a | nd Available for Subsequent Years: | \$ 0.00 |
| Federal-Aid Project Number: 2B20310 | | | |
| CSJ Number: | MPO Project ID: | Sponsor: | Phase of Work: |
| 0007-04-124 | | TxDOT | С |
| | , | | |
| Project Name/Facility: | Limits: | | Funding Categories: |
| SH 6 | From: AMMERMAN STREET | | 1 |
| | To: SH 112 | | |
| Project Description: PREVENTIVE MAINTENANCE | | | |
| | Amount of Federa | I Funding Programmed in MPO TIP: | \$ 6,049,421.48 |
| | Amount of Feder | al Funding Obligated in Fiscal Year: | \$ 6,049,421.48 |
| Amou | unt of Federal Funding Remaining a | nd Available for Subsequent Years: | \$ 0.00 |

Transit Projects Summary

KILLEEN-TEMPLE METROPOLITAN PLANNING ORGANIZATION FY 2021 Annual Project Listing Transit Projects **General Project Information Project Sponsor** Hill Country Transit District Federal Funding Category 5307 **Federal Costs** \$2,299,879 **MPO Project Information State Costs** 375,133 (reference number, etc) **Other/Local Costs** 84,648 **Apportionment Year** 2021 Total \$2,759,660 **Project Phase** Operations \$2,759,660 **Total Project Cost** Operating activities for HCTD **Brief Project Description** K/CC/HH Trans. Dev. Credits \$0 Amount of Federal obligated in program year 2021: \$2,299,879 FY19 Formula \$375,961/CARES \$1,923,918 **General Project Information Project Sponsor** Hill Country Transit District **Federal Funding Category** 5307 **Federal Costs** \$661,879 **MPO Project Information State Costs** 40,000 (reference number, etc) **Other/Local Costs** 8 2021 \$701,887 **Apportionment Year** Total **Project Phase** Operations **Total Project Cost** \$701,887 **Capital Preventive Maintenance Brief Project Description** for HCTD K/CC/HH Trans. Dev. Credits \$0 Amount of Federal obligated in program year 2021: \$661,879 FY19 \$149,334/CARES \$512,545 **General Project Information Project Sponsor** Hill Country Transit District **Federal Funding Category** 5307 **Federal Costs** \$1,339,931 **MPO Project Information** State Costs 293,109 (reference number, etc) **Other/Local Costs** 55,797 2021 Total **Apportionment Year** \$1,688,837 **Project Phase** Operations **Total Project Cost** \$1,688,837 **Operating Activities for HCTD Brief Project Description** T/B Trans. Dev. Credits \$0 Amount of Federal obligated in program year 2021: \$1,339,931 FY19 & 20 Formula \$293,107/CARES \$1,046,824 **General Project Information Project Sponsor** Hill Country Transit District Federal Funding Category 5307 **Federal Obligated** \$365,966 **MPO Project Information State Costs** 28,000 (reference number, etc) **Other/Local Obligated** 5 2021 **Apportionment Year** Total \$393,971 **Project Phase** Operations **Total Project Cost** \$393,971 **Capital Preventive Maintenance Brief Project Description** for HCTD T/B Trans. Dev. Credits \$0 Amount of Federal obligated in program year 2021: \$365,966 FY19 & 20 Formula \$108,051/CARES \$257,915

| | EEN-TEMPLE METROPOLITAN FY 2021 Annual Pr | | |
|--|---|---|-----------------------|
| | Transit Pro | jects | |
| General Pr | oject Information | | |
| Project Sponsor | Hill Country Transit District | Federal Funding Category | 5339 |
| MPO Project Information (reference number, etc) | | Federal Costs State Costs Other/Local Costs | \$598,087 0 5 |
| Apportionment Year Project Phase | 2021 Purchasing | Total | \$598,092 |
| Brief Project Description | Purchasing partransit buses for HCTD K/CC/HH | Total Project Cost Trans. Dev. Credits | \$598,092 \$89,714 |
| Amount obligated in program year 2021: \$598,087 | | FY16 &17 & 18 Formula \$598,087 | ψ03,7 14 |
| | oject Information | | |
| Project Sponsor | Hill Country Transit District | Federal Funding Category | 5339 |
| MPO Project Information (reference number, etc) | | Federal Costs State Costs Other/Local Costs | \$256,323 0 2 |
| Apportionment Year Project Phase | 2021 Purchasing | Total | \$256,325 |
| Brief Project Description | Purchasing partransit buses for HCTD T/B | Total Project Cost | \$256,325 |
| Amount obligated in program | ı year 2021: \$256,323 | Trans. Dev. Credits FY18 Formula \$256,323 | \$38,450 |

Total Federal Funds Obligated in FY2021 (Transit Projects):

\$5,522,065



_

This page intentionally left blank.

Item 11: FY21 APER



Agenda Item #11

FY21 Annual Project Expenditure Report (APER)

Each Fiscal Year (FY), all MPO's are required to submit to TxDOT an Annual Performance and Expenditure Report (APER) designed to follow each FY's planning budget alongside the approved UPWP, and in addition outlines the accomplishments of that year. The draft APER is submitted to TxDOT for review and then FHWA for final review and approval.

The attached report contains the FY21 Annual Performance Expenditure Report for the KTMPO.

Action Needed: No action needed; for discussion only.



Annual Performance and Expenditure Report

FY 2021

TASK 1.0 ADMINISTRATION / MANAGEMENT

OBJECTIVE:

To ensure that the metropolitan area transportation planning process is a fully cooperative, comprehensive, and continuing activity. This is characterized by a proactive public involvement process, constant monitoring of on-going planning activities, and assurance that all modes of transportation are given consideration as elements of a multi-modal urban transportation system in the overall planning process. This task also ensures the incorporation of previous federal legislation and FAST Act requirements.

SUBTASKS:

1.1. General Administration

Work items under this subtask include reports, correspondence, and documentation of actions for the record, inventory, accounting, and financial management; staff supervision and personnel administration; meetings; consultant contract procurement, management, and oversight; staying abreast of rules and regulations from FWHA, FTA, and TxDOT; and other administrative duties and correspondences, to include the following:

Committee and Board Support: MPO staff will provide administrative support for the TAC, TPPB, Bike and Pedestrian Advisory Committee, and Freight Advisory Committee.

Title VI Civil Rights Evaluation/Environmental Justice: The MPO will continue to follow recent guidance on Title VI and EJ compliance for all projects and procedures and will update the PPP accordingly. The MPO will continue to utilize demographic data related to Title VI/EJ and integrate these tools into project selection for development of the MTP and the TIP. Public hearings will be held in EJ areas at ADA accessible common facilities, during mid-day or early evening hours and will avoid being scheduled near or on significant holidays. The public is encouraged to contact KTMPO for special needs accommodation.

Public Participation Plan: KTMPO will update and monitor the Public Participation Plan to ensure it conforms to federal legislation, along with state and local requirements to include Title VI and Environmental Justice. Revisions will be implemented as needed to improve the effectiveness of the public input process and KTMPO will consider appropriate best practices from other MPOs and public agencies. PPP will also be updated to include a) intercity buses, and b) private providers of transportation.

Public Involvement and Outreach: Staff will offer presentations and materials as requested to the public. Staff will continue to explore public outreach efforts such as surveys and internet-based outreach mechanisms. KTMPO staff will develop and participate in community outreach programs. These community outreach opportunities will

FY 2021 Annual Performance and Expenditure Report - December 20, 2021

2

keep citizens informed about the transportation planning process and provide additional opportunity for public input. Staff will provide "livestreaming" of the policy board meetings. Staff will provide the public with up-to-date transportation related information via email, social media, the KTMPO website, and quarterly newsletters. KTMPO will maintain all functional website information/design through staff and contracted services.

UPWP: MPO staff will coordinate with the TPPB to assess the status of the MPO and the needs of members and plan a budget for the next two-year scope of work. MPO staff will review and amend the UPWP in FYs 2020 & 2021 as needed and will develop the next two-year UPWP in 2021.

<u>Subtask 1.1 Work Performed and Status</u> – KTMPO currently has a staff equivalent to 2.5 FTE's that consists of 1 planner, 1 GIS technical analyst, 1 manager, 1 office manager and a director. KTMPO staff members prepared necessary administrative/financial reports, correspondences, and documentation of the MPO actions. Inventory was completed with all equipment accounted for and documented. Accounting and financial management tasks were handled by both the MPO Staff and members of the Central Texas Council of Governments (CTCOG) Administration Division. Required reports were submitted on time and inquiries were responded to promptly. Staff members were evaluated, and all personnel matters handled properly. Monthly Technical Advisory Committee (TAC) and Transportation Planning Policy Board (TPPB) meetings, in compliance with the Texas Open Meetings Act, were fully prepared for, documented, and advertised. KTMPO did not conduct any Planner Roundtables in FY21 due to the Covid-19 pandemic and significant changes to staffing. KTMPO is still interested in hosting these in the future and will work towards that in FY22.

During FY2021, KTMPO staff held the 2020 MTP Call for Projects and assisted the TAC and TPPB with the subsequent 2020 Reprioritization of the MTP using the updated project scoring criteria and project selection process from FY2020. Staff produced multiple funding scenarios for the 2020 Reprioritization of the MTP to guide the TAC and TPPB in selecting which projects to fund based on the updated project ranking and available funding in Categories 2, 7, and 9.

Staff arranged for presentations to the TAC and TPPB to keep them informed on various issues to include various KTMPO Plan updates (MTP, TIP, UPWP, others) and technical processes that feed into these plans; Federal Performance Measure updates and Target Setting; Texas National Highway System Review; TxDOT project updates; Hill Country Transit District (HCTD) updates; Special Study updates; Transportation Grant updates; High Speed Transportation Studies; and monthly updates on the region's air quality/ozone levels. Staff continued Bike & Pedestrian Advisory Committee meetings, GIS Users Group meetings, and emailed updates to Freight Advisory Group when possible.

1.2.<u>Training</u>

Staff will attend workshops or meetings conducted by FHWA/FTA/TxDOT, the State Transportation Planning Conference, regional KTMPO businesses, Waco/Brownwood Districts, TxDOT meetings and briefings, local MPO efforts, Texas Technical Working Group, meetings of the Texas Association of Metropolitan Planning Organizations (TEMPO), and courses appropriate for increasing staff familiarity and expertise with transportation planning, which includes all modes of transportation.

<u>Subtask 1.2 Work Performed and Status</u> – Staff members attended various workshops, some held virtually due to the Covid-19 pandemic, and participated in free webinars sponsored by TxDOT, FHWA, and National Highway Institute. Topics included comprehensive plan updates, census data, resilience in transportation planning, environmental justice and Title VI, freight planning, performance management, community engagement, public transit, STIP and UTP project alignment, planning and environmental linkages, climate and pavement research, complete streets, livability planning, transportations safety and highway program funding, TxDOT Connect, TxDOT eSTIP, grant management, COMPAT, TDM, Rails to Trails, GIS trainings, and Swagit Technology. Conferences included the American Planning Association-Texas Chapter annual meeting, FHWA Freight Planning Workshop, TxDOT Planning Conferences, TEMPO, TTI, and others similar in nature. Staff attended several environmental quality meetings from the state and within the region in respect to air quality.

1.3.<u>Travel</u>

Staff travel will primarily be utilized for the following tasks: workshops or meetings conducted by FHWA/FTA/TxDOT, the State Transportation Planning Conference, regional KTMPO business, Waco/Brownwood Districts, TxDOT meetings and briefings, local MPO efforts, Texas Technical Working Group, and meetings of the Texas Association of Metropolitan Planning Organizations (TEMPO). The MPO may send representative(s) to the Association of MPOs' (AMPO) national meeting and to other national/state/local meetings where transportation issues and/or workshops/trainings are presented. The KTMPO staff will seek prior approval for "out of state" travel.

<u>Subtask 1.3 Work Performed and Status</u> – Due to the Covid-19 pandemic travel was limited in FY2021, but when able to, staff did attend meetings throughout the KTMPO region and within the State of Texas to participate in the exchange of technical information. This included TEMPO meetings, TxDOT public and informational meetings and hearings, KTMPO public hearings, meetings with local governments and with TxDOT staff, and conferences and workshops listed in the previous section. Staff traveled within the region to attend various community events to promote awareness of transportation-related topics (i.e., air quality, transportation options, etc.).

1.4.<u>Equipment</u>

Equipment needs for the KTMPO may include software and automation maintenance services in order to meet the local transportation planning needs. The automation needs for the KTMPO may include, but are not limited to the following: IT infrastructure, Swagit video streaming, GPS units, congestion monitoring data and equipment, data collection devices, servers, computers, peripherals, furniture, and general office equipment. KTMPO will offer insights on and monitor user performance of regional trails through CenTex Trails application, created and supported by the BPAC Committee. KTMPO staff will obtain all necessary approvals prior to all purchases over \$5,000. KTMPO understands acquisition costs do not only apply to a single item

<u>Subtask 1.4 Work Performed and Status</u> – KTMPO spent \$16,971.49 on equipment during FY2021 to purchase office equipment from Vquest and to pay a portion of costs for upgrades to the KTMPO web map conducted by GIS Inc and ESRI.

1.5. Operating Costs

The MPO will incur costs associated with rental and operation costs. These costs include but are not limited to building expenses, office supplies, copying, printing, equipment rentals, utilities, repairs, and maintenance cost.

<u>Subtask 1.5 Work Performed and Status</u> – KTMPO operating costs included rent, utilities, and administrative functions. Currently all operating costs are direct billed for the actual expenditures of the MPO.

| Funding Source | Amount Budgeted 2021 | Amount Expended 2021 | Balance | % Expended |
|--|-------------------------|-------------------------|--------------|------------|
| Transportation Planning Funds (TPF) | \$494,848.00 | \$292,644.82 | \$202,203.18 | 59.1% |
| Local Funds | \$0.00 | \$0.00 | \$0.00 | \$0.00 |
| FTA | \$0.00 | \$0.00 | \$0.00 | \$0.00 |
| Congestion Mitigation/Air Quality (CMAQ) | NA | NA | NA | NA |
| STP/MM | NA | NA | NA | NA |
| TOTAL | \$494,848.00 | \$292,644.82 | \$202,203.18 | 59.1% |

TASK 1.0 FUNDING SUMMARY

TASK 2.0 DATA DEVELOPMENT AND MAINTENANCE

OBJECTIVE:

Developing and maintaining a good database is essential to determine existing as well as future transportation demand. The purpose of this element is to continue to improve that database, including population, income and housing, crash records, traffic counts, land use and development data, information on special generators, all based upon traffic analysis zones (TAZ), and census block group areas. All data regarding minority and low-income socio-economic groups will be developed and maintained with respect to Title VI requirements

SUBTASKS:

2.1. Database Maintenance

Continue to update the roadway network, land use, and socioeconomic data within the MPO MPA. Maintain databases that include traffic crash locations, traffic counts, roadway network, employment data, housing data, and Title VI / EJ information. In addition, staff will collect and maintain trip data from various resources as needed on strategic locations such as: Ft. Hood, local hospitals, airports, schools, and colleges. KTMPO staff will coordinate planning and data collection efforts with TxDOT and possibly other local entities.

<u>Subtask 2.1 Work Performed and Status</u> – The KTMPO web map experienced several disruptions during FY2019-2020, however, KTMPO technical staff reviewed back-end data to assess transportation databases with all data associated with transportation planning analysis, including, but not limited to: roadway network, bicycle and pedestrian network, congestion management network, transit routes and stops, traffic counts, traffic accidents, employment data, housing data, and environmental justice areas. This database is the source for all required reports and can be directly linked to the spatial data for each project to ensure that updates entered into the database by the administrator are reflected in all associated maps and generated reports. Keeping this database updated is an ongoing activity. The KTMPO web map was migrated over to a new platform, Azure, with the assistance of GIS Inc. during FY2021 and is now fully functioning and available for use. KTMPO technical staff continue to monitor the web map and troubleshoot any issues that arise.

2.2.GIS Development

Maintain GIS as required for planning functions. Assist member governments in GIS training as available. Continue to develop and maintain a comprehensive GIS management program to manage GIS layers more efficiently. MPO staff will continue to gather, enter, verify, and/or update data in GIS coverages as described below.

1. Traffic counts, capacity, speeds, length, and crash data.

- 2. Fort Hood network.
- 3. Land Use at TAZ level: population, employment by category, income, developed vs. undeveloped.
- 4. Maintain digitized maps of TxDOT/county files and KTMPO TransCAD network.
- 5. Continued supply of base data for modeling in coordination with TxDOT.
- 6. Functional classification.
- 7. MTP multi-modal elements relative to routing, mapping, and planning to include and may not be limited to: Hike/bicycle trails, aviation, rail, freight, and transit.
- 8. Census Transportation Planning Package trends and UZA and MPA boundaries.
- 9. Environmental Justice / Title VI data.

<u>Subtask 2.2 Work Performed and Status</u> – This is an ongoing activity. The KTMPO web map experienced several disruptions during FY2019-2020, however, KTMPO technical staff continued to gather, verify, and update all spatial data as required for transportation planning in coordination with TxDOT, city and county staff, and TAC members. The bicycle and pedestrian facilities layer was updated as information became available from various BPAC meetings. The list of MTP projects was also updated following 2020 Call for Projects and subsequent reprioritization. Continued mapping and data support was provided to planning partners. The KTMPO web map was migrated over to a new platform, Azure, with the assistance of GIS Inc. during FY2021 along with all existing data. KTMPO staff continues to update data in the database as necessary.

| Funding Source | Amount Budgeted 2021 | Amount Expended 2021 | Balance | % Expended |
|--|-------------------------|-------------------------|-------------|------------|
| Transportation Planning Funds (TPF) | \$40,148.00 | \$16,234.29 | \$23,913.71 | 40.4% |
| Local Funds | \$0.00 | \$0.00 | \$0.00 | 0.00% |
| FTA | \$0.00 | \$0.00 | \$0.00 | 0.00% |
| Congestion Mitigation/Air Quality (CMAQ) | NA | NA | NA | NA |
| STP/MM | NA | NA | NA | NA |
| TOTAL | \$40,148.00 | \$16,234.29 | \$23,913.71 | 40.4% |

TASK 2.0 FUNDING SUMMARY

TASK 3.0 SHORT RANGE PLANNING

OBJECTIVE:

Conduct short-term planning and potential project implementation within the next fouryear period. Staff will continue coordinating short-term planning endeavors throughout the region and encourage more public participation in the planning process. Provision of a safe, clean, reliable public transportation system within the planning region.

SUBTASKS:

3.1. Transportation Improvement Program

MPO Staff will monitor and revise the FYs 2019-2022 TIP and develop the FYs 2021-2024 TIP. Staff will coordinate this effort by meeting with local and TxDOT officials, organizing meetings, adhering to the KTMPO PPP, and publishing any TIP amendments. MPO staff will ensure that each agency reviews the information within the TIP to maintain the most accurate document possible. MPO staff will evaluate the TIP on the condition and performance of the transportation system in achieving performance targets to address the anticipated effect of the TIP and investment priorities for achieving the performance targets as identified in the MTP.

<u>Subtask 3.1 Work Performed and Status</u>- MPO staff developed, submitted, and resubmitted the FY2021-2024 TIP in accordance with the statewide requirement to demonstrate fiscal constraint. Staff continued to maintain the FY2019-2022 TIP while waiting for final approval of the FY2021-2024 TIP. MPO staff prepared quarterly TIP revisions for the FY2021-2024 TIP and conducted all public outreach activities for this effort in accordance with the Public Participation Plan. In FY2021, work included the processing of three amendments to the FY2021-2024 TIP as noted below:

- <u>Amendment:</u> January 13, 2021, TIP Resubmittal to revise the let date, CSJs, and limits of project 0231-19-003 (W35-01, US 190 Bypass) and remove it from the TIP, revise the let date of project 0320-06-008 (W35-07, NW Loop 363) and remove it from the TIP, revise the limits and cost of project 2502-01-021 (W40-04a1, Loop 121 Phase 1a), and revise the let date, cost estimate, work description, and project name for project 0909-36-169 (B45-03, Belton 13th Avenue Sidewalks).
- <u>Amendment:</u> September 1, 2021, Administrative Amendments to revise the let date for project 0909-36-168 (T40-07a, Temple Outer Loop West – Phase 1) and the project description for projects 0909-36-167 (N40-04, Nolanville City Park Connectivity), 0909-36-168 (T40-07a, Temple Outer Loop West – Phase 1), 0909-36-180 (D45-02, Troy Mays Middle School Safe Routes to School), and 0909-36-169 (B45-03, Belton 13th Avenue Sidewalks).
- <u>Amendment:</u> September 22, 2021, TIP Amendment to remove projects 0231-02-062 (C30-03b, Business US 190 Phase 1), 0231-03-152 (W45-01, IH-14 Advanced Traffic Management System), and 0909-36-163 (B40-05, Belton Hike and Bike Trail Extension South) from the FY21-24 TIP and add projects 0320-01-079 (T45-18, SH

95 Turn Lanes), 0909-36-184 (N40-03, Old Nolanville Rd Bridge), 0909-36-186 (D45-01, W Main St/Luther Curtis Rd), 0909-36-171 (H30-05b, Warriors Path Phase 2), 0909-36-183 (S45-01, Royal Street Improvements), 0909-36-185 (K45-03, W Rancier Ave Sidewalks), 0909-36-173 (T40-13a, Georgetown Railroad Trail Phase 1), and 2057-01-012 (N40-05, FM 439 Spur Connectivity) to the FY21-24 TIP.

3.2 Regional Planning Project

KTMPO will participate in regionally coordinated transportation planning to support the public transportation/human services plan required by HB 3588, enacted by the 78th Legislature in 2003, amending Chapter 461, Subtitle K, Title 6 of the Texas Transportation Code entitled "*Statewide Coordination of Public Transportation*"; Executive Order 13330 (*Human Service Transportation Coordination*) signed on February 26, 2004, and SAFETEA-LU signed on August 10, 2005, both by former President George W. Bush; and adopt any subsequent changes as the legislature deems appropriate.

This may include sharing data, preparing maps, attending, or sponsoring workshops, conferences, training sessions, meetings, and providing general transportation planning expertise to the effort. The MPO will also consult with agencies and officials responsible for other planning activities within the metropolitan planning area that are affected by transportation including: a) tourism; and b) natural disaster risk reduction and resiliency.

<u>Subtask 3.2 Work Performed and Status</u> – This is an ongoing activity. KTMPO staff members continued public involvement, outreach, and education efforts throughout the fiscal year. MPO information was posted on the website and also distributed via email or at meetings. The website was regularly updated with public calendar dates, informational pages, recent event information, pictures, maps, meeting documents, educational material for KTMPO members, and all KTMPO planning documents. The MPO continued to attend transportation public meetings and provided informational handouts and maps to the public at that time. KTMPO continues to maintain a Facebook account to inform the public via social media.

3.3 Hill Country Transit District – Temple UZA - Planning

KTMPO will provide planning services as requested to Hill Country Transit District in support of the HCTD planning efforts.

HCTD will use FTA Section 5307 funds to administer the grant in accordance with FTA guidelines to perform the following duties:

- Comprehensive planning activities relating to the continued provision of fixed route and complementary paratransit service;
- Review of routes, bus stops, shelter locations, and major transfer points;
- Review of marketing/advertising program;

- Coordination of transportation services;
- Safety and security planning;
- Participation in regional planning efforts;
- Review of air quality issues and use of alternate fueled vehicles;
- Application of software programs for planning and scheduling routes and trips for Fixed Route Service and American's with Disabilities Act (ADA) Complementary Paratransit Service;
- On-going financial planning and analysis; and,
- Other allowable activities directly related to implementation of fixed route and complementary ADA para-transit services.

<u>Subtask 3.3 Work Performed and Status:</u> Hill Country Transit District utilized FTA 5307 funds for a variety of planning activities in the Temple urbanized area (UZA) during FY2021. HCTD provided urban fixed route service, ADA complementary paratransit service, and rural transit service. HCTD successfully continued its efforts to coordinate with various Health and Human Service agencies and to provide transit services through State service contracts. HCTD also continued to work with other organizations such as the Regional Transportation Advisory Group (RTAG) to help identify unmet transit needs. HCTD also worked diligently to monitor the needs of the region and to constantly monitor routes, schedules, and facilities to meet those needs. Planning efforts were coordinated with counties and cities in the region to enable financial planning and preparation for areas undergoing or projected for development.

HCTD worked closely with each city in the Temple UZA to jointly address the role of the regional public transit system as it relates to the development of new housing and retail space as well as ensure these areas are considered in terms of route service and transit amenities. Representatives from HCTD served on and regularly attended meetings of the Technical Advisory Committee and the Transportation Planning Policy Board of the KTMPO to stay involved and informed regarding regional transportation issues and projects. HCTD relies on the Regionally Coordinated Transportation Plan as a means of monitoring performance and accomplishment of specific goals and objectives to ensure public transportation efforts are coordinated throughout the region.

HCTD strives to stay "technologically in tune" through the use and development of a variety of software programs for planning and scheduling routes and trips for fixed route and paratransit; to allow passengers easy trip planning options through Google's mapping services; to plan for and ensure adherence to scheduled preventive maintenance programs for the transit fleet; and to purchase and track parts for the fleet. HCTD has planned for quality control measures and relies on Ultra Low Sulfur Diesel (ULSD) fuel to meet alternate fuel requirements for the transit fleet. These and related programs enable HCTD to operate the regional transit system with greater efficiency and effectiveness, making use of the transit system more attractive to the region's residents and visitors. HCTD constantly monitors and promotes ridership growth as a means of controlling traffic, congestion, and emissions on the region's major roadways.

HCTD strives to operate a safe service for its passengers and employees. Accidents are monitored and reviewed by an Accident Review Committee. In addition, HCTD has implemented a Public Transportation Agency Safety Plan (PTASP). In coordination with the FTA and TxDOT, HCTD designed the PTASP so that all safety-related incidents, near-misses, and safety-concerns are brought to HCTD's Safety and Mitigation (SAM) Committee where these risks are assessed and modified in a manner that minimizes the risk of injury to passengers as well as employees.

HCTD monitored marketing and advertising opportunities and used newcomer guides, participation in local job-fairs and community programs, participation in senior expositions, publication of route maps, and an up-to-date web site in efforts to properly promote the transit system. Such efforts to promote the system enhance ridership growth in the region, thereby helping to reduce traffic congestion and exhaust emissions. HCTD continued to implement an improved information program through which fixed-route and schedule information is provided online as well as at each fixed-route bus stop, on the individual buses, and on printed route maps.

3.4 Hill Country Transit District – Killeen UZA – Planning

KTMPO will provide planning services as requested to Hill Country Transit District in support of the HCTD planning efforts.

HCTD will use FTA Section 5307 funds to administer the grant in accordance with FTA guidelines to perform the following duties:

- Comprehensive planning activities relating to the continued provision of fixed route and complementary ADA para-transit service for the cities of Copperas Cove, Killeen, and Harker Heights;
- Review of routes, bus stops, shelter locations, and major transfer points;
- Review of marketing/advertising program;
- Coordination of transportation services;
- Safety and security planning;
- Participation in regional planning efforts;
- Congestion management planning, which affects traffic patterns on US 190;
- Review of air quality issues and use of alternative fueled vehicles;
- On-going financial planning and analysis; and,
 Other allowable activities directly related to refining and even

Other allowable activities directly related to refining and expanding current fixed route and complementary ADA paratransit services.

<u>Subtask 3.4 Work Performed and Status:</u> Hill Country Transit District utilized FTA 5307 funds for a variety of planning activities in the Killeen urbanized area (UZA) during FY2021. HCTD provided urban fixed route service, ADA complementary paratransit service, and rural transit service. HCTD successfully continued its efforts to coordinate with various Health and Human Service agencies and to provide transit services

through State service contracts. HCTD also continued to work with other organizations such as the Regional Transportation Advisory Group (RTAG) to help identify unmet transit needs. HCTD also worked diligently to monitor the needs of the region and to constantly monitor routes, schedules, and facilities to meet those needs. Planning efforts were coordinated with counties and cities in the region to enable financial planning and preparation for areas undergoing or projected for development.

HCTD worked closely with each city in the Killeen UZA to jointly address the role of the regional public transit system as it relates to the development of new housing and retail space as well as ensure these areas are considered in terms of route service and transit amenities. Representatives from HCTD served on and regularly attended meetings of the Technical Advisory Committee and the Transportation Planning Policy Board of the KTMPO to stay involved and informed regarding regional transportation issues and projects. HCTD relies on the Regionally Coordinated Transportation Plan as a means of monitoring performance and accomplishment of specific goals and objectives to ensure public transportation efforts are coordinated throughout the region.

HCTD strives to stay "technologically in tune" through the use and development of a variety of software programs for planning and scheduling routes and trips for fixed route and paratransit; to allow passengers easy trip planning options through Google's mapping services; to plan for and ensure adherence to scheduled preventive maintenance programs for the transit fleet; and to purchase and track parts for the fleet. HCTD has planned for quality control measures and relies on Ultra Low Sulfur Diesel (ULSD) fuel to meet alternate fuel requirements for the transit fleet. These and related programs enable HCTD to operate the regional transit system with greater efficiency and effectiveness, making use of the transit system more attractive to the region's residents and visitors. HCTD constantly monitors and promotes ridership growth as a means of controlling traffic, congestion, and emissions on the region's major roadways.

HCTD strives to operate a safe service for its passengers and employees. Accidents are monitored and reviewed by an Accident Review Committee. In addition, HCTD has implemented a Public Transportation Agency Safety Plan (PTASP). In coordination with the FTA and TxDOT, HCTD designed the PTASP so that all safety-related incidents, near-misses, and safety-concerns are brought to HCTD's Safety and Mitigation (SAM) Committee where these risks are assessed and modified in a manner that minimizes the risk of injury to passengers as well as employees.

HCTD monitored marketing and advertising opportunities and used newcomer guides, participation in local job-fairs and community programs, participation in senior expositions, publication of route maps, and an up-to-date web site in efforts to properly promote the transit system. Such efforts to promote the system enhance ridership growth in the region, thereby helping to reduce traffic congestion and exhaust emissions. HCTD continued to implement an improved information program through which fixed-route and schedule information is provided online as well as at each fixed-route bus stop, on the individual buses, and on printed route maps.

| Funding Source | Amount Budgeted 2021 | Amount Expended 2021 | Balance | % Expended |
|--|-------------------------|-------------------------|-------------|------------|
| Transportation Planning Funds (TPF) | \$57,911.00 | \$20,268.64 | \$37,642.36 | 35.0% |
| Local Funds | \$29,444.00 | \$6,271.00 | \$23,173.00 | 21.3% |
| FTA (5307) | \$21,906.00 | \$27,731.00 | -\$5,825.00 | 126.6% |
| Congestion Mitigation/Air Quality (CMAQ) | NA | NA | NA | NA |
| STP/MM | NA | NA | NA | NA |
| TOTAL | \$109,261.00 | \$54,270.64 | \$54,990.36 | 49.7% |

TASK 3.0 FUNDING SUMMARY

TASK 4.0 METROPOLITAN TRANSPORTATION PLAN

OBJECTIVE:

The current MTP is a 5 year plan and was approved by the TPPB in May 2019. A MTP must address at least a 20-year planning period to include both long and short-range strategies that will lead to the development of an integrated intermodal metropolitan transportation system (23 CFR 450-322). The 2045 MTP will be continually reviewed and revised as needed. The 2050 MTP must be adopted by the TPPB by May 2024 unless KTMPO is designated as a non-attainment region prior to that date. Non-attainment MTP planning requires a 4-year update.

SUBTASKS:

4.1 Mobility 2045 Metropolitan Transportation Plan Implementation

The MPO staff, with the assistance of consultants as needed, will monitor the implementation of the MTP to evaluate the impact of changes that may occur in planning policy, project priority, available funding, and federal legislation. MPO staff will submit to the TAC and the TPPB any changes that impact projects or available funding. This subtask includes the following:

Planning and Environmental Linkages: KTMPO will promote planning and environmental linkages by attending relevant workshops and providing information to the TAC/TPPB membership. MPO staff will coordinate with appropriate TxDOT staff to implement and support measures including development of purpose and need statements when projects are submitted and coordination with other agencies to identify environmental issues. The MPO will consult with agencies and officials responsible for other planning activities within the metropolitan planning area that are affected by transportation including: a) tourism; and b) natural disaster risk reduction and resiliency. The MPO will incorporate two new planning factors: a) improve the resiliency and reliability of the transportation system and reduce or mitigate storm water impacts of surface transportation; b) enhance travel and tourism. The MPO will include consideration of intercity busses.

KTMPO will continue to comply with House Bill (HB) 20 and coordinate with TxDOT district representatives to develop a 10-Year Plan utilizing the current TIP and the next 6 years of projects based upon project prioritization, readiness, and funding availability.

Air Quality: KTMPO will continue to review data from the ozone monitor at Skylark Field in Killeen and West Temple Park in Temple; support proactive programs, such as Ozone Advance; and educate the public in reducing ozone levels. Updated information will be provided to the TAC and TPPB as needed to determine appropriate policies and actions for our region.

16

TDM/Project Selection: KTMPO will use the travel demand model to evaluate transportation projects. Consultants may be utilized to further develop and enhance the model as described in Subtask 5.1

Performance Measures/Targets: KTMPO will continue development of and will include description of performance measures/targets in accordance with federal and state requirements. The MPO will be involved in discussions with FHWA, FTA, and TxDOT in the development of performance measures/targets. The MPO will initiate review of specific data needs that are applicable to the established performance measures/targets. MPO staff will evaluate the MTP on the condition and performance of the transportation system in achieving performance targets and progress toward achieving performance targets and prepare a system evaluation report. The MPO will develop a MOU/MOA (or similar document) to address written provision for cooperatively developing and sharing information related to transportation performance data; selection of performance targets; reporting of performance targets; reporting and tracking progress. The MPO staff will assess the capital investment and other strategies to preserve the existing and future transportation system and reduce the vulnerability of the existing transportation infrastructure to natural disasters. Consultants may be utilized as described in Subtask 5.3.

<u>Subtask 4.1 Work Performed and Status</u> – In FY2021, Staff assessed for planning and environmental linkages in respect to tourism, natural disaster risk reduction and resiliency, transportation system reliability, and public transit. Staff reviewed ozone data from local monitoring stations in Killeen and Temple, attended local sustainability planning meetings, educated the public in reducing ozone levels and updated the TAC and TPPB on monthly ozone readings. The KTMPO TDM network was updated in FY2021 to reflect the 2020 Call for Projects and subsequent MTP Reprioritization effort. Staff continued to monitor performance measures targets and complied with the coordination and adoption of planning targets for the MPO region as required by Federal Rule.

In FY2021, work included the processing of four amendments to the 2045 MTP as noted below:

- <u>Amendment:</u> January 13, 2021, MTP Amendment to revise the let date, CSJs, and limits of project 0231-19-003 (W35-01, US 190 Bypass), revise the let date of project 0320-06-008 (W35-07, NW Loop 363), revise the limits and cost of project 2502-01-021 (W40-04a1, Loop 121 Phase 1a), and revise the let date, cost estimate, work description, and project name for project 0909-36-169 (B45-03, Belton 13th Avenue Sidewalks).
- <u>Amendment</u>: April 21, 2021, MTP Amendment to revise the CSJs for projects 0184-02-056 (W25-02, SH 36), 0836-03-069 (W35-04, FM 439), and 3409-01-007 (H45-03, FM 3481 [Stillhouse Hollow Lake Rd] Phase 1).
- <u>Amendment:</u> July 21, 2021, MTP Amendment to revise the let date for 0909-36-168 (T40-07a, Temple Outer Loop West Phase 1).

<u>Amendment:</u> September 22, 2021, MTP Amendment to add projects 0320-01-079 (T45-18, SH 95 Turn Lanes), 0909-36-184 (N40-03, Old Nolanville Rd Bridge), 0909-36-186 (D45-01, W Main St/Luther Curtis Rd), 0909-36-171 (H30-05b, Warriors Path Phase 2), 0909-36-183 (S45-01, Royal Street Improvements), 0909-36-185 (K45-03, W Rancier Ave Sidewalks), 0909-36-173 (T40-13a, Georgetown Railroad Trail Phase 1), and 2057-01-012 (N40-05, FM 439 Spur Connectivity) to the 2045 MTP, remove projects 0231-02-062 (C30-03b, Business US 190 Phase 1), 0231-03-152 (W45-01, IH-14 Advanced Traffic Management System), and 0909-36-163 (B40-05, Belton Hike and Bike Trail Extension South) from the 2045 MTP, and revise the project descriptions for projects 0909-36-167 (N40-04, Nolanville City Park Connectivity), 0909-36-138 (T40-07a, Temple Outer Loop West – Phase 1), 0909-36-180 (D45-02, Troy Mays Middle School Safe Routes to School), and 0909-36-169 (B45-03, Belton 13th Avenue Sidewalks).

4.2 Congestion Management Process (Internal)

CMP: KTMPO will track and report performance on the CMP network and assess progress made towards congestion reduction. The CMP will be updated as needed. Consultants may be utilized as described in Subtask 5.2.

<u>Subtask 4.2 Work Performed and Status</u> – Staff continue to work with representatives from the Texas Transportation Institute (TTI) to monitor and maintain the KTMPO network in TTI's COMPAT tool for performance tracking and analysis purposes. Staff also worked with a consultant to conduct a refresh of the CMP most congested list which was utilized for the 2020 Reprioritization of the MTP and incorporated into the current 2045 MTP.

72

| Funding Source | Amount Budgeted 2021 | Amount Expended 2021 | Balance | % Expended | | |
|--|-------------------------|-------------------------|--------------|------------|--|--|
| Transportation Planning Funds (TPF) | \$167,052.00 | \$58,518.45 | \$108,533.55 | 35.0% | | |
| Local Funds | \$0.00 | \$0.00 | \$0.00 | \$0.00 | | |
| FTA | \$0.00 \$0.00 | | \$0.00 | \$0.00 | | |
| Congestion Mitigation/Air Quality (CMAQ) | NA | NA | NA | NA | | |
| STP/MM | NA | NA | NA | NA | | |
| TOTAL | \$167,052.00 | \$58,518.45 | \$108,533.55 | 35.0% | | |

TASK 4.0 FUNDING SUMMARY

TASK 5.0 SPECIAL STUDIES

OBJECTIVE:

To provide a format for the inclusion of a variety of topics necessary to complete the goals and objectives set forth in the MTP and other unique transportation topics which demand special attention and are beyond the scope of the other regularly programmed activities and tasks. This task includes subtasks that may not be worked on continuously or that may not be completed in two years. Several study needs that could have an impact on regional planning have been discussed with the KTMPO partners. Funds have been reserved for miscellaneous studies. The TAC and TPPB will determine which studies to fund during FY2020 and 2021. Staff will publish relevant study deliverables (final reports, technical memos, white papers, etc.) to the "Special Studies" page on the KTMPO website (Link).

SUBTASKS:

5.1 Travel Demand Model

KTMPO may use consultants as needed to further enhance and develop the model and assist in running the TDM to evaluate projects.

<u>Subtask 5.1 Work Performed and Status</u> – The TDM Network was updated in FY21 to account for the 2020 Call for Projects and subsequent 2020 Reprioritization of the MTP.

5.2 Congestion Management Process

KTMPO may use consultants as needed to assist in tracking and reporting performance on the CMP network, assessing progress made towards congestion reduction, and updating the CMP as needed.

<u>Subtask 5.2 Work Performed and Status</u> – During FY2021, KTMPO staff completed work with a consultant to reprioritize CMP network segments in the KTMPO CMP. This work included an updated CMP network and reprioritization of CMP network segments. KTMPO staff with the assistance of the consultant recalculated congestion performance for each CMP segment and re-prioritized the CMP segments. KTMPO staff developed an updated Final Prioritized List of Congestion Hotspots for Highways and Arterials and amended the CMP accordingly.

5.3 Performance Measures/Targets

KTMPO may use consultants as needed to assist in developing performance measures/targets in accordance with federal and state requirements.

20

<u>Subtask 5.3 Work Performed and Status</u> – Consultants were not utilized for this effort during FY21.

5.4 FAST Act Performance Measures Study

KTMPO will be conducting a performance measures study in response to the Fixing America's Surface Transportation (FAST) Act requirements. This study plans to identify performance measures and metrics, evaluation of related performance criteria and weighting in project prioritization process, and scenario testing to optimize project prioritization outcomes using existing data sources.

<u>Subtask 5.4 Work Performed and Status</u> – Consultants were not utilized for this effort during FY2021. Work for this study was completed in FY2020.

5.5 Vulnerability & Resiliency Study

KTMPO will be conducting a Vulnerability & Resiliency Study to outline vulnerable roadways and to highlight improvements to the system. This task may include an assessment of current transportation systems vulnerability to major transportation incidents or weather-related hazards, the existence of alternative routes, ability to recover, and the operational capacity for emergency response and incident management/clearance.

<u>Subtask 5.5 Work Performed and Status</u> – Consultants were not utilized for this effort during FY2021. Work for this study was completed in FY2020.

5.6 Evaluation of 2045 MTP Projects

KTMPO will be conducting an evaluation of 2045 MTP Projects. This process will include whether current transportation projects address the needs of the region and to determine if improvements to current projects are needed before a future project call.

<u>Subtask 5.6 Work Performed and Status</u> – Consultants were not utilized for this effort during FY2021. Work for this study was completed in FY2020.

5.7 Future Growth Scenario Plan

KTMPO will be developing a Future Growth Scenario Plan. This plan will develop different growth scenarios based and will highlight alternative transportation networks based on the various growth scenarios.

<u>Subtask 5.7 Work Performed and Status</u> – Consultants were not utilized for this effort during FY2021. Work for this study was completed in FY2020.

21

5.8 EJ Analysis of Transportation Projects Study

KTMPO will be conducting an Environmental Justice (EJ) Analysis of Transportation Projects Study to analyze the impacts of current and future projects on EJ Areas in the KTMPO region. This task will include recommendations for how KTMPO can better pursue environmental justice in the region and the development of analysis tools to quantitatively assess the impacts of future projects on EJ areas.

<u>Subtask 5.8 Work Performed and Status</u> – During FY2021 KTMPO staff completed work with a consultant to evaluate the impacts of KTMPO projects on Environmental Justice areas. The consultant finished their analysis of KTMPO's updated EJ areas and provided recommendations for how KTMPO can better pursues environmental justice in the region. Final study deliverables can be found <u>here</u>.

5.9 Regional Freight Parking Study

KTMPO will be conducting a Regional Freight Parking Study to evaluate the current state of freight transportation and parking in the region. This task will identify current deficiencies in the freight system and will provide recommendations for how to improve those deficiencies.

<u>Subtask 5.9 Work Performed and Status</u> – During FY21 KTMPO staff completed work with a consultant to assess freight transportation and parking in the region and provide recommendations for how to adequately provide for their needs. This task included the evaluation of current freight parking supply and demand; assessment of optimum freight parking supply in the region; identification of transportation system deficiencies for freight; recommendations for improved, safe freight parking facilities; and recommended ordinances or policies for cities. The consultant drafted a final report containing the relevant analyses, conclusions, and recommendations from the study for KTMPO. Final study deliverables can be found <u>here</u>.

5.10 Evaluation of Past MTP Projects Study

KTMPO will be conducting an Evaluation of Past MTP Projects Study to review completed MTP projects from the past 5-10 years and assess how those projects have performed. This task will provide recommendations for what changes are needed in the planning process to better accomplish meeting FAST Act performance targets.

<u>Subtask 5.10 Work Performed and Status</u> – During FY2021 KTMPO staff completed work with a consultant to analyze how effective KTMPO has been towards achieving the region's mobility goals. This task reviewed all MTP projects let in the past 10 years to

evaluate whether or not they have been successful in meeting KTMPO's adopted performance planning measures. Final study deliverables can be found <u>here</u>.

5.11 MTP Project Scoring

KTMPO will use consultants to assist in conducting objective scoring of projects for the 2020 Reprioritization of the 2045 MTP.

<u>Subtask 5.11 Work Performed and Status</u> – During FY2021 KTMPO staff completed work with a consultant to conduct the objective scoring of projects submitted for the 2020 Reprioritization of the 2045 MTP. The consultant utilized KTMPO's project scoring criteria, project selection process, TDM, Regional Vulnerability Reference Framework (RVRF), various state and federal data sources, TAC subjective scores, and other ancillary data to complete a comprehensive scoring for each project. The consultant packaged the final scores in a spreadsheet for KTMPO staff use in the reprioritization and funding process.

| Funding Source | Amount Budgeted 2021 | Amount Expended 2021 | Balance | % Expended | | |
|--|-------------------------|-------------------------|--------------|------------|--|--|
| Transportation Planning Funds (TPF) | \$302,500.00 | \$145,269.07 | \$157,230.93 | 48.0% | | |
| Local Funds | \$0.00 | \$0.00 | \$0.00 | 0.00% | | |
| FTA | \$0.00 | \$0.00 | \$0.00 | 0.00% | | |
| Congestion Mitigation/Air Quality (CMAQ) | NA | NA | NA | NA | | |
| STP/MM | NA | NA | NA | NA | | |
| TOTAL | \$302,500.00 | \$145,269.07 | \$157,230.93 | 48.0% | | |

TASK 5.0 FUNDING SUMMARY

BUDGET SUMMARY

TOTAL TRANSPORTATION PLANNING FUNDS (PL 112 & FTA 5303) BUDGETED AND EXPENDED FOR FY 2021

| UPWP Task | Description | Amount Budgeted 2021 | Amount Expended 2021 | Balance | % Expended |
|--------------|-------------------------------------|-------------------------|-------------------------|--------------|------------|
| 1 | Administration- Management | \$494,848.00 | \$292,644.82 | \$202,203.18 | 59.1% |
| 2 | Data Development and Maintenance | \$40,148.00 | \$16,234.29 | \$23,913.71 | 40.4% |
| 3 | Short Range Planning | \$57,911.00 | \$20,268.64 | \$37,642.36 | 35.0% |
| 4 | Metropolitan Transportation Plan | \$167,052.00 | \$58,518.45 | \$108,533.55 | 35.0% |
| 5 | Special Studies | \$302,500.00 | \$145,269.07 | \$157,230.93 | 48.0% |
| TOTAL | | \$1,062,459.00 | \$532,935.27 | \$529,523.73 | 50.2% |

Notes: TPF Funds were authorized to, and expended by, KTMPO.

TOTAL FTA (SECTION 5307) BUDGETED AND EXPENDED FOR FY 2021

| UPWP Task | Description | Amount Budgeted 2021 | Amount Expended 2021 | Balance | % Expended |
|--------------|-------------------------------------|----------------------|----------------------|-------------|------------|
| 1 | Administration- Management | \$0.00 | \$0.00 | \$0.00 | - |
| 2 | Data Development and Maintenance | \$0.00 | \$0.00 | \$0.00 | - |
| 3 | Short Range Planning | \$21,906.00 | \$27,731.00 | -\$5,825.00 | 126.6% |
| 4 | Metropolitan Transportation Plan | \$0.00 | \$0.00 | \$0.00 | - |
| 5 | Special Studies | \$0.00 | \$0.00 | \$0.00 | - |
| TOTAL | | \$21,906.00 | \$27,731.00 | -\$5,825.00 | 126.6% |

Notes: FTA 5307 Funds were authorized to, and expended by, Hill Country Transit District.

79

| UPWP Task | Description | Amount Budgeted 2021 | Amount Expended 2021 | Balance | % Expended |
|--------------|-------------------------------------|-------------------------|-------------------------|-------------|------------|
| 1 | Administration- Management | \$0.00 | \$0.00 | \$0.00 | - |
| 2 | Data Development and Maintenance | \$0.00 | \$0.00 | \$0.00 | - |
| 3 | Short Range Planning | \$29,444.00 | \$6,271.00 | \$23,173.00 | 21.3% |
| 4 | Metropolitan Transportation Plan | \$0.00 | \$0.00 | \$0.00 | - |
| 5 | Special Studies | \$0.00 | \$0.00 | \$0.00 | - |
| TOTAL | | \$29,444.00 | \$6,271.00 | \$23,173.00 | 21.3% |

TOTAL LOCAL FUNDS BUDGETED AND EXPENDED FOR FY 2021

Notes: Local Funds were authorized to, and expended by, Hill Country Transit District.

TOTAL FUNDS (All Sources of Funding) BUDGETED AND EXPENDED FOR FY 2021

| UPWP Task | Description | Amount Budgeted 2021 | Amount Expended 2021 | Balance | % Expended |
|--------------|-------------------------------------|-------------------------|-------------------------|--------------|------------|
| 1 | Administration- Management | \$494,848.00 | \$292,644.82 | \$202,203.18 | 59.1% |
| 2 | Data Development and Maintenance | \$40,148.00 | \$16,234.29 | \$23,913.71 | 40.4% |
| 3 | Short Range Planning | \$109,261.00 | \$54,270.64 | \$54,990.36 | 49.7% |
| 4 | Metropolitan Transportation Plan | \$167,052.00 | \$58,518.45 | \$108,533.55 | 35.0% |
| 5 | Special Studies | \$302,500.00 | \$145,269.07 | \$157,230.93 | 48.0% |
| TOTAL | | \$1,113,809.00 | \$566,937.27 | \$546,871.73 | 50.9% |

80

Item 12: Public Input



_ _ _ _ _ _ _

Agenda Item #12

Public Input Received

KTMPO has been collecting public comments received online, via emails, public hearings, meetings, social media accounts, web maps and other forms of communication. Staff bring these to the TAC and TPPB on a regular basis to ensure the MPO boards are aware of public concerns and have the opportunity to respond accordingly. Public input received through the previous month is included in meeting packet.

Action Needed: No action needed; for discussion only.

| KILLEEN-TEMPLE metropolitan planning organization | | | | | | | | | | | |
|--|-------------------------|---|--|---|--|--|--|--|--|--|--|
| KTMPO Public Comments | | | | | | | | | | | |
| | | FY22 | | | | | | | | | |
| Name | Means of Public Comment | Public Comment | Date Comment Wa Presented to TAC | s Public Comment Topic Jurisdiction | | | | | | | |
| | | | | | | | | | | | |
| | | | | | | | | | | | |
| | | | | | | | | | | | |
| | | | | | | | | | | | |
| | | | | | | | | | | | |
| | | | | | | | | | | | |
| | | | | | | | | | | | |
| | Name | Name Means of Public Comment Image: Image of the second | metropolitan planning organization KTMPO Public Commo FY22 | metropolitan planning organization KTMPO Public Comments FY22 Name Means of Public Comment Date Comment Wa | | | | | | | |



_

This page intentionally left blank.

Grant Opportunities

• RAISE Grant Program:

Deadline April 14, 2022

Department of Transportation (DOT):

USDOT issued an original NOFO for the RAISE grant program on January 14, 2022. The Department intends to amend the NOFO to provide additional details by January 30, 2022. As with previous rounds of funding, funds for the FY22 RAISE program will be awarded on a competitive basis to projects with a significant local or regional impact. Additional information on past funding rounds and projects can be found at the link below. Estimated Funding Available: \$1,500,000,000 Award Ceiling: \$25,000,000 Award Floor: \$1,000,000 Click Here for more information!

Websites:

Grants.Gov: https://www.grants.gov/

TxDOT: https://www.txdot.gov/government/funding.html

USDOT: <u>https://www.transportation.gov/grants</u>

FTA: <u>https://www.transit.dot.gov/funding/grants/grant-programs</u>

TERP: <u>https://www.tceq.texas.gov/airquality/terp</u>

KTMPO Contacts, Acronyms, and Terms



Chair:

Mayor Spencer H. Smith City of Harker Heights 305 Miller's Crossing, Harker Heights, TX 76548 Phone: (254) 953-5600 <u>shsmith@harkerheights.gov</u> Alternate: David Mitchell, Kristina Ramirez

Vice Chair: Judge Roger Miller Coryell County Main Street Annex 800 E. Main Street, Suite A Gatesville, TX 76528 Phone: (254) 865-5911, ext. 2222 countyjudge@coryellcounty.org

Alternate:

Councilmember David Leigh City of Belton 333 Water Street, Belton, TX 76513 Phone: (254) 933-1000 dkleigh@beltontexas.gov Alternate: Sam Listi, Bob Van Til

Mayor Dan Yancey

City of Copperas Cove PO Drawer 1449; 914 S. Main St., Ste. C Copperas Cove, TX 76522 Phone: (254) 547-4221 <u>dyancey@copperascovetx.gov</u> Alternate: Ryan Haverlah, Bobby Lewis

Mayor Jose Segarra City of Killeen 101 N. College Street Killeen, Texas 76540 Phone: (254) 290-0548

mayor@killeentexas.gov Alternate: Kent Cagle, Danielle Singh

Councilmember Ken Wilkerson City of Killeen 101 N. College Street Killeen, TX 76540 Phone: (254) 290-0052 kwilkerson@killeentexas.gov Alternate: Updated January 13, 2022

POLICY BOARD

Councilmember Debbie Nash-King

City of Killeen 101 N. College Street Killeen, TX 76540 Phone: (254) 290-4510 <u>dnash-king@killeentexas.gov</u> Alternate: Jimmy Towers

Mayor Tim Davis

City of Temple 2 North Main #103, Temple TX 76501 Phone: (254) 298-5301 Fax: (254) 298-5637

tdavis@templetx.gov

Alternate: Brynn Myers, Lynn Barrett, Brian Chandler, Jason Deckman, Erin Smith, David Olson

Councilmember Susan Long

City of Temple 2 North Main St., STE 103 Temple, TX 76501 Phone: (254) 774-5700

susan.long@templetx.gov Alternate: Erin Smith, Brynn Myers, Jason Deckman, David Olson, Lynn Barrett, Brian Chandler

Judge David Blackburn Bell County Historic Courthouse 101 E. Central Avenue Belton, Texas 76513 Phone: (254) 933-5105 David.blackburn@bellcounty.texas.gov Alternate: Bobby Whitson

Anthony Woolstrum Bell County Precinct 312 Chair PO Box 40 Round Rock, Texas 78680 Phone: (512) 964-9221 anthony@woolstrum.com Alternate:



POLICY BOARD

Commissioner Bobby Carroll

Lampasas County 409 S Pecan St. Ste 207 Lampasas, TX 76550 Phone: (512) 734-1860 bobbycarroll49@yahoo.com Alternate: David Williams

Darrell Burtner

Director of Urban Operations, Hill Country Transit District 4515 W US 190, Belton, TX 76513 Phone: (254) 933-3700 <u>dburtner@takethehop.com</u> Alternate: Derek Czapnik

Stan Swiatek, P.E. District Engineer, TxDOT Waco 100 S. Loop Drive Waco, TX 76704 Phone: (254) 867-2700 Stan.swiatek@txdot.gov Alternate: Victor Goebel, Brenton Lane

Elias Rmeili, P.E. TxDOT Brownwood District Engineer 2495 Hwy 183 North Brownwood, TX 76802 Phone: (325) 643-0411 <u>elias.rmeili@txdot.gov</u> Alternate: Jason Scantling

NON VOTING MEMBERS

Brian Dosa Ft. Hood Public Works Director Building 4612 Fort Hood, TX 76544 Phone: (254) 287-2113

brian.l.dosa.civ@army.mil Alternate: Kristina Manning

Justin P. Morgan

Federal Highway Administration, Texas Division 300 East 8th Street, Rm 826 Austin, Texas 78701 (512) 536-5943 Justin.morgan@dot.gov



Bob van Til

Belton Planning Director 333 Water St., Belton, TX 76513 Phone: (254) 933-5813 <u>bvantil@beltontexas.gov</u> Alternate: Sam Listi

Robert Lewis Copperas Cove Planning Director P.O. Drawer 1449 Copperas Cove, TX 76522 Phone: (254) 547-4221 rlewis@copperascovetx.gov Alternate: Ryan Haverlah

Kristina Ramirez Harker Heights Planning Director 305 Miller's Crossing Harker Heights, TX 76548 Phone: (254) 953-5663 kramirez@harkerheights.gov Alternate: David Mitchell, Yvonne Spell

Kent Cagle Killeen City Manager 101 N. College St., Killeen, TX, 76541 Phone: (254) 501-7700

kcagle@killeentexas.gov Alternate: Danielle Singh, Andrew Zagars

Jason Deckman Temple Senior Planner 2 North Main, Temple, TX 76501 Phone: (254) 298-5668 <u>bchandler@templetx.gov</u> Alternate: Don Bond, Lynn Barrett, Brynn Myers, Brian Chandler, Erin Smith, David Olson

Bryan Neaves, P.E. Bell County Engineer P. O. Box 264, Belton, TX 76513 Phone: (254) 933-5275 bryan.neaves@bellcounty.texas.gov Alternate: Malcolm Miller

Judge Roger Miller

Coryell County Main Street Annex 800 E. Main Street, Suite A Gatesville, TX 76528 Phone: (254) 865-5911, ext. 2221 Fax: (254) 865-2040 countyjudge@coryellcounty.org Alternate:

Commissioner Bobby Carroll

Lampasas County 409 S Pecan St. Ste 207 Lampasas, TX 76550 Phone: (512) 734-1860 bobbycarroll49@yahoo.com Alternate: David Williams

Victor Goebel, P.E.

Director, Transportation Planning & Development, TxDOT Waco 100 South Loop Drive, Waco TX 76704-2858 Phone: 254-867-2873 Fax: 254-867-2738 victor.goebel@txdot.gov

Alternate: Christi Bonham, Brenton Lane

Jason Scantling, P.E.

Director, Transportation Planning & Development, TxDOT Brownwood 2495 Hwy 183 North, Brownwood, TX 76802 Phone: 325-643-0411 Fax: 325-643-0364 jason.scantling@txdot.gov Alternate: Jodie Kelly

Darrell Burtner

Director of Urban Operations, Hill Country Transit District 4515 W US 190, Belton, TX 76513 Phone: (254) 933-3700 <u>dburtner@takethehop.com</u> Alternate: Derek Czapnik

TECHNICAL ADVISORY COMMITTEE

NON VOTING MEMBERS

Brian Dosa Ft. Hood Public Works Director Building 4612 Fort Hood, TX 76544 Phone: (254) 287-2113 brian.l.dosa.civ@army.mil

Justin P. Morgan

Federal Highway Administration, Texas Division 300 East 8th Street, Rm 826 Austin, TX 75093 justin.morgan@dot.gov

Brigida Gonzalez

TxDOT TPP MPO Coordinator 118 E. Riverside Dr. Austin, TX 78704 Phone: (512) 486-5048 brigida.gonzalez@txdot.gov

Christi Bonham

TxDOT Waco District Transportation Planner 100 South Loop Drive, Waco TX 76704-2858 Phone: (254) 867-2751 Fax: (254) 867-2738 christi.bonham@txdot.gov

Stephen Kasberg

TxDOT Waco District/Bell County Area Engineer 410 West Loop 121 Belton, TX 76513 Phone: (254) 939-3778 stephen.kasberg@txdot.gov

Kara Escajeda

Nolanville City Manager 101 North 5th Street Nolanville. TX 76559 Phone: (254) 698-6335 kescajeda@nolanvilletx.us



Chair Jason Deckman Temple Senior Planner - Transportation Phone: (254) 298-5668 2 North Main Street, Temple, TX 76501 Email: jdeckman@templetx.gov Alternate: Brian Chandler, Kelly Atkinson

Vice Chair Matt Bates Belton Park and Recreation Director Phone: (254) 317-0687 P.O. Box 120 401 N Alexander, Belton, TX 76513 Email: <u>mbates@beltontexas.gov</u>

Kara Escajeda Nolanville City Manager Phone: (254) 317-5004 101 North 5th Street, Nolanville, TX 76559 Email: <u>kescajeda@nolanvilletx.us</u>

Yvonne Spell Harker Heights Senior Planner Phone: (254) 953-5643 305 Miller's Crossing, Harker Heights, TX 76548 Email: <u>yspell@harkerheights.gov</u>

Heather Buller Killeen Assistant Director of Recreation Services Phone: (254) 501-8841 2201 E Veterans Memorial Blvd, Killeen, TX 76543 Email: <u>hbuller@killeentexas.gov</u>

Jeff Stoddard Copperas Cove Parks & Recreation Director Phone: (254) 542-2719 1206 W Ave B, Copperas Cove, Texas 76522 Email: jstoddard@copperascovetx.gov

Erika Kunkel TxDOT Waco District Phone: (254) 867-2728 100 S. Loop Drive, Waco, TX 76704 Email: <u>Erika.Kunkel@txdot.gov</u>

BICYCLE/PEDESTRIAN ADVISORY COMMITTEE

Gene Roberts Ft. Hood Phone: (254) 458-6678 Email: <u>edward.e.roberts4.civ@army.mil</u>

Pamela Terry Citizen Representative Email: <u>plterry1@yahoo.com</u>

Carlos Santiago Fort Hood Riders and Roadkill Cycling Club Representative Phone: (720) 521-2653 Email: <u>cl.santiago 83@yahoo.com</u>

Keller Matthews BS&W Cycling Club/Citizen Representative 600 S 25th St, Temple, TX Email: <u>kellbiker@gmail.com</u>

Geary McCabe Sun Country Cycling/Citizen Representative Phone: (254) 447-7793 Email: geary.mccabe@gmail.com

John Wiist King of the Mountain Cyclery Phone: (254) 444-0566 100 A North Main St, Nolanville, TX 76559 Email: <u>1komjohn@gmail.com</u>

Chad Welch Tri-City Bicycles/Citizen Representative 112 N East St, Belton, TX 76513 Email: <u>welchc01@live.com</u> Alternate: Mike Anderson

Mike Anderson Tri-City Bicycles/Citizen Alternate Email: <u>mikeande@att.net</u>



Liz Bullock

Transportation Planner TxDOT Waco District 100 South Loop Drive, Waco TX 76704-2858 Phone: (254) 867-2751 Fax: (254) 867-2738 liz.bullock@txdot.gov

Raul Amado

SVP Logistics Baylor Scott and White 2401 S. 31st St, Temple, TX 76508 Phone: (254) 724-6605 ramado@sw.org

Tiffany Melvin

President,NASCO 4347 W. Northwest Hwy, Suite 130-250 Dallas, TX 75220 Phone: (214) 744-1042 tiffany@nasconetwork.com

Judge David Blackburn

County Judge Bell County 101 E. Central Avenue Belton, TX 76513 Phone: (254) 933-5105 davidblackburn@bellcounty.texas.gov

Kara Escajeda

City Manager City of Nolanville 101 N. 5th St Nolanville, TX 76559 Phone: (254) 698-6335 <u>Kara.escajeda@ci.nolanville.tx.us</u>

Don Bond

Director of Public Works City of Temple 3210 E. Ave H, Bldg. A, Ste. 107 Temple, TX 76501 Phone: (254) 298-5621 dbond@templetx.gov

David A. Olson

Assistant City Manager City of Temple 2 N. Main Street Suite #306 Temple, TX 76501 Phone: (254) 298-5600 dolson@templetx.gov

Georgi Ann Jasenovec

Freight Operations and Int'l Border FHWA—TX Division 300 E. 8th St. Austin, TX 78701 Phone: (512) 536-5921 Georgi.jasenovec@dot.gov

Sondra D. Johnson

Transportation Planner—Freight TxDOT 125 E. 11 St. Austin, TX 78701 Phone: (512) 936-0922 Sondra.johnson@txdot.gov

Keith Fruge

Chief-Master Planning Branch Ft. Hood Bldg 4622 Engineer Dr. Ft. Hood, TX Phone: (254) 288-2756 keith.j.fruge.civ@mail.mil

FREIGHT ADVISORY COMMITTEE

Phil Haggerty

Asst. Superintendent of Business Services Belton ISD P.O. Box 269 Belton, TX 76513 Phone: (254) 215-2065 phil.haggerty@bisd.net

Matthew Van Valkenburgh

Executive Director of Aviation Killeen-Ft. Hood Regional Airport 8701 S. Clear Creek Rd. Killeen, TX 76541 Phone; (254) 501-8701 mvanvalkenburgh@killeentexas.gov

James O'Donley

Regional Manager BNSF Railway-Temple 2100 Barker Blvd. Temple, TX 76501 Phone: (817) 867-6137 James.odonley@bnsf.com

Michael Bolin, P.E.

Deputy District Engineer TxDOT Waco District 100 South Loop Dr. Waco, TX 76704 Phone: (254) 867-2740 mchael.bolin@txdot.gov

David Lutz

Operations Manager Temple & Central Texas Railway (Patriot Way) 3111 Eberhart Rd. Temple, TX 76504 Phone: (254) 931-9545 David.Lutz@PatriotRail.com



Kaylon Page

Project Manager Wheeler Coatings Asphalt (Old Castle Materials) 1320 Arrow Point Dr. Suite 600 Cedar Park, TX 78613 Phone: 903-348-8651 kaylon.page@oldcastlematerials.com

Barry Egbert

Operations Manager Wheeler Coatings Asphalt (Old Castle Materials) 1320 Arrow Point Dr. Suite 600 Cedar Park, TX 78613 Phone: (512) 694-6915 barry.egbert@oldcastlematerials.com

James Tarvin

Operations Manager Wheeler coatings Asphalt (Old Castle Materials) 701 S. Loop 340 Waco, TX 76706 Phone: (254) 752-7557 james.tarvin@oldcastlematerials.com

Joe Barber

Manager Wheeler Coatings Asphalt (Old Castle Materials) 1320 Arrow Point Dr, Suite 600 Cedar Park, TX 78613 Phone: (512) 861-7100 jbarber@oldcastlematerials.com

Rex Ross

General Manager Miller Springs Materials 6218 N. Hwy 317 Belton, TX 76513 Phone: (254) 780-9959 rexross@millerspringsmaterials.com

Jim Boultinghouse

Quarry Manager Miller Springs Materials 6218 N. Hwy 317 Belton, TX 76513 Phone: (254) 780-9959 jboultinghouse@prim.com

Rick Lewis

Area Manager, Belton Operations PSC James Construction Group 5880 W. US 190 Belton, TX 76513 Phone: (254) 939-8610 rlewis@jcgllc.com

Michael Smart

Field Service Representative DRS Technologies 7720 Airport Blvd, Building 13 Temple, TX 76502 Phone: (254) 770-3220 mrsmart@drs-rsta.com

Brian Ranly

Manager, Logistics & Operations Wilsonart Inc. 10535 NW HK Dodgen Loop Temple, TX 76502 Phone: (254) 207-6372 ranlyb@wilsonart.com

Jim Butler

General Manager Fikes Wholesale P.O. Box 6115 2828 Industrial Blvd Temple, TX 76501 Phone: (254) 774-1932 jbutler@gpscarriers.com

FREIGHT ADVISORY COMMITTEE

Jim VonAchen

Director of Transportation Support McLane Company Inc. P.O. Box 6115 2828 Industrial Blvd Temple, TX 76501 Phone: (254) 771-7590 jim.vonachen@mclaneco.com

Danny Rimbert

Transportation Manager McLane Company Inc 2828 Industrial Blvd Temple, TX 76501 Phone: (254) 770-2893 danny.rimbert@mclaneco.com

Ginger Watkins

Economic Development Director Cameron Industrial Foundation 102 E. First St. Cameron, TX 76520 Phone: (254) 697-4970 gwatkins@cameronindustrialfoundati on.com

Kale Driemeier

Planner, Freight and International Trade Section Texas Department of Transportation 125 East 11th St., Austin, TX 78701 Phone: (512) 936-0961 Kale.Driemeier@txdot.gov

Justin Morgan

Transportation Planner FHWA-Texas Division J.J. Pickle Federal Building 300 E. 8th Street, Suite 826 Austin, TX 78701 Phone: (512) 536-5943 Justin.Morgan@dot.gov



FREIGHT ADVISORY COMMITTEE

James Mulheron

Traffic Management Specialist LRC, Transportation Division Fort Hood Fort Hood, TX Phone: (254)553-1921 james.a.mulheron.civ@mail.mil

Daniel Dougherty

LRC, Transportation Division Fort Hood Fort Hood, TX Phone: (254) 288-4587 daniel.w.dougherty.civ@mail.mil

Collin Hill

Location Manger Livestock Nutrition Center 713 B. Industrial Blvd Cameron, TX 76520 Phone: (254) 605-0705 collinh@Inc-online.com



STAFF

Uryan Nelson MPO Director Phone: (254) 770-2373 uryan.nelson@ctcog.org

Connie Quinto Assistant Director Phone: (254) 770-2363 connie.quinto@ctcog.org

James McGill Transportation Manager Phone (254) 770-2366 james.mcgill@ctcog.org

Anna Olvera Regional Planner Phone (254) 770-2235 anna.olvera@ctcog.org

Dominic Elizondo Regional Planner Phone (254) 770-2379 dominic.elizondo@ctcog.org



Commonly Used Transportation Related Acronyms and Terms

| Organizations | Terms |
|---|--|
| ктмро | ТМА |
| Killeen – Temple Metropolitan Planning Organization | Transportation Management Area |
| ТРРВ (КТМРО) | MAP - 21 |
| Transportation Planning Policy Board | Moving Ahead for Progress in the 21 st Century (legislation replaced SAFETEA-LU in July 2012) |
| TAC (KTMPO) | SAFETEA – LU |
| Technical Advisory Committee | Safe, Accountable, Flexible, Efficient Transportation Equity Act |
| FHWA | MPO |
| U.S. Department of Transportation Federal Highway Administration | Metropolitan Planning Organization |
| FTA | UPWP |
| U.S. Department of Transportation Federal Transit Administration | Unified Planning Work Program |
| TxDOT | MTP |
| Texas Department of Transportation | Metropolitan Transportation Plan |
| TCEQ | TIP |
| Texas Commission on Environmental Quality | Transportation Improvement Program |
| тті | STIP |
| Texas A&M Transportation Institute | Statewide Transportation Improvement Program |
| CTCOG | STP-MM |
| Central Texas Council of Governments | Surface Transportation Program – Metropolitan Mobility |
| HCTD or "The HOP" | ТАР |
| Hill Country Transit District | Transportation Alternatives Program |
| CTRTAG | UTP |
| Central Texas Regional Transportation Advisory Group | Unified Transportation Program |
| BPAC | CMAQ |
| Bicycle and Pedestrian Advisory Committee | Congestion Mitigation and Air Quality Improvement Program |
| | UA or UZA |
| | Urbanized Area |
| | EJ or "Title VI" |
| | Environmental Justice |
| | СМР |
| | Congestion Management Process |
| | ITS |
| | Intelligent Transportation Systems |
| | NAAQS |
| | National Ambient Air Quality Standards |

A comprehensive listing with definitions is available under Transportation Planning Resources at <u>www.ktmpo.org</u>. Pages 61-65 of the publication "The Transportation Planning Process... is a great resource for commonly used Transportation terms.


2045 MTP Project Listing



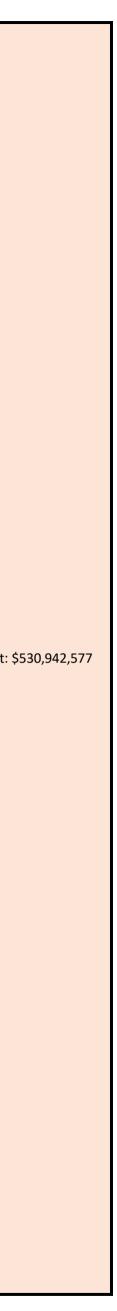
| | | | | tropolitan Transportatio | n Pl | an P | rojec | | | | | |
|--|----------------------------|---|--|---|-------------------------------|---------------------------------|----------------------------------|---------------------------------|-----------------------|-----------------------------|--|--|
| | | | Short Range Funded (2021-2031) |) Projects with Allocated Funding as of September 202 | 1 and Lis | ted in the | Transporta | ation Impro | vement Pro | ogram (TIP |) | |
| | | | | CATEGORY 2 PROJECTS (METROPOL | ITAN C | ORRIDO | RS) | | | | | |
| KTMPO ID | CSJ Number | Project Name | Project Limits | Project Description | Project Score ¹ | Project Ranking ¹ | Prioritized List ¹ | Estimated Cost | Estimated Let Date | CMP Network ² | Environmental Considerations ³ | Funding |
| W40-04a (1) | 2502-01-021 | Loop 121 Phase 1a | Lake Rd (FM 439) to South of W Ave O | Widen from two lanes to four lanes with a raised median | 56.45 | 14 | 5 | \$30,800,000 | 2021 | Yes | EJ, H, P | Allocation: \$32,019,000 |
| T45-18 | 0320-01-079 | SH 95 Turn Lanes | Barnhard Rd to 0.6 mi. S of Barnhard Rd | Add turn lanes on west side | 40.82 | 22 | 25 | \$1,219,000 | 2022 | | | 4-year UTP Fiscal Constraint: \$68,585,914 |
| CATEGORY 7 PROJECTS (SURFACE TRANSPORTATION PROGRAM-METROPOLITAN MOBILITY) | | | | | | | | | | | | |
| KTMPO ID | CSJ Number | Project Name | Project Limits | Project Description | Project Score ¹ | Project Ranking ¹ | Prioritized List ¹ | Estimated Cost ¹⁰ | Estimated Let Date | CMP Network ² | Environmental Considerations ³ | Funding ¹⁰ |
| T40-15 | 0184-03-039 0232-01-053 | Adams Ave/Central Ave. Bicycle/Pedestrian Improvements | IH-35 to MLK Jr Blvd (Spur 290) | Installation of ADA compliant sidewalks traveling east on Central Avenue from 31st Street to 3rd Street and west on Adams Avenue from 3rd Street to 31st Street with tapered connections to existing sidewalks at bridges | 92.00 | 2 | 2 | \$1,913,044 | 2021 | Yes | EJ, H | |
| N40-04 | 0909-36-167 | Nolanville City Park Connectivity | Park (North Mesquite) along Ave H to 10th St | Construct ADA compliant sidewalks, ramps, and crosswalks | 72.34 | 6 | 3 | \$1,247,042 | 2021 | No | Р | |
| T40-07a | 0909-36-168 | Temple Outer Loop West-Phase I | 522 ft South of Jupiter Dr to 20 ft North of Riverside Trail | Widen from two to four lane divided roadway with a curb and gutter, Phase 1 | 64.67 | 17 | 4 | \$8,238,558 | 2023 | No | Р, Н | Allocation: \$23,530,871 (includes transit) |
| N40-03 | 0909-36-184 | Old Nolanville Rd Bridge | Bridge on Old Nolanville Rd to IH-14 | Upgrade bridge, shared use path | 43.61 | 9 | 5 | \$1,539,873 | 2022 | No | | 4-year UTP Fiscal Constraint: \$23,549,569 |
| D45-01 | 0909-36-186 | W Main St/Luther Curtis Rd | Church Ave to 0.4 mi. W of Lee Mays Blvd | Rehabilitate and widen to 2 ln + CTL, 12' shared use path | 38.16 | 33 | 7 | \$2,560,000 | 2022 | | | |
| H30-05b | 0909-36-171 | Warrior's Path Phase 2 | Pontotoc Trace to FM 2410 | Add left turn lane, 10' shared use path, 6' sidewalk | 37.65 | 36 | 8 | \$2,864,816 | 2023 | No | Н | |
| S45-01 | 0909-36-183 | Royal St Improvements | | Pavement rehabilitation | 34.71 | 46 | 9 | \$804,160 | 2022 | | | |
| К45-03 | 0909-36-185 | W Rancier Ave | | Construct 6' wide concrete sidewalk, pedestrian signals, ADA ramps and crosswalks. | 60.27 | 1 | 1 | \$2,592,000 | 2024 | | | |
| T40-13a | 0909-36-173 | Georgetown Railroad Trail Phase 1 | S 31st St (FM 1741) to 0.04 mi. E of S 5th St | Construct 10 ft wide hike/bike trail | 58 | 3 | 3 | \$898,802 | 2022 | | | |
| S45-03 | 0909-36-187 | Williams Road Sidewalks | FM 2484 to W Village Rd | Construct ADA accessible concrete sidewalks. | 38.72 | 19 | 5 | \$517 <i>,</i> 619 | 2022 | | | |
| | | | MPO CA | ATEGORY 9 PROJECTS (TRANSPORTATIO | ON ALT | ERNAT | IVE PRC | GRAM) | | | | |
| KTMPO ID | CSJ Number | Project Name | Project Limits | Project Description | Project Score ¹ | Project Ranking ¹ | Prioritized List ¹ | Estimated Cost ¹⁰ | Estimated Let Date | CMP Network ² | Environmental Considerations ³ | Funding ¹⁰ |
| B45-03 | 0909-36-169 | 13th Avenue Sidewalk Improvements | IMain St (SH 317) to Waco Rd (FM 817) | Construct ADA compliant ramps, sidewalks, and crosswalks and add striping for a bik lane on the south side of the roadway | 72.16 | 7 | 4 | \$338,889 | 2023 | No | Р | |
| T40-13a | 0909-36-173 | Georgetown Railroad Trail Phase 1 | S 31st St (FM 1741) to 200 ft E of S 5th St | Construct 10 ft wide hike/bike trail | 58 | 3 | 3 | \$381,198 | 2022 | | | Allocation: \$1,284,357 4-year UTP Fiscal Constraint: \$1,576,040 |
| N40-05 | 2057-01-012 | FM 439 Spur Connectivity | | Construct 10' wide sidewalk, ADA ramps and crosswalks, improve shoulders at Main St | 52.63 | 6 | 4 | \$564,270 | 2022 | | | |
| | | | STATEV | VIDE CATEGORY 9 PROJECTS (SAFE ROU | - | - | |)GRAM) | | | | |
| KTMPO ID | CSJ Number | Project Name | Project Limits | Project Description | Project Score ¹ | Project Ranking ¹ | Prioritized List ¹ | Estimated Cost | Estimated Let Date | CMP Network ² | Environmental Considerations ³ | Funding |
| D45-02 | 0909-36-180 | LIROV - Mays Middle School SRIS | On Lee Mays Blvd and Luther Curtis Rd to Raymond Mays Middle School | Construct 0.2 miles of accessible sidewalks with crosswalks and ADA ramps. | N/A | N/A | N/A | \$277,571 | 2021 | No | N/A | |
| R45-01 | 0909-36-188 | Bartlett Elementary Safe Routes to School | Robinson St to N Evie St, south Bell St | Construct approximately 2,050 linear ft of 6 ft wide reinforced concrete sidewalk with crosswalk, 2 ADA curb ramps and signage to cross SH 95. Additional signage and 5 crosswalks with 10 ADA curb ramps will be added to other local cross streets. | N/A | N/A | N/A | \$835,054 | 2024 | No | N/A | Allocation: \$1,112,625 Fiscal Constraint: n/a |



| | | | | Transit Projects | | | | | | | | | |
|----------|---|-------------------------|---|---|-------------------------------|---------------------------------|----------------------------------|-------------------|-----------------------|-----------------------------|--|---|--|
| KTMPO ID | CSJ Number | Project Name | Project Limits | Project Description | Project Score ¹ | Project Ranking ¹ | Prioritized List ¹ | Estimated Cost | Estimated Let Date | CMP Network ² | Environmental Considerations ³ | Funding | |
| A45-02 | 0909-36-191 | HCTD Bus Replacement | Killeen UZA - Four, Temple UZA - Two | Purchase buses to provide transportation | N/A | N/A | N/A | \$2,354,957 | 2024 | N/A | _ | (Cat 7) Allocation: \$2,354,957 Fiscal Constraint: see above | |
| | | | | Other Projects | | | | | | | | | |
| KTMPO ID | CSJ Number | Project Name | Project Limits | Project Description | Project Score ¹ | Project Ranking ¹ | Prioritized List ¹ | Estimated Cost | Estimated Let Date | CMP Network ² | Environmental Considerations ³ | Funding | |
| C45-01 | 3623-01-004 | Fort Hood Access Ramps | Old Georgetown Rd to BNSF Railway | Construct exit ramp to Tank Destroyer Blvd and entrance ramp from Old Georgetown Rd | N/A | N/A | N/A | \$5,015,690 | 2021 | N/A | | Local Contribution (Cat 3) Allocation: \$ Fiscal Constraint: n/a | |
| | GROUPED PROJECTS | | | | | | | | | | | | |
| KTMPO ID | CSJ Number | Project Name | Project Limits | Project Description | FY2019-2022 TIP | FY2021-2024 TIP | 1 | | | | | *Excludes grouped projects, matches c financial summary | |
| G01-PE | Various CSJs | Preventative Projects | Various Locations | Various Descriptions | \$0 | \$0 | | | | | | 10 Year Total UTP Fiscal Constraint: | |
| G03-MT | Various CSJs | Maintenance Projects | Various Locations | Various Descriptions | \$20,009,216 | \$16,146,611 | | | | | | MTP 10 Year Short Range Fiscal Con \$49,500,000 | |
| G04-BR | Various CSJs | Bridge Projects | Various Locations | Various Descriptions | \$1,400,000 | \$10,590,000 | | | | | | MTP Long Range Fiscal Constraint: | |
| G06-SA | Various CSJs | Safety Projects | Various Locations | Various Descriptions | \$2,690,079 | \$14,418,916 | | | | | | | |
| | | Propo | osed Roadway, Trans | sportation Choices/Livability,Trar | | nd Pre | ventat | ive Ma | intenar | nce Pro | ojects | | |
| | | | | ROADWAY PROJEC | ۲ S ′ | | | | | | | | |
| KTMPO ID | CSJ Number | Project Name | Project Limits | Project Description | Project Score ¹ | Project Ranking ¹ | Prioritized List ¹ | Estimated Cost | Estimated Let Date | CMP Network ² | Environmental Considerations ³ | Funding ^{4 9} | |
| K30-13a | 0909-36-175 0909-36-172 | Chaparral Rd Phase 1 | SH 195 to E Trimmier Rd | Widen from 2 ln to 4 ln, 8' bike ln 5' sidewalk or SUP both sides | 52.47 | 1 | 1 | \$12,880,000 | 2025 | No | EJ, H | | |
| W40-04a2 | N/A | Loop 121 Phase 1b | IH-14 to IH-35 | Widen 2 ln to 4 ln with raised median, 10' SUP, 6' sidewalk | 50.74 | 2 | 2 | \$21,280,000 | 2025 | | | | |
| W35-01 | 0231-19-003 0231-01-003 0231-02-067 | US 190 Bypass | 0.6 mi. W of FM 2657 to 0.15 mi. E of Clarke Rd | Widen to 4 ln divided highway | 49.54 | 3 | 3 | \$67,200,000 | 2025 | Yes | L, H, | | |
| T40-07b | 0909-36-174 | Outer Loop West Phase 2 | Riverside Trail to IH-35 Frontage Rd | Widen and new construction 4 ln, trail | 47.28 | 6 | 4 | \$1,960,000 | 2027 | No | P, H | Categories 2, 7 Years 5-10 Short Range Allocations: \$13 | |
| C45-02 | N/A | SH 9 Offramp | SH 9 to BUS US 190 | New construction 1 ln direct connector | 41.17 | 20 | 6 | \$28,000,000 | 2025 | | | UTP 10-Year Fiscal Constraint: \$254, Available: -\$4,647,994 | |
| C45-04 | N/A | W Avenue B Phase 1 | N 1st St to Courtney Ln | Widen to consistent 4 CLT, 11' shared use path, 6' sidewalk | 47.62 | 4 | 10 | \$8,982,400 | 2025 | | | *Available = UTP constraint - TIP allocati | |
| W40-04b | N/A | Loop 121 Phase 2 | IH-35 to FM 436 | Widen 2 ln to 4 ln with raised median, 10' SUP, 6' sidewalk | 46.92 | 7 | 12 | \$10,080,000 | 2029 | | | Range Cat 2, 7, 9 allocations | |
| B40-11 | N/A | FM 2271 | FM 1670 to FM 439 | New construction 2 ln, 10' shared use path | 44.85 | 8 | 13 | \$55,664,000 | TBD | | | | |
| W30-17 | 1835-01-026 | FM 93 - Phases 1 and 2 | SH 317 to Wheat Rd | Widen from 2 ln to 4 ln divided, shared use path | 43.21 | 12 | 16 | \$16,800,000 | 2026 | Yes | EJ, H, P | | |
| W35-07 | 0320-06-008 | Loop 363 | Lucius McCelvey Dr to Industrial Blvd | Expand to 4 ln, intersections @ Lucius McCelvey & Industrial | 41.86 | 16 | 20 | \$50,400,000 | 2025 | Yes | н | | |
| T15-06k | 0015-14-109 | IH 35 | US 190 to LP 363 | Widen from 6 ln to 8 ln | 47.53 | 5 | 11 | \$308,000,000 | 2031 | Yes | EJ, H | | |
| W30-23 | 0184-04-051 | US 190 | FM 1741 to FM 436 | Expand to 4 FRWY with grade separation and FRTG | 43.53 | 10 | 14 | \$115,360,000 | 2029 | | | Categories 2, 7, 11 | |
| T35-36a | N/A | S 1st St | Ave M to Ave U | Widen from 4 ln to 4 ln divided, hike & bike trail | 43.28 | 11 | 15 | \$9,520,000 | 2025 | | | Years 11-25 Long Range Allocations: \$3 MTP Long Range Fiscal Constraint: \$36 | |
| C45-05 | N/A | W Avenue B Phase 2 | Courtney Ln to Bermuda St | Expand to 2 ln WB, 1 ln EB, CLT, 11' shared use path | 43.01 | 13 | 17 | \$15,153,600 | 2027 | | | Available: \$2,322,571 | |
| | | | | | | 1 | - | | | 1 | | | |



| К40-11 | | W S Young Dr | Illinois Ave to Elms Rd | Access management | 42.39 | 15 | 19 | \$15,680,000 | TBD | | |
|--------|-------------|--------------------------------------|---|---|-------|----|----|--------------|------|--|--|
| К40-24 | · · | Featherline Rd | Stagecoach Rd to Chaparral Rd | Widen to 4 CLT with roundabouts at Stagecoach and W S Young | 41.84 | 17 | 21 | \$8,832,748 | TBD | | |
| B45-12 | N/A | - , | Connell St to E Ave H | Add messaging boards, striping, improve pavement, other safety improvements | 41.54 | 18 | 22 | \$2,016,000 | TBD | | |
| H15-01 | | | IH-14 to BUS US 190 (VMB) | Add center turn lane, 6' sidewalk both sides | 41.34 | 19 | 23 | \$6,570,928 | 2026 | | |
| W25-02 | 0184-02-056 | SH 36 | SH 317 to Lake Belton Bridge | Widen from 2 ln to 4 ln divided | 40.92 | 21 | 24 | \$44,800,000 | TBD | | |
| W35-04 | 0836-03-069 | FM 439 | Roy Reynolds Dr to FM 3219 | Widen from 2 ln to 4 ln CLT | 40.82 | 22 | 26 | \$13,440,000 | 2045 | | |
| C45-08 | N/A | BUS 190 Phase 2b | Leonard Rd to Robertson Ave | Remove CLTto change to 4D with median, 11' shared use path, 6' sidewalk | 40.27 | 23 | 27 | \$5,264,000 | 2027 | | |
| W35-03 | N/A | SH 195 | FM 3470 to Chaparral Rd | Expand to 4 FRWY with FRTG | 40.19 | 24 | 28 | \$58,744,000 | TBD | | |
| B40-10 | N/A | FM 1670 | IH-14 to Three Creeks Blvd | Widen 2 In to 4 In, 10' shared use path | 40.18 | 25 | 29 | \$6,320,563 | TBD | | |
| К40-16 | N/A | E Trimmier Rd | Stagecoach Rd to Chaparral Rd | Widen to 5 lanes - assume 4 CLT | 39.48 | 26 | 30 | \$6,772,640 | TBD | | |
| H45-01 | N/A | E FM 2410 (Knight's Way) Phase 1 | Cedar Knob Rd to Warriors Path | Widen 2 In to 4 In CLT | 39.39 | 27 | 31 | \$6,392,512 | 2026 | | |
| B40-07 | N/A | Connell St | IH-14 to Loop 121 | Widen 2 In to 4 In with raised median, 10' shared use path, 5' sidewalk | 39.20 | 28 | 32 | \$8,400,000 | TBD | | |
| K40-17 | N/A | W Trimmier Rd | Stagecoach Rd to Chaparral Rd | Widen to 4 CLT | 39.00 | 29 | 33 | \$7,698,684 | TBD | | |
| C45-07 | N/A | BUS 190 Phase 2a | Georgetown Rd (FM 116) to Leonard Rd | Remove CLTto change to 4D with median, 11' shared use path, 6' sidewalk | 38.38 | 30 | 34 | \$11,312,000 | 2026 | | |
| D40-01 | N/A | N Waco Rd (Old US 81) | W Main St to Big Elm Rd | Widen to 2 CLT, 12' shared use path | 38.37 | 31 | 35 | \$16,240,000 | 2023 | | |
| T45-15 | N/A | Outer Loop East | IH-35 to FM 93 | New construction 4 In divided, hike & bike trail | 38.21 | 32 | 36 | \$82,880,000 | 2025 | | |
| H45-03 | 3409-01-007 | FM 3481 (Stillhouse Lake Rd) Phase 1 | Prospector Trail to Proposed Chaparral Rd intersection | Widen 2 In to 4 In CLT | 37.92 | 34 | 37 | \$7,276,640 | 2040 | | |
| W35-08 | N/A | FM 93 | FM 1741 to SH 36 | Widen from 2 In to 4 In with median, grade separated at RR crossing | 37.91 | 35 | 38 | \$59,360,000 | TBD | | |
| H30-01 | N/A | BUS US 190 (Veterans Memorial Blvd) | N Roy Reynolds Rd to IH-14 | Reduce to 2 In, 10' sidewalks both sides | 37.15 | 37 | 39 | \$9,296,000 | 2035 | | |
| B40-08 | N/A | Sparta Rd | Loop 121 to Dunns Canyon Rd | New construction right turn lane Loop 121 to school, 10' path Tiger Dr to Dunns | 37.01 | 38 | 40 | \$1,680,000 | TBD | | De sie velle. Gievifies ut Unforded Liste Óf |
| C45-03 | N/A | Courtney Ln | Fairbanks St to N 1st St (FM 116) | Add a center turn land, 10' shared use path, 6' sidewalk | 36.81 | 39 | 41 | \$4,631,200 | 2023 | | Regionally Significant Unfunded List: \$5 |
| W30-21 | N/A | Loop 363 Intersection | LP 363 @ FM 2305 | Reconstruct the interchange | 36.73 | 40 | 42 | \$22,400,000 | TBD | | |
| C45-09 | N/A | BUS 190 Phase 2c | Robertson Ave to E Ave D | Remove CLT to change to 4D with median, 11' shared use path, 6' sidewalk | 35.56 | 42 | 43 | \$9,689,120 | 2027 | | |
| C45-06 | N/A | Big Divide Rd Phase 1 | Colorado Dr to W Ave B (FM 1113) | Expand to 4 CLT, 6' sidewalk both sides | 35.54 | 43 | 44 | \$13,552,000 | 2025 | | |
| B40-09 | N/A | Avenue D West | Near Kennedy Ave to Wheat Rd | New construction 2 In 10' shared use path | 35.46 | 44 | 45 | \$5,508,720 | TBD | | |
| B45-10 | N/A | Southwest Parkway South | Loop 121 to Shanklin Rd W | New construction 3 ln, 10' shared use path, 5' sidewalk | 35.37 | 45 | 46 | \$6,272,000 | TBD | | |
| N40-07 | N/A | Warrior's Path Extension Phase 1 | Old Nolanville Rd to IH-14 | New construction 2 In | 34.01 | 47 | 47 | \$6,387,646 | 2027 | | |
| H45-02 | N/A | E FM 2410 (Knight's Way) Phase 2 | Warriors Path to Rummel Rd | Widen 2 ln to 4 ln CLT | 33.91 | 48 | 48 | \$6,354,320 | 2030 | | |
| B30-02 | N/A | Shanklin Rd W Outer Loop | E end of Three Creeks Subdivision to IH-35 | New construction 4 ln 10' shared use path | 33.55 | 49 | 49 | \$13,238,400 | TBD | | |
| N40-06 | N/A | Railroad Crossing Safety | RR Crossings @ Pleasant Hill Rd, N 5th St, Main St, & Jackrabbit Rd | Upgrade RR crossings | 31.55 | 50 | 50 | \$903,578 | 2021 | | |
| B45-11 | N/A | Shanklin Rd N-S | Loop 121 to Shanklin Rd E-W | New construction 3 ln, 10' shared use path, 5' sidewalk | 30.55 | 51 | 51 | \$6,720,000 | TBD | | |
| B30-03 | N/A | Belton Outer Loop East | IH-35 @ Shanklin Rd to FM 436 | New construction 2 ln, 10' shared use path | 30.47 | 52 | 52 | \$13,507,200 | TBD | | |
| B45-09 | N/A | Toll Bridge Rd | Elmer King Rd to Shanklin Rd | Widen to 4 In collector, 10' shared use path | 30.27 | 53 | 53 | \$10,080,000 | TBD | | |
| B40-02 | N/A | Southwest Parkway North | Loop 121 to Huey Dr | Widen to collector and extend, 5' sidewalk both sides | 29.63 | 54 | 54 | \$1,579,200 | 2024 | | |
| N40-12 | N/A | Paddy Hamilton Rd/Jackrabbit Rd | IH-14 @ Paddy Hamilton Rd to IH-14 @ Jackrabbit Rd | Widen roads with shoulders | 29.45 | 55 | 55 | \$7,022,400 | 2024 | | |
| N45-01 | N/A | FM 439 Spur | IH-14 to Lonesome Oak Dr | Add traffic light and turn lane | 28.99 | 56 | 56 | \$1,310,400 | 2022 | | |
| B30-01 | N/A | George Wilson Rd extension | FM 93 to FM 439 | New construction 2 ln, 10' shared use path | 28.80 | 57 | 57 | \$1,553,422 | TBD | | |
| B45-08 | N/A | Mesquite Rd | IH-35 to Shanklin Rd | Widen to collector and extend, 5' sidewalk both sides | 28.46 | 58 | 58 | \$5,936,000 | TBD | | |
| H30-03 | N/A | FM 3219 | BUS US 190 (VMB) to FM 439 | Widen from 2 In to 4 In divided and elevate, 6' sidewalks on both sides | 27.91 | 59 | 59 | \$15,320,256 | 2050 | | |
| | | | | | | | | | | | |



| H40-03 ⁶ | N/A | Chaparral Rd | FM 3481 to Killeen City Limits on Chaparral Rd | Widen and straighten roadway and construct hike and bike trail | N/A | N/A | N/A | N/A | N/A | No | н | |
|----------------------|-------------|---|---|---|-------------------------------|---------------------------------|--------------------------|------------------------|-----------------------|----------------------|--|---|
| C25-02 | N/A | FM 1113 | Signal Light at FM 116/Ave B to Summers Rd | Widen from 2 to 4 lanes with ADA-compliant sidewalks | N/A | N/A | N/A | N/A | N/A | No | Н | |
| C25-04 | N/A | North Side Loop | FM 1113 to FM 116 | Widen from 2 to 4 lanes with raised median curb and gutter with enclosed storm drainage | N/A | N/A | N/A | N/A | N/A | No | _ | |
| C40-01 | N/A | FM 116 South | Copperas Cove City Limits to SH 201 | Upgrade Ivy Gap Rd and Ivy Mountain Rd to FM status, widen roadway from 2 to 5 lanes with curb and gutter | N/A | N/A | N/A | N/A | N/A | No | EJ, L, H, ARZ | |
| H40-04 | N/A | E FM 2410 | E side from FM 2410 Community Park to Simmons Rd | Expand roadway to include curb and gutter, access management control, turning lanes, drainage improvements, and context sensitive solutions | N/A | N/A | N/A | N/A | N/A | No | EJ, L, H | Unscored/Unfunded List |
| N40-08 | N/A | Warrior's Path Extension Phase II | US 190 to FM 439 | Construct 2 lane roadway | N/A | N/A | N/A | N/A | N/A | No | | |
| N40-10 | N/A | FM 439 Safety Improvements | FM 439 at Lonesome Oak Dr | Add turning lane, shoulder expansion and possible traffic signals/signs | N/A | N/A | N/A | N/A | N/A | No | — | |
| W30-06 | N/A | Killeen Airport Entrance | SH 201 at Killeen Airport Entrance | Construct interchange | N/A | N/A | N/A | N/A | N/A | Yes | EJ, H | |
| | | | | TRANSPORTATION CHOICES/LIVAE | BILITY | PROJEC | TS° | | | | | |
| KTMPO ID | CSJ Number | Project Name | Project Limits | Project Description | Project Score ¹ | Project Ranking ¹ | Prioritized | Estimated Cost | Estimated Let Date | CMP | Environmental Considerations ³ | Funding ⁴⁹ |
| B45-02 | N/A | E 6th Ave Sidewalk | Main St (SH 317) to IH-35 frontage road | Construct 5' sidewalks on both sides, relocate dry utilities underground, and other utilities outside of pavement | 58.74 | 2 | 2 | \$12,320,000 | TBD | | Considerations | |
| S45-03 | N/A | Williams Road Sidewalks | FM 2484 to W Village Rd | Construct ADA accessible concrete sidewalks. | 38.72 | 19 | 5 | \$647,024 | 2025 | | | Category 9: Years 5-10 Short Range Allocations: \$18, |
| K45-04 | N/A | Veterans Memorial Blvd | Ft Hood St (SH 195) to WS Young Dr | Construct 6' wide concrete sidewalk, pedestrian signals, ADA ramps and crosswalks. | 52.44 | 7 | 8 | \$3,360,000 | TBD | | | UTP 10-Year Fiscal Constraint: \$254,49 Available: -\$299,133 |
| T40-13b | 0909-36-173 | Georgetown Railroad Trail Phase 2 | Leon River to S 31st St (FM 1741) | Construct 10 ft wide hike/bike trail | 52.26 | 8 | 9 | \$2,607,360 | 2025 | | | |
| K45-02 | N/A | Killeen-Ft Hood Regional Trail | W Elms Rd @ Robinett Rd to Clear Creek Rd (SH 201) | Construct a 10'-12' wide concrete sidewalk/trail. | 53.44 | 4 | 6 | \$8,400,000 | TBD | | | |
| B45-05 | N/A | Commerce/Industrial SUP | Sparta Rd to SH 317 | Construct 10 ft wide shared use path on east side of Commerce St and north side of Industrial Park Rd | 52.99 | 5 | 7 | \$1,381,333 | TBD | | | |
| B45-07 | N/A | Avenue H Sidewalk/Road Improvements | ISaunders St to S Pearl St than north to W AVE D | Construct 5' sidewalk on north side of Ave H, reconstruct roadway and widen to 2 lanes with curb and gutter | 52.17 | 9 | 10 | \$1,232,000 | TBD | | | |
| B45-04 | N/A | Beal Street Sidewalk | E 24th Ave to Downing St | Construct 5' sidewalk on east side from E. 24th Ave to Downing St, construct 5' sidewalk on both sides | 51.53 | 10 | 11 | \$644,000 | TBD | | | |
| T45-02 | N/A | Downtown Sidewalks - 1st and 3rd Street | Mayborn Civic Center to Ave A | Construct and repair sidewalks with ADA-compliance ramps, crosswalks and landscaping | 51.16 | 11 | 12 | \$3,046,400 | 2025 | | | |
| B45-01 | N/A | Belton's Georgetown Rails to Trails SUP | E Ave B to Leon River Bridge | Construct 10 ft. wide shared use path to connect KTMPO projects B40-05 and T40- 13 | 50.35 | 12 | 13 | \$2,352,000 | TBD | | | |
| N40-11 | N/A | Nolan Creek Trail | Bridge on Old Nolanville Rd to Levy Crossing | Construct 10 ft multi-use trail boarding Nolan Creek | 47.8 | 13 | 14 | \$1,691,152 | 2025 | | | Category 9 Funding: |
| B45-06 | N/A | Central Avenue Sidewalk | Main St (SH 317) to Pearl St | Replace sidewalk along W. Central Ave with 5' wide ADA compliant sidewalk on north side of Central Ave | 47.63 | 14 | 15 | \$476,000 | TBD | | | Years 11-25 Long Range Allocations: \$24, MTP Long Range Fiscal Constraint: \$41,6 |
| T45-03 | N/A | Downtown Sidewalks - East Central | Martin Luther King Jr Dr to N 22nd St | Construct 6 ft wide sidewalks, repair existing sidewalks with crosswalks and landscaping | 42.64 | 15 | 16 | \$672,000 | 2025 | | | Available: \$16,996,912 |
| T25-05 | N/A | FM 2271 Trail | FM 2305 to Miller Springs Nature Area | Construct 8 ft wide trail | 42.53 | 16 | 17 | \$1,064,000 | 2025 | | | |
| T45-09 | N/A | Apache Drive Sidewalk | West Adams Ave to Gila Trail | Construct 6 ft. wide sidewalks and crosswalks | 42.37 | 17 | 18 | \$436,837 | 2025 | | | |
| S45-04 | N/A | Thomas Arnold Road Sidewalks | Salado School Rd to IH-14 | Construct ADA accessible concrete sidewalks. | 40.73 | 18 | 19 | \$259,728 | 2025 | | | |
| | | Salado School Road Sidewalks | 5 | Construct ADA accessible concrete sidewalks. | 37.81 | 20 | 20 | \$299,376 | 2025 | | | |
| N40-09 | | Pleasant Hill Bike Lanes | 600 ft N of Wayne Dr to IH-14 | Construct Class 2, buffered on-street bike lane | 36.46 | 21 | 21 | \$856,800 | 2025 | - | | |
| S45-05 N40-13 | | West Village Road Sidewalks Wildwood Trail | Thomas Arnold Rd to Williams Rd Lonesome Oak Dr to Ave I | Construct ADA accessible concrete sidewalks. Construct an 8 ft. wide multi use trail | 35.81 32.99 | 22 23 | 22 | \$521,360 \$952,000 | 2025 2025 | | | |
| S45-02 | | Salado Creek Crossing Project | Pace Park to Royal Street | Construct a stone path across the Salado Creek that would connect the north and south sides | | 23 | 23 | \$318,102 | 2025 | | | |
| N40-12 | N/A | Jack Rabbit Road Bike Thoroughfare | | Add Class 2 Bike Lanes on system | N/A | N/A | N/A | N/A | N/A | No | | |
| S40-04b ¹ | N/A | Main St Sidewalks Phase 2 | College Hill Dr to Salado Plaza Dr | Main St improvements to include pavement widening, bike paths, drainage improvements. | N/A | N/A | N/A | \$2,223,044 | N/A | No | H, ARZ, ES | Unscored/Unfunded List |
| K40-21b | N/A | Heritage Oaks Hike & Bike Trail Segmen 5 | t Chaparral Rd @ Rosewood Dr to USACE Property | Construct shared use path for bicyclists and pedestrians | N/A | N/A | N/A | \$1,300,000 | N/A | No | EJ, ARZ | |
| | | | | TRANSIT PROJECTS | S | | | | | | | |
| KTMPO ID | CSJ Number | Project Name | Project Limits | Project Description | Project | Project | Prioritized | | Estimated | CMP | Environmental | Funding ⁴ |
| N/A | N/A | N/A | N/A | N/A | Score ¹ N/A | Ranking [⊥] N/A | List ¹ N/A | Cost N/A | Let Date N/A | Network ² | Considerations ³ N/A | |
| | | | | | | | | | | | | |



| | | GROUPED PF | ROJECTS | | | |
|----------|--------------------------------|-------------------|-------------------------|---|--|--|
| | Short Range Funded (2019-2028) | | | | | |
| KTMPO ID | Project Name | Description | | Funding | | |
| G01-PE | Preventative Projects | Various Locations | | | | |
| G03-MT | Maintenance Projects | Various Locations | | Short Range | | |
| G04-BR | Bridge Projects | Various Locations | Grouped CSJ Placeholder | Funding: \$165,803,999 | | |
| G06-SA | Safety Projects | Various Locations | | \$105,005,999 | | |
| | | Long Range Funded | (2029-2045) | | | |
| KTMPO ID | Project Name | Description | | Funding | | |
| G01-PE | Preventative Projects | Various Locations | | | | |
| G03-MT | Maintenance Projects | Various Locations | | | | |
| G04-BR | Bridge Projects | Various Locations | Grouped CSJ Placeholder | Long Range Funding: \$295,989,993 | | |
| G06-SA | Safety Projects | Various Locations | | | | |

Notes:

¹Project score, project ranking and prioritized list is based on the scoring criteria at the time those projects were selected for funding.

²CMP network is based on the network when that project was selected for funding and/or when project was submitted to KTMPO.

³Environmental considerations is based on the environmental conditions when that project was selected for funding and/or when project was submitted to KTMPO. Use key below for identification purposes.

| Environmental Considerations | | | | |
|------------------------------|--|--|--|--|
| Symbol | | | | |
| EJ | Environmental Justice Community of Concern | | | |
| L | Landfill | | | |
| н | Cemeteries, Archaeological Sites, Historical Markers | | | |
| ARZ | Aquifer Recharge Zone | | | |
| ES | Endangered Species | | | |
| Ρ | Park | | | |

⁴Fiscal Constraints are determined by inputs into the TRENDS model as approved on March . Short range funding is estimated funding for FY2019-2028 and Long Range Funding is estimated funding for FY2029-2045

⁵Project is a combination between C35-02a and C35-02b. Projecct C35-02b was the top prioritized livability project.

⁶Project H40-03 Chaparral Rd original score, project ranking, and prioritized list order was 60.51, 25 and 30 respectively.

⁷KTMPO received a total of 69 roadway projects with an estimated total cost of \$1,008,785,911. Roadway prioritized list was recommended by TAC on November 28, 2018. During this process, five bonus points, each submitting entities' top ⁸Note: KTMPO recieved a total of 27 livability projects with an estimated total cost of \$34,939,442. Livability ranked list was recommended by TAC on November 28, 2018. During this process, five bonus points were given to projects that were deemed a priority by BPAC (C35-02b, T40-13, N40-04, B45-05). Bonus points were proposed to projects B45-03 and B45-05 from the City of Belton based on ¹⁰Note: Estimated Cost shows the approved construction amount for each project covered by federal and state sources. Categories 2 & 9SRTS are 100% covered by these sources, Categories 7 & 9TAP are 80% coverd by these sources. See latest KTMPO TIP for full project financial information.

MTP Amendment Dates

July 17, 2019* April 15, 2020 September 18, 2019* September 16, 2020 October 23, 2019 January 13, 2021 February 19, 2020* April 21, 2021*

July 21, 2021 September 22, 2021 January 19, 2022

* Administrative Amendments

⁹Funding/Fiscal Constraint Notes (Cat 2, 7, 9, 11):

Short Range funding amounts (0-10 years) come from the latest TxDOT Unified Transportation Plan (UTP). Long Range funding amounts (10-15 years) are determined by outputs from the TRENDS model (see note ⁴)

How projects in the list are funded:

White - Projects in the TIP are listed first, their total estimated cost is deducted from the total UTP fiscal constraint. Green - The remaining UTP funding is then allocated to the next highest ranked projects from both the Roadway and Livability tracks until the funding cap is reached. Green colored projects are projected to receive funding within the first 10 years of the planning period. Blue - Projects following the Short Range funding section are allocated funds from the estimated Long Range MTP funding from highest ranking on down until the funding cap is reached. Blue projects are projected to receive funding during the last 15 years of the planning period. Orange - When all estimated funding sources have been exhauseted, any remaining projects are listed from high to low in the Regionally Significant Unfunded list. Orange projects are NOT projected to receive funding during the planning period Yellow - Projects that are unscored are listed at the bottom of each section and have no estimated timetable for receiving funding.

Note on Roadway vs Livability Tracks: Projects in the Livability Track are allocated funding from the latest Category 9 funding estimates only. Porjects in the Roadway Track are allocated funding from the latest Category 2 and Category 7 estimates.

Current UTP Estimates by Category (2021-2030): Category 2 - \$189,232,733 Category 7 - \$61,317,869 Category 9 - \$3,940,100

Current MTP Estimates by Category (2030-2045): Category 2 - \$115,800,000 Category 7 - \$216,900,000 Category 9 - \$41,600,000 Cateogry 11 - \$31,400,000

*Note - funding for projects in this list is not guranteed unless the project is listed in the TIP, all other project funding is subject to change



2045 Metropolitan Transportation Plan Project Listing

| | MIP LET PROJECTS THAT ARE STILL ACTIVE | | | | | | | | | | | |
|---------------------|--|--|--|--|----------------------------|---------------------------------|----------------------------------|-------------------|-----------------------|-----------------------------|--|--------------|
| KTMPO ID | CSJ Number | Project Name | Project Limits | Project Description | Project Score ¹ | Project Ranking ¹ | Prioritized List ¹ | Estimated Cost | Estimated Let Date | CMP Network ² | Environmental Considerations ³ | |
| H15-02b | 2304-02-036 2304- 02-040 | FM 2410 | Roy Reynolds Dr to Commercial Dr | Widen from 2 to 4 lane roadway with sidewalks, median and turn lanes incorporating context sensitive design | N/A | N/A | N/A | \$8,800,000 | 2016 | Yes | N/A | |
| W40-02 | 0231-03-143 | US 190 | 1.0 mi W of FM 2410 to FM 3423 (Indian Trail) | Widen main lanes from 4 to 6 lane divided freeway and ramp alignments | N/A | 1 | N/A | \$9,000,000 | 2018 | Yes | N/A | |
| W40-06 | 0231-03-145 0231-04-061 | US 190 | Knights Way to FM 2410 in W Belton | Widen main lanes from 4 to 6 lane divided freeway and ramp alignments | 87.45 | 1 | 1 | \$39,000,000 | 2019 | Yes | Н | T |
| W40-05 | 0231-04-060 | US 190 | FM 2410 in W Belton to IH-35 | Widen main lanes from 4 to 6 lanes and resurface | 83.79 | 3 | 3 | \$35,000,000 | 2020 | Yes | EJ | |
| W40-03 | 0231-03-146 | US 190 Turnaround | At Clear Creek Rd | Roadway reconfiguration to improve turning movements (Turnaround) | 42.11 | 42 | 6 | \$4,000,000 | 2018 | No | EJ | F a \$ |
| W35-12 | 0185-01-030 | US 190 (Rogers Relief Route) | 2.0 mi S of FM 436 in Heidenheimer to Milam County Line | Widen from 2 to 4 lane divided rural highway | 45.56 | 36 | 38 | \$62,800,000 | 2020 | Yes | н | F |
| H40-02 | 0909-36-153 | Traffic Circle at Commercial Dr | Intersection of Commercial Dr and Heights Dr | Construct traffic circle at intersection of Commercial Dr and Heights Dr | 40 | 6 | 5 | \$489,249 | 2018 | No | EJ | |
| К30-02 | 0909-36-156 | Rosewood Dr Extension | Riverstone Dr to Chaparral Dr | Construction of a 4 lane roadway with center median and an off-system bridge | 38 | 4 | 6 | \$7,965,049 | 2018 | No | EJ, ARZ |] |
| N40-01 | 2057-01-009 | Main St Connectivity | Ave I to US 190 Frontage Rd | Construct ADA bicycle and pedestrian pathways along Main St and under US 190 | 31 | 3 | 3 | \$596,386 | 2018 | No | N/A | |
| Т35-24 | 0909-36-155 | Prairie View Road Enhancements | W of SH 317 to N Pea Ridge Rd | Construction of a 4 lane roadway, aligning FM 2483 to Prairie View Rd with a signalized intersection | 39 | 5 | 4 | \$6,480,000 | 2018 | Yes | N/A | |
| К40-27 ¹ | 0836-02-073 | SH 195 | 0.1 mi N of FM 3470 to 0.1 mi S of FM 3470 | Turnaround underpass for northbound and southbound traffic on SH 195 frontage roads and FM 3470 (Stan Schlueter) | 42.68 | 41 | 7 | \$800,000 | 2019 | Yes | EJ | |
| H35-01 | 0231-03-147 | US 190 at FM 2410 | East Central Tx Expy W to East Central Tx Expy E | Construction of a west to east turnaround at FM 2410 | 67.11 | 6 | 8 | \$5,000,000 | 2020 | Yes | N/A | |
| T40-12 | | 31st St Sidewalks (FM 1741) | Marlandwood Rd to Canyon Creek Rd | Installation of 6 ft sidewalks on both sides of FM 1741 | 94.35 | 1 | 1 | \$500,000 | 2019 | Yes | N/A | - |
| | 3128-01-013 | | | | 77.88 | | | | 2020 | | | |
| C40-03 | 3131-01-007 | FM 116 & 3046 Sidewalks | Business 190 to Dennis St | Construct ADA compliant sidewalks and bike lanes | //.00 | 5 | 4 | \$975,000 | 2020 | Yes | Н, Р | |
| C40-04c | 0909-39-133 | The Narrows (Charles Tillman Way) | Charles Tillman Way from Constitution D to Charles Tillman Way @ RG III Blvd | r Construct shared use path for bicycle and pedestrian use | 70.32 | 11 | 6 | \$170,000 | 2020 | No | EJ, H | |
| S40-04a | 2136-01-020 | Main St Sidewalks Phase 1 | Salado Plaza Dr to College Hill Dr (North End) | Main St. improvements to include lighting, sidewalks, and striping for bicycles | 81.01 | 3 | 7 | \$1,616,956 | 2019 | No | H, ARZ, ES | |
| A45-01 | 0909-36-170 | HCTD Fleet Replacement Project | Hill Country Transit, Killeen UZA- Two, Temple UZA-One | Purchase Buses to Provide Transportation | N/A | N/A | N/A | \$1,145,000 | 2019 | N/A | N/A | |
| C40-04a | 0909-39-131 | The Narrows (Constitution Drive) | Constitution Dr from Bowen Ave to 0.2 mi S Martin Luther King Jr. Blvd | Construction of sidewalks for bicycle and pedestrian use | 72.78 | 8 | 9 | \$850,000 | 2020 | No | EJ,H | F |
| К40-23 | 0909-36-160 | Heritage Oaks Hike and Bike Trail, Segment 3A | Rosewood Dr from Nickelback Dr to Pyrite Dr | Construction of a hike and bike trail with lighting | 23 | 1 | 1 | \$800,000 | 2018 | No | EJ, ARZ | |
| C40-04b | 0909-39-132 | The Narrows (RG III at Old Copperas Cove Rd) | RG III Blvd from Constitution Dr to Old Copperas Cove Rd at Constitution Dr | Construct sidewalks for bicycle and pedestrian use | 70.87 | 9 | 10 | \$680,000 | 2020 | No | EJ, H | |
| B40-04 | 10909-36-157 | Chisholm Trail Corridor Hike and Bike Facility Phase II | University Blvd 0.25 mi. south of Crusader Way to Tiger Dr 0.10 mi. north of Sparta Rd | Construct sidewalks and shared use pathwidths vary from 8 ft to 10 ft; includes landscaping and lighting. | N/A | N/A | N/A | \$2,670,615 | 2019 | No | N/A | |
| K40-21a | 0909-36-152 | Killeen Heritage Oaks Hike and Bike Trail, Segment 4 | Platinum Dr to Chaparral Rd | Construct shared use path for pedestrians and bicyclists | N/A | N/A | N/A | \$3,448,284 | 2018 | No | EJ, ARZ | |
| W45-01 | 0231-03-152 | IH 14 Advanced Traffic Management System | Coryell County Line to FM 3423 (Indian Trail) | Construction of fiber optics, traffic cameras and Dynamic Message Boards | 73.33 | 2 | 11 | \$6,200,000 | 2021 | Yes | EJ, L, H | |
| C30-03b | 0231-02-062 | Business US 190 Phase I | FM 1113 (Avenue D) to Constitution Dr | Construction of a raised median and conversion of one travel lane in each direction to a sidewalk/bicycle lane | 81.00 | 4 | 4 | \$10,420,000 | 2021 | Yes | EJ | |
| B40-05 | 10909-36-163 | Belton Hike and Bike Trail Extension South (South Belton Shared Use Path) | IH-35 from FM 436 to Confederate Park Dr | Construct 12 ft wide hike and bike trail. Project will extend along FM 436, IH-35 northbound frontage road and Confederate Park Drive. | N/A | N/A | N/A | \$1,582,363 | 2021 | No | EJ, P | ſ |

MTP LET PROJECTS THAT ARE STILL ACTIVE

| | Funding Amounts |
|---|--|
| | FY15-FY17 MPO Proposition 1: \$17,800,000 |
| | FY18-20 Category 2: \$74,000,000 |
| | FY18-20 Category 2 Funds (\$2,100,000) and Category 7 Funds (\$1,900,000): \$4,000,000 |
| | FY19 Category 4 Funds: \$62,800,000 |
| | FY15-17 Category 7 Funds: \$15,530,684 |
| | FY18-20 Category 7 Funds: \$10,206,956 |
| | FY 18-20 Category 7 (\$360,000) and Category 9 (\$490,000): \$850,000 |
| | FY15-17 Category 9 Funds: \$800,000 |
| | FY18-20 Category 9 Funds: \$680,000 |
| - | FY15 Statewide TAP Funds: \$6,118,899 |
| | FY21 Cat 8 Allocation: \$6,200,000 |
| | FY21 Cat 2M Allocation: \$10,000,000 FY21 Cat 10 Allocation: \$420,000 |
| | FY21 Cat 9 TASA Allocation: \$1,582,363 |

End of Packet