

## Technical Advisory Committee

January 13, 2021 9:30 a.m.

## Agenda



#### Killeen-Temple Metropolitan Planning Organization Technical Advisory Committee (TAC) Wednesday, January 13, 2021

#### Electronic Meeting: 9:30 A.M.

Please join meeting from your computer, tablet or smartphone. https://global.gotomeeting.com/join/804931141

> You can also dial in using your phone. United States: <u>+1 (872) 240-3212</u> Access Code: 804-931-141

#### AGENDA

- 1. Call to Order.
- 2. Opportunity for Public Comment.
- 3. Staff Update (pgs. 5-7):
  - a) Advisory Committees;
  - b) 2045 MTP Reprioritization Call for Projects;

BELTON

- c) Air Quality.
- 4. Action Item: Regarding approval of minutes from December 2, 2020 meeting (pgs. 9-11).
- 5. **Discussion and Action Item:** Regarding recommendation to approve the Reprioritized Congestion Management Process (CMP) Network Segments list (pgs. 13-25).
- Discussion and Action Item: Regarding recommendation to approve amendments to the FY21-24 Transportation Improvement Program (TIP) and 2045 Metropolitan Transportation Plan (MTP) for Project B45-03 – 13<sup>th</sup> Ave Sidewalk Improvements (pgs. 27-31).
- 7. Discussion Item: Regarding public input received through December 2020 (pgs. 33-34).
- 8. Member comments.
- 9. Adjourn.

#### Workshop - To Follow Policy Board Meeting

#### AGENDA

- 1. Call to order.
- 2. Discussion regarding Virtual Bus Tour of select projects submitted for the 2020 Reprioritization of the 2045 MTP.
- 3. Adjourn.

The Killeen-Temple Metropolitan Planning Organization is committed to compliance with the Americans with Disabilities Act (ADA). Reasonable accommodations and equal opportunity for effective communications will be provided upon request. Please contact the KTMPO office at 254-770-2200 24 hours in advance if accommodation is needed. Citizens who desire to address the Board on any matter may sign up to do so prior to this meeting. Public comments will be received during this portion of the meeting. Comments are limited to 3 minutes maximum. No discussion or final action will be taken by the Board.

WWW.KTMPO.ORG

\_ 3

Item 3: Staff Update



Agenda Item #3

### Staff Update

- a) Listed below are the upcoming KTMPO meetings:
  - February 3, 2021 Technical Advisory Committee (electronic)
  - February 17, 2021 Transportation Planning Policy Board (electronic)
  - March 3, 2021 Technical Advisory Committee (electronic)
  - March 17, 2021 Transportation Planning Policy Board (electronic)

All meetings are scheduled for 9:30am at the Central Texas Council of Governments offices in Belton, Texas, unless otherwise noted (ie – electronic meeting).

- b) 2045 MTP Reprioritization
  - Call for Projects closed on November 13<sup>th</sup>.
  - 59 roadway, 24 livability projects, and 1 transit project were received; 84 total.
  - Objective scores are currently being calculated by KTMPO's consultant.
  - An updated schedule is included on the following page.



#### 2045 MTP Reprioritization Schedule

May 2019-May 2020 Evaluation and Development of MTP project scoring criteria.

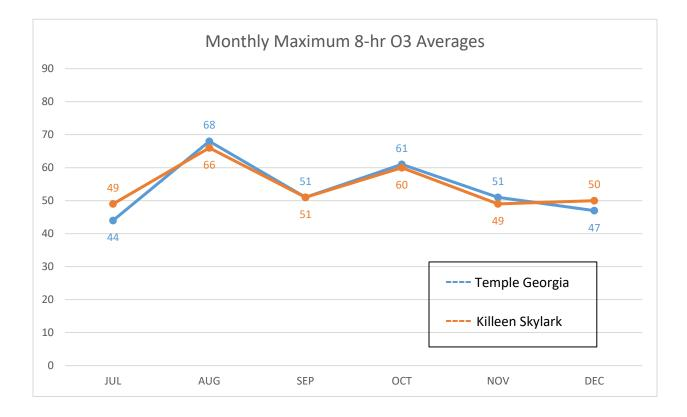
- July 2020 Development of task order and solicitation and selection of Consultant for Reprioritization of CMP Network Segments.
- September 2020 Present updated Project Application Scoring Packet; Recommendation and approval of Project Application Scoring Packet; Recommendation and approval of MTP Reprioritization Schedule.
- September 2020 Development of task order and solicitation and selection of Consultant for objective scoring of MTP projects.
- October 1, 2020 Call for Projects opens.
- October 30, 2020 Submission deadline for questions pertaining to the Call for Projects.
- November 5-6, 2020 TxDOT review of on-system projects.
- November 13, 2020 Call for Projects closes.
- November 20, 2020 Project applications submitted to Consultant.
- December 2020 Reprioritization of CMP Network Segments completed by Consultant; Initiate and conduct public involvement for reprioritized CMP segments

January 13, 2021 Approval of Reprioritized CMP Network Segments; Project Bus Tour; TAC conducts subjective scoring on their own.

- January 31, 2021 Objective scores completed by Consultant.
- February 3, 2021 TAC subjective scores due to KTMPO.
- February 9, 2021 BPAC discussion of priority livability projects.
- February 10, 2021 Objective scores sent to TAC/PB; Request questions for March meetings.
- March 2021 Presentation of scoring results; Discussion of prioritization.
- April 2021 Recommendation and approval of allocation of funds for Categories 2, 7, and 9 projects; Recommendation, approval and conducting of public involvement process for TIP and MTP Reprioritization amendments.
- May 2021 Recommendation and approval of TIP and MTP Reprioritization amendments.



### Air Quality



•		<b>PA Ozone S</b> Annual Valu		3-year average (Calculated on
	2018	2019	2020	Jan. 5 2021)
Temple	69	63	64	65
Killeen	72	67	63	67

Action Needed: No action needed; for discussion only.

# Item 4: Meeting Minutes



#### KILLEEN-TEMPLE METROPOLITAN PLANNING ORGANIZATION (KTMPO) TECHNICAL ADVISORY COMMITTEE (TAC)

Wednesday, December 2, 2020

9:30 AM

#### **Electronic Meeting**

Central Texas Council of Governments (CTCOG) 2180 North Main Street Belton, TX 76513

#### **Technical Advisory Committee Voting Members**

Bobby Lewis – City of Copperas Cove Jason Deckman for Brian Chandler – City of Temple Danielle Singh for Kent Cagle – City of Killeen Bob van Til – City of Belton Kristina Ramirez – City of Harker Heights Judge Roger Miller – Coryell County Jason Scantling – TxDOT Brownwood District Christi Bonham for Victor Goebel – TxDOT Waco District Darrell Burtner – Hill Country Transit District (HCTD)

#### Additional Attendees

Ryan Haverlah – City of Copperas Cove Kara Escajeda – City of Nolanville Jose Segarra – City of Killeen Brigida Gonzalez – TxDOT TPP Victor Goebel – TxDOT Waco District Brenton Lane – TxDOT Waco District Allen Duncan – TxDOT Waco District Erika Kunkel – TxDOT Waco District Sondra Johnson – TxDOT TPP (Freight) Kimberly Lyle Dowty – TARC John Driver – Bell County James Mulheron – Fort Hood Jim Butler – Fikes Wholesale Jim Harvey – Alliance Transportation Group Charlie Sullivan – CDM Smith Roger Schiller – CDM Smith Michael Love – Fort Hood Uryan Nelson – KTMPO Kendra Coufal – KTMPO James McGill – KTMPO

In observance of State and Local directives regarding social distancing and travel; members participated via the live stream where possible.

#### **Meeting Minutes:**

1. Call to Order: Uryan Nelson called the meeting to order at 9:30 a.m.

2. Opportunity for Public Comment: No comments were made by the public.

3. Staff Update: KTMPO Meetings; 2045 MTP Reprioritization Call for Projects; Air Quality.

Kendra Coufal informed the TAC of upcoming board and advisory committee meetings in January. Ms. Coufal stated that the KTMPO would be hosting a joint Policy Board-TAC meeting on January 13<sup>th</sup> that will

include a virtual tour of submitted projects for the 2045 MTP Call. Ms. Coufal stated that the 2045 MTP Reprioritization Call for Projects closed on November 13<sup>th</sup> with 59 roadway projects, 24 livability projects, and 1 transit project received. Air quality readings for the month of November were 51 ppb at the Temple station and 49 ppb at the Killeen station.

4. Action Item: Approve minutes from the November 4, 2020 meeting.

### Bobby Lewis made a motion to approve the November 4, 2020 meeting minutes, seconded by Jason Deckman; the motion passed unanimously.

5. Discussion Item: Regarding Regional Freight Transport and Parking Study findings.

Roger Schiller with CDM Smith gave a brief presentation on their findings from the Regional Freight Transport and Parking Study they conducted on behalf of KTMPO. Mr. Schiller provided an overview of the process, how they gathered data, and some highlights of their findings regarding truck traffic and parking availability. Mr. Schiller informed the TAC that KTMPO staff would be sending out surveys for CDM Smith regarding these findings and requested their response to those surveys. Jason Deckman asked if there was any feedback from law enforcement regarding unauthorized parking in the data collection step and was informed by Mr. Schiller that there was.

**6. Discussion Item:** Regarding Environmental Justice Analysis of Transportation Projects Study findings and interpretation for subjective scoring.

Jim Harvey with ATG gave a brief presentation on the EJ Analysis of Transportation Projects Study they conducted on behalf of KTMPO. Mr. Harvey provided some background information on Environmental Justice and what ATG is doing to evaluate current and newly submitted projects. Mr. Harvey informed the TAC that the results of ATG's analysis would be provided prior to their subjective scoring of projects to inform that process.

**7. Discussion and Action Item:** Recommend approval to initiate public involvement for proposed Congestion Management Plan (CMP) Network Segments.

Jim Harvey with ATG gave a presentation to the TAC on the results from the CMP Network Segments update they have been conducting for KTMPO. Mr. Harvey provided some historical background to the process, described what data goes into updating the network, and then highlighted some of the proposed network changes. Kendra Coufal reviewed the CMP Network update schedule with the TAC and informed the members that the action today is only to approve public involvement of the list, which would come back in January for final approval.

## Jason Deckman made a motion to recommend approval of the initiation of public involvement for the proposed CMP Network Segment updates, seconded by Kristina Ramirez; the motion passed unanimously.

**8. Discussion and Action Item:** Recommend approval of Resolution 2021-01 regarding TxDOT Pavement and Bridge Condition (PM2) targets and Resolution 2021-02 regarding TxDOT System Performance (PM3) targets as MPO performance targets for the region.

Kendra Coufal informed the TAC that these two proposed resolutions are a revisitation of Performance Measure targets for the KTMPO region set two years ago. Ms. Coufal stated that the midpoint review of targets for the 4-year planning period is approaching this coming Spring, requiring the MPO to review their own targets. Ms. Coufal said that KTMPO would be readopting the State's revised targets for the next two years and also informed the TAC that KTMPO is currently in compliance with the State's adjusted targets.

### Darrell Burtner made a motion to recommend approval of Resolutions 2021-01 and 2021-02, seconded by Jason Deckman; the motion passed unanimously.

**9. Discussion and Action Item:** Recommend approval of Resolution 2021-03 regarding HCTD's Public Transportation Agency Safety Plan (PTASP) and associate performance targets as the MPO performance targets for the region.

Kendra Coufal informed the TAC that similar to the performance measures in the previous agenda item, the MPO is required to also adopt targets for transportation safety. Ms. Coufal stated that the MPO intends to support and adopt Hill County Transit District's (HCTD) safety targets that are detailed in their Public Transportation Agency Safety Plan (PTASP) approved by the Federal Transit Administration (FTA) in June and their Board in July.

### Bobby Lewis made a motion to recommend approval of Resolution 2021-03, seconded by Judge Roger Miller; the motion passed unanimously.

#### **10.** Public input received through November **2020**.

Public input received through November 2020 were presented to the TAC. No new comments were received.

#### **11. Member Comments:**

Jason Deckman informed the TAC that the City of Temple is moving forward with developing a new Municipal Mobility Plan.

**12. Adjourn:** The meeting adjourned at 10:21 a.m.

These meeting minutes were approved by TAC at their \_\_\_\_\_\_ meeting.

Uryan Nelson, KTMPO Director

## Item 5:

# Congestion Management Process (CMP) Network Segments List



Agenda Item #5

### Reprioritization of Congestion Management Process (CMP) Network Segments

A Congestion Management Process (CMP) is a systematic approach for managing congestion that provides accurate, up-to-date information on transportation system performance and assesses alternative strategies for congestion management. This process follows an eight-step process which includes: develop regional objectives, define network, develop performance measures, collect data/monitor system performance, analyze congestion problems and needs, and identify and access strategies. KTMPO adopted the most recent full CMP in October 2016.

In 2018, KTMPO staff worked with Alliance Transportation Group to reprioritize CMP network segments. This process utilized updated data to refresh the CMP network, recalculate congestion performance for each CMP segment, and re-prioritize CMP segments. An amendment to the CMP was made in October 2018 to revise the Final Prioritized List of Congestion Hotspots for Highways and the Final Prioritized List of Congestion Hotspots for Arterials.

KTMPO has once again contracted with Alliance to update the CMP network as done in 2018. As part of this update, the CMP additions were based on public survey results from 2018. Year 2020 public surveys were not conducted due to travel patterns being outside of normal patterns, which could have biased the results. Year 2018 surveys were deemed more meaningful than a new survey would be.

The 2020 update to the CMP network was also based on assembling travel demand data, crash data and location-based data such as INRIX cell phone data and the National Performance Management Research Dataset. This data was utilized to analyze congestion levels on the respective CMP segments and calculate congestion scores and transportation system performance priority for each segment using performance measure criteria weights identified in the updated 2018 CMP which include Congestion Rank 25%, Congestion Rank Change 5%, Volume 20%, Safety Crashes 15%, Rear-End Crashes 10%, Transit 15%, School 5%, Public Input 5% = Total 100%.

In December, Alliance presented an overview of the CMP segment analysis; the identification of any new segments that should be added to the CMP network; and the preliminary prioritization of CMP segments based on the updated data.

A 15-day public comment period and one public forum was conducted for the proposed CMP amendment of revised Final Prioritized List of Congestion Hotspots for Highways and the Final Prioritized List of Congestion Hotspots for Arterials.



\_ \_ \_ \_ \_ \_ \_

Agenda Item #5

### Schedule:

- December 2, 2020—TAC recommends approval to initiate public involvement for proposed reprioritized CMP Network Segments list;
- December 16, 2020—TPPB approves initiation of public involvement for proposed reprioritized CMP Network Segments list;
- December 19, 2020- January 2, 2021—15-Day Public Comment Period;
  - Public Forum: December 22, 2020
  - 12:00 pm Electronic Meeting <u>https://global.gotomeeting.com/join/965292165</u>
  - You can also dial in using your phone. <u>+1 (872) 240-3311</u>; Access Code: 965-292-165
- January 13, 2021—TAC recommends approval of proposed reprioritized CMP Network Segments list.
- January 13, 2021—TPPB approves proposed reprioritized CMP Network Segments list.

<u>Action Needed:</u> Recommend approval of the proposed reprioritized CMP Network Segments list.

# **KTMPO 2020 CMP SEGMENT REPRIORITIZATION**





### **PRESENTATION OVERVIEW**

- CMP Overview
- 2020 CMP Updates
- Updated Congestion Results
- 2020 CMP Segment Re-prioritization Results

## WHAT IS CONGESTION MANAGEMENT

Congestion management is **the application of strategies to improve transportation system performance and reliability** by reducing the adverse impacts of congestion on the movement of people and goods.

A congestion management process (CMP) is a systematic approach for managing congestion that provides accurate, up-to-date information on transportation system performance and assesses alternative strategies for congestion management that meet state and local needs.

The CMP results in a **list of roadway segments which are prioritized based level of congestion** occurring along each segment, as well as strategies to address congestion in the region.

## 2020 CMP UPDATE

# Why Reprioritize CMP Segments?

- Reflect real-world changes to the roadway network that impact congestion
- Take advantage of updated data sources
- Monitor the effectiveness of congestion management strategies and transportation system improvements

### What is the Process?

- Collect up-to-date data
- Update CMP network to reflect changes to data and data availability
- Calculate congestion performance measures
- Revise evaluation criteria, if needed
- Rank/re-prioritize CMP segments

### 2020 CMP UPDATE

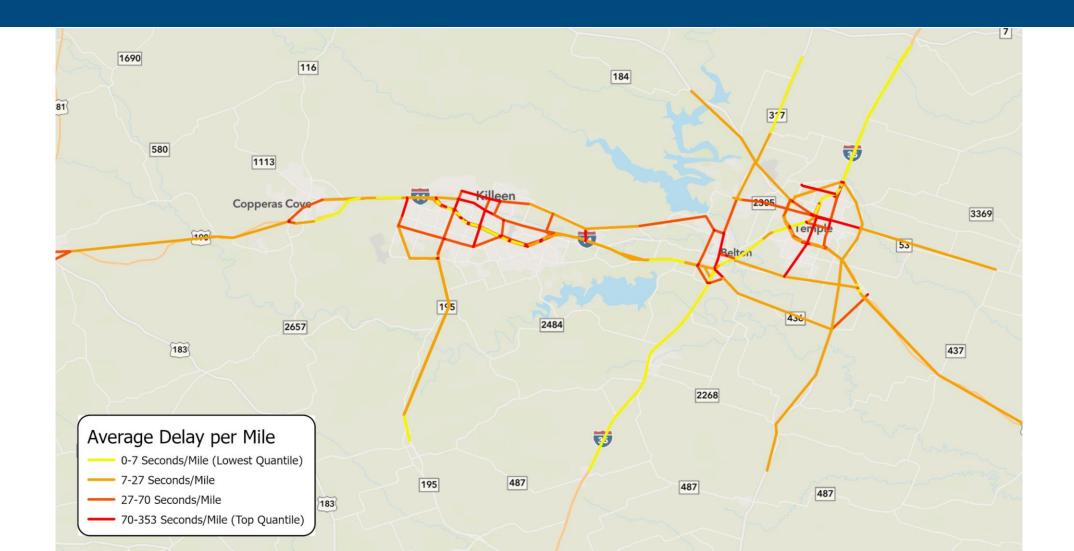
### Data Resources

- Primary data sources
  - NPMRDS data
  - Additional INRIX data from TxDOT
  - 2045 Travel Demand Model
  - TxDOT CRIS Data
  - 2018 CMP Network

### 2020 Segment Evaluation Criteria

Criteria		Weight			
Congestio	on Rank	25%			
Congestio	on Rank Change	5%			
Volume					
Safety	Crashes	15%			
Salety	<b>Rear-End Crashes</b>	10%			
Transit		15%			
School		5%			
Public Inp	Public Input				
Total		100%			

### AVERAGE DELAY PER MILE



### 2020 CMP SEGMENT REPRIORITIZATION RESULTS

### TOP 10 PRIORITY HIGHWAYS

2020 Priority Rank	Description	Ranking Change	2018 Rank
I	IH 35 – US 190 TO S LOOP 363	-1	2
2	US 190 – FM 3470/STAN SCHLUETER LOOP TO BUSINESS 190	-2	4
3	US 190 – SH 9 TO FM 3470/STAN SCHLUETER LOOP	0	3
4	IH 35 – S LOOP 363 TO N LOOP 363	-3	7
5	<b>US 190</b> – BUSINESS 190 TO IH 35	4	I
6	LOOP 363 – SPUR 290 TO IH 35 S	I.	5
7	IH 35 – N LOOP 363 TO FALLS COUNTY LINE	l I	6
8	IH 35 – US 190 TO WILLIAMSON COUNTY LINE	0	8
9	LOOP 363 – IH 35 S TO SH 36	-2	
10	US 190 - BUSINESS 190 W TO BUSINESS 190 E	-5	I5

## 2020 CMP SEGMENT REPRIORITIZATION RESULTS

### TOP 10 PRIORITY ARTERIALS

2020 Priority Rank	Description	Ranking Change	2018 Rank
I	FM 3470/STAN SCHLUETER LOOP – SH 201/CLEAR CREEK RD TO US 190	-4	5
2	SH 53/ADAMS AVE – FM 2271 TO 3RD ST	-6	8
3	FORT HOOD ST – FM 3470/STAN SCHLUETER LOOP TO RANCIER AVE	2	I
4	RANCIER AVE – FORT HOOD ST TO ROY REYNOLDS DR	-6	10
5	SH 317 – US 190 TO SH 36	3	2
6	FM 1741/S 31ST ST – FM 93 TO SH 53/ADAMS AVE	-1	7
7	FM 2410 – US 190 TO WARRIORS PATH	-4	11
8	WSYOUNG DR – BUSINESS 190 TO FM 3470/STAN SCHLUETER LOOP	5	3
9	BUSINESS 190 – US 190 BYPASS W TO US 190 BYPASS E	3	6
10	BUSINESS 190 – US 190 TO NOLA RUTH BLVD		9

#### Table 3 (H) CMP Segment Prioritization Highway Segments

		Highways		1
Segment ID	2020 Priority Rank	Description	Ranking Change	2018 Rank
20B	I	IH 35 - US 190 TO S LOOP 363	-1	2
4D	2	US 190 - FM 3470/STAN SCHLUETER LOOP TO BUSINESS 190	-2	4
4C	3	US 190 - SH 9 TO FM 3470/STAN SCHLUETER LOOP	0	3
20C	4	IH 35 - S LOOP 363 TO N LOOP 363	-3	7
4E	5	US 190 - BUSINESS 190 TO IH 35	4	1
26B	6	LOOP 363 - SPUR 290 TO IH 35 S	I.	5
20D	7	IH 35 - N LOOP 363 TO FALLS COUNTY LINE	I.	6
20A	8	IH 35 - US 190 TO WILLIAMSON COUNTY LINE	0	8
26C	9	LOOP 363 - IH 35 S TO SH 36	-2	- 11
5	10	US 190 - BUSINESS 190 W TO BUSINESS 190 E	-5	15
26E	- 11	LOOP 363 - IH 35 N TO SH 53	-3	14
16	12	SH 195 - WILLIAMSON COUNTY LINE TO FM 3470/STAN SCHLUETER LOOP	3	9
28	13	SH 36 - LOOP 363 TO SH 317	I	12
26A	14	LOOP 363 - US 190 TO SPUR 290	I.	13
26F	15	LOOP 363 - SH 53 TO US 190	-2	17
26D	16	LOOP 363 - SH 36 TO IH 35 N	6	10
3	17	SH 9 - US 190 to FM 116	-2	19
32B	18	US 190 SE - PRITCHARD RD TO MILAM COUNTY LINE	2	16
32A	19	US 190 SE - LOOP 363 TO PRITCHARD RD	-1	20
4A	20	US 190 - FM 1715 TO US 190	2	18

### Table 3 (A) CMP Segment Prioritization Arterial Segments

		Arterials		
Segment ID	2020 Priority Rank	Description	Ranking Change	2018 Rank
9	I	FM 3470/STAN SCHLUETER LOOP - SH 201/CLEAR CREEK RD TO US 190	-4	5
29	2	SH 53/ADAMS AVE - FM 2271 TO 3RD ST	-6	8
10	3	FORT HOOD ST - FM 3470/STAN SCHLUETER LOOP TO RANCIER AVE	2	I
14	4	RANCIER AVE - FORT HOOD ST TO ROY REYNOLDS DR	-6	10
24	5	SH 317 - US 190 TO SH 36	3	2
25	6	FM 1741/S 31ST ST - FM 93 TO SH 53/ADAMS AVE	-1	7
8	7	FM 2410 - US 190 TO WARRIORS PATH	-4	П
13	8	WS YOUNG DR - BUSINESS 190 TO FM 3470/STAN SCHLUETER LOOP	5	3
4B	9	BUSINESS 190 - US 190 BYPASS W TO US 190 BYPASS E	3	6
7	10	BUSINESS 190 - US 190 TO NOLA RUTH BLVD	I.	9
17	11	TRIMMIER RD - FM 3470/STAN SCHLUETER LOOP TO HALLMARK AVE	7	4
23	12	LOOP 121 - IH 35 TO LAKE RD	-2	14
34	13	CLEAR CREEK RD - US 190 TO SH 195	0	13
31	14	SPUR 290/S IST ST - S LOOP 363 TO AVE E	-2	16
30	15	SPUR 290/3RD ST - AVE E TO IH 35	0	15
I	16	AVE D - N IST ST TO BUSINESS 190	4	12
12	17	N 2ND ST - HALLMARK AVE TO RANCIER AVE	-5	22
21A	18	FM 93/NOLAN VALLEY RD - WHEAT RD TO IH 35	-3	21
21B	19	FM 93 - IH 35 TO US 190	-8	27
18	20	WILLOW SPRINGS RD - US 190 TO WATERCREST RD	3	17
33	21	SH 53/ADAMS AVE - 3RD ST TO E LOOP 363	-4	25
22	22	LAKE RD - FM 2271 TO SH 317	2	20
6	23	38TH ST - BUSINESS 190 TO RANCIER AVE	4	19
27	24	INDUSTRIAL BLVD - OLD HOWARD RD TO IH 35	-2	26
2	25	FM 116 - AVE D TO ELIJAH RD	7	18
19	26	FM 2271 - LAKE RD TO FM 2305/W ADAMS AVE	2	24
11	27	HALLMARK AVE - FORT HOOD ST TO TRIMMIER RD	4	23
15	28	ROY REYNOLDS DR - BUSINESS 190 TO RANCIER AVE	0	28

### **QUESTIONS & DISCUSSION**

# **Questions?**

## Item 6:

# FY21-24 TIP and 2045 MTP Amendment for Project: B45-03 – Belton 13<sup>th</sup> Ave Sidewalks



Agenda Item #6

### Amendment to the FY21-24 TIP and 2045 MTP

### MTP Background

The MTP is the 25-year long range planning document for KTMPO. The MTP includes a short and long-range prioritized project listing incorporating projects expected to be funded within the document's 25-year planning horizon. The project listing is fiscally constrained based on the projected funding the MPO expects to receive in the 25 year planning period. The document also lists regionally significant unfunded projects. Projects must be included in the funded section of the MTP in order to receive state or federal funding.

### TIP Background

The TIP is a 4-year transportation planning document that includes a detailed listing of projects reasonably expected to begin within a four-year period. The current TIP covers FY21 through FY24. Projects included in the TIP must be consistent with the MTP and are chosen based on regional priority and available funding. An amendment to a TIP is not completed until the change has also been included in the STIP—Statewide Transportation Improvement Program.

### Amendment to the FY21-24 TIP and 2045 MTP:

Amendments to the TIP and MTP are needed to:

Update the let date, cost estimate, work description, and project name for Belton's 13<sup>th</sup> Ave Sidewalks project, B45-03.

- > Belton provided KTMPO with an updated let date for project B45-03.
  - Original Let Date: 2022
  - Revised Let Date: 2023
- Belton provided KTMPO with an updated cost estimate for project B45-03. The federal cost share of the project will not change.
  - Original Cost Estimate: \$423,611
  - Revised Cost Estimate: \$539,233
- > Belton provided KTMPO with an updated work description for project B45-03.
  - Original Work Description: Construct 5 ft sidewalk on the north side of 13<sup>th</sup> Avenue from Main St to Woodall; Transition to 10 ft SUP from Woodall to Waco Rd.
  - Revised Work Description: Construct ADA compliant ramps, sidewalks, and crosswalks and add striping for a bike line on the south side of the roadway.
- > Revised description of work no longer includes plans for a shared use path.



Agenda Item #6

- Original Project Name: Belton 13<sup>th</sup> Ave Sidewalk & Shared Use Path Project
- **Revised Project Name:** Belton 13<sup>th</sup> Ave Sidewalk Improvements

### Schedule:

- December 2, 2020—TAC recommends initiation of public involvement process for MTP and TIP amendments (not presented);
- December 16, 2020—TPPB approves initiation of public involvement process for MTP and TIP amendments;
- December 19, 2020 January 2, 2021—15 day public comment period;
  - Public Hearing: December 22, 2020 held at the Central Texas Council of Governments at 2180 N Main St. in Belton, TX 76513 at 12:00 pm
  - Virtual access: <u>https://global.gotomeeting.com/join/965292165</u>
  - Phone access: <u>+1 (872) 240-3311</u>, Access Code: 965-292-165
- January 13, 2021—TAC recommends approval of the proposed MTP and TIP amendment;
- January 13, 2021—TPPB approves the proposed MTP and TIP amendment.

Three comments, all in favor of the proposed amendments, were submitted at the December 22, 2020 public hearing.

Action Needed: Recommend approval of amendments to the FY21-24 TIP and 2045 MTP for project B45-03 – 13<sup>th</sup> Avenue Sidewalks.

### **Original Description**

DISTRICT	COUNTY	CSJ	HWY	LET DATE	PHASE	CITY		PROJECT SPONSOR	YOE COST
WACO	Bell	0909-36-139	CS	<mark>2022</mark>	С	Belton		Belton	<mark>\$423,611</mark>
LIMITS FROM:	Main Street (SH 317)								
LIMITS TO:	Waco Road (FM 817)					REVISION DATE:		Jul-20	
DESCRIPTION:	Construct 5 ft sidewalk				Transition to 10	MPO ID:		B45-03	
		ft SUP from	n Woodall to Waco F	Rd.		FUNDING CATEGORY:		9TAP	
REMARKS:						PROJECT HISTORY:			oject in December ioritization of the TP
TOTAL PROJECT COS	ST INFORMATION:		COST OF APPROVED PHASES:			AUTHORIZED FUNDIN	IG BY CATEGO	RY	
PRELIMINARY ENGIN	EERING:	\$22,592		CATEGORY:	FEDERAL:	STATE:	LOCAL:	LOCAL CONT:	TOTAL:
RIGHT OF WAY:		\$0		9TAP	\$338,889		\$84,722		<mark>\$423,611</mark>
CONSTRUCTION:		<mark>\$423,611</mark>	<mark>\$423,611</mark>						
CONSTRUCTION ENG	BINEERING:	\$18,488		TOTAL	\$338,889	\$0	\$84,722	<mark>\$0</mark>	<mark>\$423,611</mark>
CONTINGENCIES:		\$6,547							
INDIRECTS:		\$0							
BOND FINANCING:		\$0							
TOTAL PROJECT COS	ST (YOE):	\$471,238							

### **Revised Description**

DISTRICT	COUNTY	CSJ	HWY	LET DATE	PHASE	CITY		PROJECT SPONSOR	YOE COST	
WACO	Bell	0909-36-139	CS	<mark>2023</mark>	С	Belton		Belton	<mark>\$539,233</mark>	
LIMITS FROM:	Main Street (SH 317)									
LIMITS TO:	Waco Road (FM 817)					REVISION DATE:		Jul-20		
DESCRIPTION:	WACO Bell 09 FROM: Main Street (SH 317) TO: Waco Road (FM 817) IPTION: Construct ADA compliant rar Reconstruct 4' sidewalks fi nursing home to Park Ave ( PROJECT COST INFORMATION: INARY ENGINEERING: \$56 DF WAY: \$0 RUCTION: \$56 RUCTION ENGINEERING: \$4	ant ramps, sidewalks,	and crosswalks an	d add striping for a l	bike lane on the	MPO ID:		B45-03		
		south sid	le of the roadway.		FUNDING CATEGORY: 9TAP					
Reconstruct 4 <sup>1</sup> sidewalks from Main St to P REMARKS: nursing home to Park Ave (north side) and P bike lar				Waco Rd (south side); add striping for 6' PROJECT HISTOF				2018 during rep	roject in December prioritization of the ITP	
TOTAL PROJECT CO	OST INFORMATION:		COST OF APPROVED PHASES:			AUTHORIZED FUNDIN	IG BY CATEGO	DRY		
PRELIMINARY ENGI	NEERING:	\$58,227		CATEGORY:	FEDERAL:	STATE:	LOCAL:	LOCAL CONT:	TOTAL:	
RIGHT OF WAY:		\$0		9TAP	\$338,889		\$84,722	<mark>\$115,622</mark>	<mark>\$539,233</mark>	
CONSTRUCTION:		<mark>\$539,233</mark>	<mark>\$539,233</mark>							
CONSTRUCTION EN	GINEERING:	\$47,649		TOTAL	\$338,889	\$0	\$84,722	<mark>\$115,622</mark>	<mark>\$539,233</mark>	
CONTINGENCIES:		\$16,874								
INDIRECTS:		\$0								
BOND FINANCING:		\$0								
TOTAL PROJECT CO	DST (YOE):	\$661,983								



## 2045 Metropolitan Transportation Plan Project Listing

				MPO PROPOSITION 1/CATEGORY 2 PROJE	CTS (METR	OPOLITAN C		RS)				
KTMPO ID	CSJ Number	Project Name	Project Limits	Project Description	Project Score <sup>1</sup>	Project Ranking <sup>1</sup>	Prioritized List <sup>1</sup>	Estimated Cost	Estimated Let Date	CMP Network <sup>2</sup>	Environmental Considerations <sup>3</sup>	
C30-03b	0231-02-062	Business US 190 Phase I	FM 1113 (Avenue D) to Constitution Dr	Construction of a raised median and conversion of one travel lane in each direction to a sidewalk/bicycle lane	81.00	4	4	\$10,000,000	2021	Yes	EJ	
W40-04a (1)	2502-01-021	Loop 121 Phase 1a	Lake Rd (FM 439) to US 190	Widen from two lanes to four lanes with a raised median	56.45	14	5	\$28,000,000	2021	Yes	EJ, H, P	Alloc
W35-07	0320-06-008	NW Loop 363	Industrial Blvd to Lucius McCelvey Dr	Construct interchange and expand two to four lanes with frontage roads	72.00	3	1	\$45,000,000	2025	Yes	Н	4-year UTP Fig
W35-01	0231-19-003	US 190 Bypass	Lampasas County Line to US 190 W of Clarke Rd	Widen from two lanes to four lanes divided and construct interchange	68.27	9	2	\$48,150,000	2025	Yes	L, H,	
				CATEGORY 4 PROJECTS (STATEWI	DE URBAN (	CONNECTIV	ITY)					
KTMPO ID	CSJ Number	Project Name	Project Limits	Project Description	Project Score <sup>1</sup>	Project Ranking <sup>1</sup>	Prioritized List <sup>1</sup>	Estimated Cost	Estimated Let Date	CMP Network <sup>2</sup>	Environmental Considerations <sup>3</sup>	
W45-01	0231-03-152	IH 14 Advanced Traffic Management System	Coryell County Line to FM 3423 (Indian Trail)	Construction of fiber optics, traffic cameras and Dynamic Message Boards	73.33	2	11	\$6,200,000	2021	Yes	EJ, L, H	Allo 4-year Waco Brow
			CATEGO	DRY 7 PROJECTS (SURFACE TRANSPORTATI	ON PROGE	RAM-METR	OPOLIT	AN MOBILI	TY)			
KTMPO ID	CSJ Number	Project Name	Project Limits	Project Description	Project Score <sup>1</sup>	Project Ranking <sup>1</sup>	Prioritized List <sup>1</sup>	Estimated Cost	Estimated Let Date	CMP Network <sup>2</sup>	Environmental Considerations <sup>3</sup>	
T40-15	0184-03-039 0232-01-053	Adams Ave/Central Ave. Bicycle/Pedestrian Improvements	IH-35 to MLK Jr Blvd (Spur 290)	Installation of ADA compliant sidewalks traveling east on Central Avenue from 31st Street to 3rd Street and west on Adams Avenue from 3rd Street to 31st Street with tapered connections to existing sidewalks at bridges	92.00	2	2	\$1,913,044	2021	Yes	EJ, H	
T40-07a	0909-36-168	Temple Outer Loop West-Phase I	522 ft South of Jupiter Dr to 20 ft North of Riverside Trail	Widen from two to four lane divided roadway with a curb and gutter, Phase 1	64.67	17	4	\$10,298,198	2021	No	Р, Н	Alloo 4-year UTP Fis
N40-04	0909-36-167	Nolanville City Park Connectivity	Park (North Mesquite) along Ave H to 10th St	Construct ADA compliant sidewalks, ramps, and crosswalks	72.34	6	3	\$1,558,802	2021	No	Р	
				MPO CATEGORY 9 PROJECTS (TRANSPOR	TATION AI	TERNATIV	E PROGF	RAM)				
KTMPO ID	CSJ Number	Project Name	Project Limits	Project Description	Draiget Secro <sup>1</sup>	Droiget Danking <sup>1</sup>	Prioritized	Estimated Cost	Estimated	СМР	Environmental	
KIIVIPUID		Project Name		Project Description	Project Score <sup>1</sup>	Project Ranking <sup>1</sup>	List <sup>1</sup>	Estimated Cost	Let Date	Network <sup>2</sup>	Considerations <sup>3</sup>	
B45-03	0909-36-169	13th Avenue Sidewalk & Shared Use Path	Main St (SH 317) to Waco Rd (FM 817)	Construct 5 ft sidewalks on the north side of 13th Ave from Main St to Woodall; Transition to 10 ft SUP from Woodall to Waco Rd	72.16	7	4	\$423,611	2022	No	Р	Allo 4-year UTP Fi
			STATEW	/IDE CATEGORY 9 PROJECTS (TRANSPORTA	TION ALT	ERNATIVE	SET-ASIC	E PROGRA	M)			
							Prioritized	Estimated Cost	Estimated	CMP	Environmental	
KTMPO ID	CSJ Number	Project Name	Project Limits	Project Description	Project Score <sup>⊥</sup>	Project Ranking <sup>1</sup>	List <sup>1</sup>		Let Date	Network <sup>2</sup>	Considerations <sup>3</sup>	Alloc
B40-05	10909-36-163	Belton Hike and Bike Trail Extension South (South Belton Shared Use Path)	IH-35 from FM 436 to Confederate Park Dr	Construct 12 ft wide hike and bike trail. Project will extend along FM 436, IH-35 northbound frontage road and Confederate Park Drive.	N/A	N/A	N/A	\$1,790,571	2021	No	EJ, P	Fisc
				STATEWIDE CATEGORY 9 PROJECTS (SAF	E ROUTES	TO SCHOO	L PROGF	RAM)				
KTMPO ID	CSJ Number	Project Name	Project Limits	Project Description	Project Score <sup>1</sup>	Project Ranking <sup>1</sup>	Prioritized List <sup>1</sup>	Estimated Cost	Estimated Let Date	CMP Network <sup>2</sup>	Environmentai Considerations <sup>3</sup>	
	0909-36-180	Troy - Mays Middle School SRTS	On Lee Mays Blvd and Luther Curtis Rd to Raymond Mays Middle School	Construct 0.2 miles of accessible sidewalks with crosswalks and ADA ramps.	N/A	N/A	N/A	\$277,571	2021	No	N/A	Allo

Short Range Funded (2020-2030) Projects with Allocated Funding as of October 2020 and Listed in the Transportation Improvement Program (TIP)

### **Original Description**

Funding

Allocation: \$131,150,000 ITP Fiscal Constraint: \$68,585,914

### Funding

Allocation: \$6,200,000 year UTP Fiscal Constraint: Vaco District: \$59,730,508 Brownwood District: \$0

### Funding

Allocation: \$13,770,044 ITP Fiscal Constraint: \$23,549,569

### Funding

Allocation: \$423,611 JTP Fiscal Constraint: \$1,576,040

### Funding

Allocation: \$1,790,571 Fiscal Constraint: n/a

### Funding

Allocation: \$277,571 Fiscal Constraint: n/a



## 2045 Metropolitan Transportation Plan Project Listing

			MPO PROPOSITION 1/CATEGORY 2 PROJE	CTS (METRC	POLITAN C	ORRIDOR	S)				
CSJ Number	Project Name	Project Limits	Project Description	Project Score <sup>1</sup>	Project Ranking <sup>1</sup>	Prioritized List <sup>1</sup>	Estimated Cost	Estimated Let Date	CMP Network <sup>2</sup>	Environmental Considerations <sup>3</sup>	
0231-02-062	Business US 190 Phase I	FM 1113 (Avenue D) to Constitution Dr	Construction of a raised median and conversion of one travel lane in each direction to a sidewalk/bicycle lane	81.00	4	4	\$10,000,000	2021	Yes	EJ	
2502-01-021	Loop 121 Phase 1a	Lake Rd (FM 439) to US 190	Widen from two lanes to four lanes with a raised median	56.45	14	5	\$28,000,000	2021	Yes	EJ, H, P	Allo
0320-06-008	NW Loop 363	Industrial Blvd to Lucius McCelvey Dr	Construct interchange and expand two to four lanes with frontage roads	72.00	3	1	\$45,000,000	2025	Yes	Н	4-year UTP
0231-19-003	US 190 Bypass	Lampasas County Line to US 190 W of Clarke Rd	Widen from two lanes to four lanes divided and construct interchange	68.27	9	2	\$48,150,000	2025	Yes	L, H,	
			CATEGORY 4 PROJECTS (STATEWI	DE URBAN C	CONNECTIVI	TY)					
CSJ Number	Project Name	Project Limits	Project Description	Project Score <sup>1</sup>	Project Ranking <sup>1</sup>	Prioritized List <sup>1</sup>	Estimated Cost	Estimated Let Date	CMP Network <sup>2</sup>	Environmental Considerations <sup>3</sup>	
0231-03-152	IH 14 Advanced Traffic Management System	Coryell County Line to FM 3423 (Indian Trail)	Construction of fiber optics, traffic cameras and Dynamic Message Boards	73.33	2	11	\$6,200,000	2021	Yes	EJ, L, H	A 4-yea Wao Bru
		CATEGO	ORY 7 PROJECTS (SURFACE TRANSPORTATI	ON PROGR	AM-METR	OPOLITA	N MOBILI	TY)			
CSJ Number	Project Name	Project Limits	Project Description	Project Score <sup>1</sup>	Project Ranking <sup>1</sup>	Prioritized List <sup>1</sup>	Estimated Cost	Estimated Let Date	CMP Network <sup>2</sup>	Environmental Considerations <sup>3</sup>	
0184-03-039 0232-01-053	Adams Ave/Central Ave. Bicycle/Pedestrian Improvements	IH-35 to MLK Jr Blvd (Spur 290)	Installation of ADA compliant sidewalks traveling east on Central Avenue from 31st Street to 3rd Street and west on Adams Avenue from 3rd Street to 31st Street with tapered connections to existing sidewalks at bridges	92.00	2	2	\$1,913,044	2021	Yes	EJ, H	
0909-36-168	Temple Outer Loop West-Phase I	522 ft South of Jupiter Dr to 20 ft North of Riverside Trail	Widen from two to four lane divided roadway with a curb and gutter, Phase 1	64.67	17	4	\$10,298,198	2021	No	Р, Н	All 4-year UTP
0909-36-167	Nolanville City Park Connectivity	Park (North Mesquite) along Ave H to 10th St	h Construct ADA compliant sidewalks, ramps, and crosswalks	72.34	6	3	\$1,558,802	2021	No	Р	
			MPO CATEGORY 9 PROJECTS (TRANSPOR	TATION AL	TERNATIVE	E PROGR	AM)				
CSJ Number	Project Name	Project Limits	Project Description	Project Score <sup>1</sup>	Project Ranking <sup>1</sup>	Prioritized	Estimated Cost	Estimated	CMP	Environmental Considerations <sup>3</sup>	
0909-36-169	13th Avenue Sidewalk Improvements	Main St (SH 317) to Waco Rd (FM 817)	Construct ADA compliant ramps, sidewalks, and crosswalks and add striping for a bike line on the south side of the roadway.	72.16	7	4	\$539,233	2023	No	P	4-year UTP
		STATEW	/IDE CATEGORY 9 PROJECTS (TRANSPORTA	<b>ATION ALTE</b>	RNATIVE S	ET-ASID	E PROGRA	M)	•		
						Prioritized		Estimated	СМР	Environmental	
CSJ Number	Project Name	Project Limits	Project Description	Project Score <sup>1</sup>	Project Ranking <sup>1</sup>	List <sup>1</sup>	Estimated Cost	Let Date	Network <sup>2</sup>	Considerations <sup>3</sup>	
0909-36-163	Belton Hike and Bike Trail Extension South (South Belton Shared Use Path)	IH-35 from FM 436 to Confederate Park Dr	Construct 12 ft wide hike and bike trail. Project will extend along FM 436, IH-35 northbound frontage road and Confederate Park Drive.	N/A	N/A	N/A	\$1,790,571	2021	No	EJ, P	Al F
			STATEWIDE CATEGORY 9 PROJECTS (SAFI	E ROUTES T	TO SCHOOL	PROGR	AM)				
CSJ Number	Proiect Name	Proiect Limits	Project Description	Project Score <sup>1</sup>	Project Ranking <sup>1</sup>	Prioritized List <sup>1</sup>	Estimated Cost	Estimated Let Date	CMP Network <sup>2</sup>	Environmentai Considerations <sup>3</sup>	
0909-36-180	Troy - Mays Middle School SBTS	÷	Construct 0.2 miles of accessible sidewalks with crosswalks and ADA ramps.	N/A	N/A	N/A	\$277,571	2021	No	N/A	A
	O231-02-062 2502-01-021 O320-06-008 O231-19-003 CSJ Number O184-03-039 O184-03-039 O184-03-039 O1909-36-168	Image: Constraint of the section of the sectin of the section of the section of the section of the section of	C231-02-062       Business US 190 Phase I       FM 1113 (Avenue D) to Constitution Dr         2502-01-021       Loop 121 Phase 1a       Lake Rd (FM 439) to US 190         0320-06-008       NW Loop 363       Industrial Bivd to Lucius McCelvey Dr         1231-19-003       US 190 Bypass       Lampasas County Line to US 190 W of Clarke Rd         0231-19-003       US 190 Bypass       Lampasas County Line to US 190 W of Clarke Rd         0231-03-152       IH 14 Advanced Traffic Management System       Coryell County Line to FM 3423 (Indian Trail)         0231-03-152       IH 14 Advanced Traffic Management System       Coryell County Line to FM 3423 (Indian Trail)         CATEGO         0231-03-152       IH 14 Advanced Traffic Management System       Coryell County Line to FM 3423 (Indian Trail)         CATEGO         0184-03-039       Adams Ave/Central Ave. Bicycle/Pedestrian       IH-35 to MLK Jr Bivd (Spur 290)         0232-01-053       Improvements       Siz f South of Jupiter Dr to 20 ft North of Riverside Trail         0909-36-168       Temple Outer Loop West-Phase I       Siz f South of Jupiter Dr to 20 ft North of Riverside Trail         0909-36-169       18th Avenue Sidewalk Improvements       Main St (SH 317) to Wace Rd (FM 817)         STATEEW         0909-36-169       18th Avenue Sidewalk Improvements       Main St (SH 317) to	CSJ Number         Project Name         Project Limits         Project Description           0231 00 0627         Rusiness US 190 Phase 1         PM 1113 Jacenue (i) to Constitution Dr         Construction of a raised median and conversion of one travel tare in each direction to a doce of median and conversion of one travel tare in each direction to a doce of median and conversion of one travel tare in each direction to a doce of median and conversion of one travel tare in each direction to a doce of median and conversion of one travel tare in each direction to a doce of median and conversion of one travel tare in each direction to a doce of median and conversion of one travel tare in each direction to a doce of the conversion of one travel tare in each direction to a doce of the conversion of the conversion of one travel tare in each direction to a doce of the conversion of the convers	CSI Number         Project Name         Project Limits         Project Description         Project Score <sup>1</sup> 023-00-02         Rutinest US 100 Phase I         M1113 Levenue 01 to Constitution 0         Construction 0 of ar scale median ar connection of one travel late in each direction to a         50.0           023-00-02         M21 Day Ala         Lake Rel ITM Alay US 30         When from two lames to low three with a raided median         56.4           023-00-02         Web Low Ala         Indextal Table 00 Low SR RCEVery D         Construct Interchange and expand two for four lanes with fromtage roads         23.20           0232-01-02         Using Massa         Indextal Table 00 Low SR RCEVery D         Construct Interchange and expand two for four lanes with fromtage roads         23.20           0232-01-12         Using Massa         Project Name         Project Carrel         Wes from two lanes to four lanes divided motionscut Interchange         84.37           0232-03-12         H3 Andrance Fraits Management System         Corel Carrel Limits         Project Score <sup>1</sup> 73.33           0232-03-12         H3 Andrance Fraits Management System         Project Limits         Project Name         Project Score <sup>1</sup> 0234-03 02         Massa Rel Limits         Project Name         Project Name         Project Name         Project Score <sup>1</sup> 0234-03 02         Massa Rel Limits <td>CSI Number         Project Limits         Project Limits         Project Score<sup>1</sup>         Project Score<sup>1</sup></td> <td>CSI Number         Project Name         Project Isinity         Project Isinity         Project Name         Project Ranking         Project Ranking</td> <td>Cit Number Cit NumberProject NumberProject NumberProject Number Project NumberProject Number Project NumberProject Number Project NumberProject Number Project NumberProject Number Project NumberProject Number Project Number Project NumberProject Number Project Number Project NumberProject Number Project Number Project Number Project NumberProject Number Project Number Project Number Project Number Project NumberProject Number Project Number Project NumberProject Number Project Number Project Number Project NumberProject Number Project Number Project NumberProject Number Project Number Project Number Project NumberProject Number Project NumberProje</td> <td>CLI Number       Project Limits       Project Limits       Project Limits       Project Score       Project Score&lt;</td> <td>CM Number         Project Name         Project Name<td>Chiname         Project Name         Project Name</td></td>	CSI Number         Project Limits         Project Limits         Project Score <sup>1</sup>	CSI Number         Project Name         Project Isinity         Project Isinity         Project Name         Project Ranking         Project Ranking	Cit Number Cit NumberProject NumberProject NumberProject Number Project NumberProject Number Project NumberProject Number Project NumberProject Number Project NumberProject Number Project NumberProject Number Project Number Project NumberProject Number Project Number Project NumberProject Number Project Number Project Number Project NumberProject Number Project Number Project Number Project Number Project NumberProject Number Project Number Project NumberProject Number Project Number Project Number Project NumberProject Number Project Number Project NumberProject Number Project Number Project Number Project NumberProject Number Project NumberProje	CLI Number       Project Limits       Project Limits       Project Limits       Project Score       Project Score<	CM Number         Project Name         Project Name <td>Chiname         Project Name         Project Name</td>	Chiname         Project Name         Project Name

Short Range Funded (2020-2030) Projects with Allocated Funding as of October 2020 and Listed in the Transportation Improvement Program (TIP)

### **Revised Description**

Funding

Allocation: \$131,150,000 UTP Fiscal Constraint: \$68,585,914

### Funding

Allocation: \$6,200,000 -year UTP Fiscal Constraint: Waco District: \$59,730,508 Brownwood District: \$0

### Funding

Allocation: \$13,770,044 UTP Fiscal Constraint: \$23,549,569

### Funding

Allocation: \$539,233 UTP Fiscal Constraint: \$1,576,040

### Funding

Allocation: \$1,790,571 Fiscal Constraint: n/a

### Funding

Allocation: \$277,571 Fiscal Constraint: n/a

## Item 7: Public Input



\_ \_ \_ \_ \_

Agenda Item #7

### Public Input Received

KTMPO has been collecting public comments received online, via emails, public hearings, meetings, social media accounts, web maps and other forms of communication. Staff bring these to the TAC and TPPB on a regular basis to ensure the MPO boards are aware of public concerns and have the opportunity to respond accordingly. Public input received through December 2020 is included in meeting packet.

Action Needed: No action needed; for discussion only.

			KILLEEN-TEMPLE metropolitan planning organization							
	KTMPO Public Comments									
			FY21							
Date	Name	Means of Public Comment	Public Comment	Date Comment Was Presented to TAC	Public Comment Topic	Jurisdiction				
12/22/2020	Sam Listi	Public Hearing	The 13th Avenue project is important to the community and is fully endorsed by the City Council. Some changes have been made to the specifics of the project, but the overall integrity is maintained. The project will provide great continutity in the city's overall sidewalk/trail system and will increase access from the center part of town to the expanding Heritage Park.	1/13/2021	Roadway	Belton				
12/22/2020	Bob van Til	Public Hearing	Encouraged adoption of the project and recommended that the revised project be included in the updated TIP.	1/13/2021	Roadway	Belton				
12/22/2020	Angellia Points	Public Hearing	Spoke in favor of the project. Proposed project scope is to reconstruct the sidewalk on the south side of the street as needed to be compliant with ADA. We are planning to install ADA compliant ramps on the south side at each street crossing as well as a crosswalk to Park Lane. The project would also connect two TxDOT roadways, Main Street (SH 317) and Waco Road (FM 817). The project would also add striping for bike lanes. Believes project provides much needed connectivity for Belton.	1/13/2021	Roadway	Belton				

## **Grant Opportunities**

### • Texas Volkswagen Environmental Mitigation Program:

### Deadline first come first served

Texas Commission on Environmental Quality (TCEQ):

The purpose of this grant is to replace or repower local freight and port drayage trucks. Any person or entity who operates an eligible local freight or port drayage truck at least 51% of the vehicle's annual mileage in one of the Priority Areas is potentially eligible to apply for the grant. Bell County is one of the Priority Areas. More information can be found at the below website.

Estimated Funding Available: \$33,000,000

https://www.tceq.texas.gov/news/releases/texas-volkswagen-environmental-mitigationprogram-accepting-applications

#### Websites:

Grants.Gov: https://www.grants.gov/

TxDOT: <a href="https://www.txdot.gov/government/funding.html">https://www.txdot.gov/government/funding.html</a>

USDOT: https://www.transportation.gov/grants

FTA: https://www.transit.dot.gov/funding/grants/grant-programs

TERP: <u>https://www.tceq.texas.gov/airquality/terp</u>

# KTMPO Contacts, Acronyms, and Terms



#### Chairman:

Mayor Jose Segarra City of Killeen 101 N. College Street Killeen, Texas 76540 <u>mayor@killeentexas.gov</u> Phone: (254) 290-0548 Alternate: Kent Cagle, Danielle Singh

#### Vice Chairman:

Mayor Bradi Diaz City of Copperas Cove PO Drawer 1449; 914 S. Main St., Ste. C Copperas Cove, TX 76522 Phone: (254) 547-4221 bdiaz@copperascovetx.gov

Alternate: Ryan Haverlah, Dan Yancey, Bobby Lewis

#### Mayor Tim Davis

City of Temple 2 North Main #103, Temple TX 76501 Phone: (254) 298-5301 Fax: (254) 298-5637

#### tdavis@templetx.gov

Alternate: Brynn Myers, Lynn Barrett, Brian Chandler, Jason Deckman, Erin Smith

Councilmember Susan Long City of Temple 2 North Main St., STE 103 Temple, TX 76501 Phone: (254) 774-5700 susan.long@templetx.gov Alternate: Erin Smith, Brynn Myers, Jason Deckman

Mayor Spencer Smith City of Harker Heights 305 Miller's Crossing, Harker Heights, TX 76548 Phone: (254) 953-5600 Fax: (254) 953-5605 shsmith@harkerheights.gov Alternate: David Mitchell, Kristina Ramirez

#### Councilmember Steve Harris

City of Killeen 101 N. College Street Killeen, TX 76540 Phone: (254) 290-0052 <u>stharris@killeentexas.gov</u> Alternate: Mellisa Brown

Councilmember Debbie Nash-King City of Killeen 101 N. College Street Killeen, TX 76540 Phone: (254) 290-4510 dnash-king@killeentexas.gov Alternate: Jimmy Towers

Councilmember David Leigh City of Belton 333 Water Street, Belton, TX 76513 Phone: (254) 933-1000 <u>dkleigh@beltontexas.gov</u> Alternate: Sam Listi, Marion Grayson, Bob Van Til

Judge David Blackburn Bell County Historic Courthouse 101 E. Central Avenue Belton, Texas 76513 Phone: (254) 933-5105 Fax: (254) 933-5179 David.blackburn@bellcounty.texas.gov Alternate: Bobby Whitson

Judge Roger Miller Coryell County Main Street Annex 800 E. Main Street, Suite A Gatesville, TX 76528 Phone: (254) 865-5911, ext. 2222 Fax: (254) 865-2040 countyjudge@coryellcounty.org Alternate:

### POLICY BOARD



#### **POLICY BOARD**

#### **Commissioner Mark Rainwater**

Lampasas County P.O. Box 231 Lampasas, TX 76550 Phone: (512)734-0742 Fax: (512)556-8270 rainwater150@gmail.com Alternate: Robert Carroll

#### Darrell Burtner

Director of Urban Operations, Hill Country Transit District 4515 W US 190, Belton, TX 76513 Phone: (254) 933-3700 <u>dburtner@takethehop.com</u> Alternate: Derek Czapnik

Stan Swiatek, P.E. District Engineer, TxDOT Waco 100 S. Loop Drive Waco, TX 76704 Phone: (254) 867-2700 Fax: (254) 867-2890 <u>Stan.swiatek@txdot.gov</u> Alternate: Victor Goebel, Liz Bullock, Brenton Lane

Elias Rmeili, P.E. TxDOT Brownwood District Engineer 2495 Hwy 183 North Brownwood, TX 76802 Phone: (325) 643-0411 Fax: (325) 643-0364 elias.rmeili@txdot.gov Alternate: Jason Scantling

#### NON VOTING MEMBERS

Brian Dosa Ft. Hood Public Works Director Building 4612 Fort Hood, TX 76544 Phone: (254) 287-2113 brian.l.dosa.civ@mail.mil Alternate: Kristina Manning

#### Justin P. Morgan

Federal Highway Administration, Texas Division 300 East 8<sup>th</sup> Street, Rm 826 Austin, Texas 78701 (512) 536-5943 Justin.morgan@dot.gov



#### Kent Cagle

Killeen City Manager 101 N. College St., Killeen, TX, 76541 Phone: (254) 501-7700 kcagle@killeentexas.gov Alternate: MD Hossain, Danielle Singh

#### **Robert Lewis**

Copperas Cove Planning Director P.O. Drawer 1449 Copperas Cove, TX 76522 Phone: (254) 547-4221 rlewis@copperascovetx.gov Alternate: Ryan Haverlah

#### **Kristina Ramirez**

Harker Heights Planning Director 305 Miller's Crossing Harker Heights, TX 76548 Phone: (254) 953-5663 <u>kramirez@harkerheights.gov</u> Alternate: David Mitchell

#### Bob van Til

Belton Planning Director 333 Water St., Belton, TX 76513 Phone: (254) 933-5813 <u>bvantil@beltontexas.gov</u> Alternate: Sam Listi

#### **Brian Chandler**

Temple Planning Director 2 North Main, Temple, TX 76501 Phone: (254) 298-5272 <u>bchandler@templetx.gov</u> Alternate: Don Bond, Lynn Barrett, Brynn Myers, Jason Deckman, Erin Smith, David Olson

Bryan Neaves, P.E. Bell County Engineer P. O. Box 264, Belton, TX 76513 Phone: (254) 933-5275 bryan.neaves@bellcounty.texas.gov Alternate: Malcolm Miller

#### Judge Roger Miller

Coryell County Main Street Annex 800 E. Main Street, Suite A Gatesville, TX 76528 Phone: (254) 865-5911, ext. 2221 Fax: (254) 865-2040 countyjudge@coryellcounty.org Alternate:

#### **Commissioner Mark Rainwater**

Lampasas County P.O. Box 231 Lampasas, TX 76550 Phone: (512)734-0742 Fax: (512)556-8270 rainwater150@gmail.com Alternate:

#### Victor Goebel, P.E.

Director, Transportation Planning & Development, TxDOT Waco 100 South Loop Drive, Waco TX 76704-2858 Phone: 254-867-2865 Fax: 254-867-2738 <u>victor.goebel@txdot.gov</u> Alternate: Christi Bonham, Brenton

Lane Jason Scantling, P.E. Director, Transportation Planning &

Development, TxDOT Brownwood 2495 Hwy 183 North, Brownwood, TX 76802 Phone: 325-643-0411 Fax: 325-643-0364 jason.scantling@txdot.gov Alternate:

#### **Darrell Burtner**

Director of Urban Operations, Hill Country Transit District 4515 W US 190, Belton, TX 76513 Phone: (254) 933-3700 <u>dburtner@takethehop.com</u> Alternate: Derek Czpanik

#### **TECHNICAL ADVISORY COMMITTEE**

#### NON VOTING MEMBERS

Brian Dosa

Ft. Hood Public Works Director Building 4612 Fort Hood, TX 76544 Phone: (254) 287-2113 brian.l.dosa.civ@mail.mil

#### Justin P. Morgan

Federal Highway Administration, Texas Division 300 East 8<sup>th</sup> Street, Rm 826 Austin, TX 75093 justin.morgan@dot.gov

#### Brigida Gonzalez

TxDOT TPP MPO Coordinator 118 E. Riverside Dr. Austin, TX 78704 Phone: (512) 486-5048 brigida.gonzalez@txdot.gov

#### Christi Bonham

TxDOT Waco District Transportation Planner 100 South Loop Drive, Waco TX 76704-2858 Phone: (254) 867-2751 Fax: (254) 867-2738 christi.bonham@txdot.gov

#### Stephen Kasberg

TxDOT Waco District/Bell County Area Engineer 410 West Loop 121 Belton, TX 76513 Phone: (254) 939-3778 stephen.kasberg@txdot.gov

#### Kara Escajeda

Nolanville City Manager 101 North 5<sup>th</sup> Street Nolanville. TX 76559 Phone: (254) 698-6335 kescajeda@nolanvilletx.us



#### Chair Kara Escajeda

Nolanville City Manager Phone: (254) 317-5004 101 North 5th Street, Nolanville, TX 76559 Email: <u>kescajeda@nolanvilletx.us</u>

Vice Chair Brian Chandler

Temple Planning Director Phone: (254) 493-4971 2 North Main Street, Temple, TX 76501 Email:<u>bchandler@templetx.gov</u> Alternate: Jason Deckman

#### **Courtney Peres**

City of Harker Heights Phone: (254) 953-5643 305 Miller's Crossing, Harker Heights, TX 76548 Email: <u>cperes@harkerheights.gov</u>

Matt Bates Belton Park and Recreation Director Phone: (254) 317-0687 P.O. Box 120 401 N. Alexander, Belton, TX 76513 Email: <u>mbates@beltontexas.gov</u>

#### Pete Vento

Killeen Parks & Recreation Manager Phone: (254) 501-7877 2201 E Veterans Memorial Blvd, Killeen, TX 76543 Email: <u>pvento@killeentexas.gov</u>

#### Jeff Stoddard

Copperas Cove Parks & Recreation Director Phone: (254) 542-2719 1206 W. Ave. B, Copperas Cove, Texas 76522 Email: jstoddard@copperascovetx.gov

#### Erika Kunkel

TxDOT Waco District Phone: (254) 867-2728 100 S. Loop Drive, Waco, TX 76704 Email: <u>Erika.Kunkel@txdot.gov</u>

#### **BICYCLE/PEDESTRIAN ADVISORY COMMITTEE**

Kristina Manning Ft. Hood Phone: (254) 458-6678 Email: <u>Kristina.l.manning.civ@mail.mil</u> Alternate: Michael Love

Pamela Terry Citizen Representative Email: <u>TERRYP8@nationwide.com</u>

Carlos Santiago Fort Hood Riders and Roadkill Cycling Club Representative Phone: (720) 521-2653 Email: <u>cl.santiago\_83@yahoo.com</u>

#### Keller Matthews BS&W Cycling Club/Citizen Representative 600 S 25th St, Temple, TX Email: KMATTHEWS@sw.org

John Wiist King of the Mountain Cyclery Phone: (254) 444-0566 100 A North Main St, Nolanville, TX 76559 Email: <u>1komjohn@gmail.com</u>

#### Chad Welch

Tri-City Bicycles/Citizen Representative 112 N East St, Belton, TX 76513 Email: <u>welchc01@live.com</u> Alternate: Mike Anderson

Mike Anderson Tri-City Bicycles/Citizen Alternate Email: <u>mikeande@att.net</u>



#### Liz Bullock

Transportation Planner TxDOT Waco District 100 South Loop Drive, Waco TX 76704-2858 Phone: (254) 867-2751 Fax: (254) 867-2738 liz.bullock@txdot.gov

#### Raul Amado

SVP Logistics Baylor Scott and White 2401 S. 31<sup>st</sup> St, Temple, TX 76508 Phone: (254) 724-6605 ramado@sw.org

#### **Tiffany Melvin**

President,NASCO 4347 W. Northwest Hwy, Suite 130-250 Dallas, TX 75220 Phone: (214) 744-1042 tiffany@nasconetwork.com

#### Judge David Blackburn

County Judge Bell County 101 E. Central Avenue Belton, TX 76513 Phone: (254) 933-5105 davidblackburn@bellcounty.texas.gov

#### Kara Escajeda

City Manager City of Nolanville 101 N. 5<sup>th</sup> St Nolanville, TX 76559 Phone: (254) 698-6335 <u>Kara.escajeda@ci.nolanville.tx.us</u>

#### Don Bond

Director of Public Works City of Temple 3210 E. Ave H, Bldg. A, Ste. 107 Temple, TX 76501 Phone: (254) 298-5621 dbond@templetx.gov

#### David A. Olson

Assistant City Manager City of Temple 2 N. Main Street Suite #306 Temple, TX 76501 Phone: (254) 298-5600 dolson@templetx.gov

#### Georgi Ann Jasenovec

Freight Operations and Int'l Border FHWA—TX Division 300 E. 8<sup>th</sup> St. Austin, TX 78701 Phone: (512) 536-5921 Georgi.jasenovec@dot.gov

#### Sondra D. Johnson

Transportation Planner—Freight TxDOT 125 E. 11 St. Austin, TX 78701 Phone: (512) 936-0922 Sondra.johnson@txdot.gov

### Keith Fruge

Chief-Master Planning Branch Ft. Hood Bldg 4622 Engineer Dr. Ft. Hood, TX Phone: (254) 288-2756 <u>keith.j.fruge.civ@mail.mil</u>

#### FREIGHT ADVISORY COMMITTEE

#### Phil Haggerty

Asst. Superintendent of Business Services Belton ISD P.O. Box 269 Belton, TX 76513 Phone: (254) 215-2065 phil.haggerty@bisd.net

#### Matthew Van Valkenburgh

Executive Director of Aviation Killeen-Ft. Hood Regional Airport 8701 S. Clear Creek Rd. Killeen, TX 76541 Phone; (254) 501-8701 mvanvalkenburgh@killeentexas.gov

#### James O'Donley

Regional Manager BNSF Railway-Temple 2100 Barker Blvd. Temple, TX 76501 Phone: (817) 867-6137 James.odonley@bnsf.com

#### Michael Bolin, P.E.

Deputy District Engineer TxDOT Waco District 100 South Loop Dr. Waco, TX 76704 Phone: (254) 867-2740 mchael.bolin@txdot.gov

#### David Lutz

Operations Manager Temple & Central Texas Railway (Patriot Way) 3111 Eberhart Rd. Temple, TX 76504 Phone: (254) 931-9545 David.Lutz@PatriotRail.com



#### Kaylon Page

Project Manager Wheeler Coatings Asphalt (Old Castle Materials) 1320 Arrow Point Dr. Suite 600 Cedar Park, TX 78613 Phone: 903-348-8651 kaylon.page@oldcastlematerials.com

#### **Barry Egbert**

Operations Manager Wheeler Coatings Asphalt (Old Castle Materials) 1320 Arrow Point Dr. Suite 600 Cedar Park, TX 78613 Phone: (512) 694-6915 barry.egbert@oldcastlematerials.com

#### James Tarvin

Operations Manager Wheeler coatings Asphalt (Old Castle Materials) 701 S. Loop 340 Waco, TX 76706 Phone: (254) 752-7557 james.tarvin@oldcastlematerials.com

#### Joe Barber

Manager Wheeler Coatings Asphalt (Old Castle Materials) 1320 Arrow Point Dr, Suite 600 Cedar Park, TX 78613 Phone: (512) 861-7100 jbarber@oldcastlematerials.com

#### **Rex Ross**

General Manager Miller Springs Materials 6218 N. Hwy 317 Belton, TX 76513 Phone: (254) 780-9959 rexross@millerspringsmaterials.com

#### Jim Boultinghouse

Quarry Manager Miller Springs Materials 6218 N. Hwy 317 Belton, TX 76513 Phone: (254) 780-9959 jboultinghouse@prim.com

#### **Rick Lewis**

Area Manager, Belton Operations PSC James Construction Group 5880 W. US 190 Belton, TX 76513 Phone: (254) 939-8610 rlewis@jcgllc.com

#### Michael Smart

Field Service Representative DRS Technologies 7720 Airport Blvd, Building 13 Temple, TX 76502 Phone: (254) 770-3220 mrsmart@drs-rsta.com

#### **Brian Ranly**

Manager, Logistics & Operations Wilsonart Inc. 10535 NW HK Dodgen Loop Temple, TX 76502 Phone: (254) 207-6372 ranlyb@wilsonart.com

#### Jim Butler

General Manager Fikes Wholesale P.O. Box 6115 2828 Industrial Blvd Temple, TX 76501 Phone: (254) 774-1932 jbutler@gpscarriers.com

#### FREIGHT ADVISORY COMMITTEE

#### Jim VonAchen

Director of Transportation Support McLane Company Inc. P.O. Box 6115 2828 Industrial Blvd Temple, TX 76501 Phone: (254) 771-7590 jim.vonachen@mclaneco.com

#### Danny Rimbert

Transportation Manager McLane Company Inc 2828 Industrial Blvd Temple, TX 76501 Phone: (254) 770-2893 danny.rimbert@mclaneco.com

#### Ginger Watkins

Economic Development Director Cameron Industrial Foundation 102 E. First St. Cameron, TX 76520 Phone: (254) 697-4970 gwatkins@cameronindustrialfoundati on.com

#### Kale Driemeier

Planner, Freight and International Trade Section Texas Department of Transportation 125 East 11th St., Austin, TX 78701 Phone: (512) 936-0961 Kale.Driemeier@txdot.gov

#### Justin Morgan

Transportation Planner FHWA-Texas Division J.J. Pickle Federal Building 300 E. 8<sup>th</sup> Street, Suite 826 Austin, TX 78701 Phone: (512) 536-5943 Justin.Morgan@dot.gov



### FREIGHT ADVISORY COMMITTEE

#### **James Mulheron**

Traffic Management Specialist LRC, Transportation Division Fort Hood Fort Hood, TX Phone: (254)553-1921 james.a.mulheron.civ@mail.mil

#### **Daniel Dougherty**

LRC, Transportation Division Fort Hood Fort Hood, TX Phone: (254) 288-4587 daniel.w.dougherty.civ@mail.mil

#### Collin Hill

Location Manger Livestock Nutrition Center 713 B. Industrial Blvd Cameron, TX 76520 Phone: (254) 605-0705 collinh@lnc-online.com



#### **STAFF**

Uryan Nelson MPO Director Phone: (254) 770-2373 Fax: (254) 770-2360 uryan.nelson@ctcog.org

Kendra Coufal Planning Services Manager Phone: (254) 770-2363 Fax: (254) 770-2360 kendra.coufal@ctcog.org

#### James McGill

Regional Planner Phone (254) 770-2366 Fax: (254) 770-2360 james.mcgill@ctcog.org

Helen Owens

Regional Planner Phone (254) 770-2364 Fax: (254) 770-2360 helen.owens@ctcog.org



## Commonly Used Transportation Related Acronyms and Terms

Organizations	Terms
КТМРО	ТМА
Killeen – Temple Metropolitan Planning Organization	Transportation Management Area
ТРРВ (КТМРО)	MAP - 21
Transportation Planning Policy Board	Moving Ahead for Progress in the 21 <sup>st</sup> Century (legislation replaced SAFETEA-LU in July 2012)
ТАС (КТМРО)	SAFETEA – LU
Technical Advisory Committee	Safe, Accountable, Flexible, Efficient Transportation Equity Act
FHWA	MPO
U.S. Department of Transportation Federal Highway Administration	Metropolitan Planning Organization
FTA	UPWP
U.S. Department of Transportation Federal Transit Administration	Unified Planning Work Program
TxDOT	MTP
Texas Department of Transportation	Metropolitan Transportation Plan
TCEQ	TIP
Texas Commission on Environmental Quality	Transportation Improvement Program
TTI	STIP
Texas A&M Transportation Institute	Statewide Transportation Improvement Program
стсод	STP-MM
Central Texas Council of Governments	Surface Transportation Program – Metropolitan Mobility
HCTD or "The HOP"	ТАР
Hill Country Transit District	Transportation Alternatives Program
CTRTAG	UTP
Central Texas Regional Transportation Advisory Group	Unified Transportation Program
BPAC	CMAQ
Bicycle and Pedestrian Advisory Committee	Congestion Mitigation and Air Quality Improvement Program
	UA or UZA
	Urbanized Area
	EJ or "Title VI"
	Environmental Justice
	СМР
	Congestion Management Process
	ITS
	Intelligent Transportation Systems
	NAAQS
	National Ambient Air Quality Standards

A comprehensive listing with definitions is available under Transportation Planning Resources at <u>www.ktmpo.org</u>. Pages 61-65 of the publication "The Transportation Planning Process... is a great resource for commonly used Transportation terms.

## **2045 MTP Project Listing**



# 2045 Metropolitan Transportation Plan Project Listing


				d (2020-2030) Projects with Allocated Funding as of Octobe					Program (Tl	P)		
			Shore Range Fundee	MPO PROPOSITION 1/CATEGORY 2 PROJE			•			• /		
				MPO PROPOSITION T/CATEGORT Z PROJE	CTS (METRU		Prioritized	. <i>.</i>	Estimated	СМР	Environmental	
KTMPO ID	CSJ Number	Project Name	Project Limits	Project Description	Project Score <sup>1</sup>	Project Ranking <sup>1</sup>	List <sup>1</sup>	Estimated Cost	Let Date	Network <sup>2</sup>	Considerations <sup>3</sup>	Funding
C30-03b	0231-02-062	Business US 190 Phase I	FM 1113 (Avenue D) to Constitution Dr	Construction of a raised median and conversion of one travel lane in each direction to a sidewalk/bicycle lane	81.00	4	4	\$10,000,000	2021	Yes	EJ	
W40-04a (1)	2502-01-021	Loop 121 Phase 1a	Lake Rd (FM 439) to US 190	Widen from two lanes to four lanes with a raised median	56.45	14	5	\$28,000,000	2021	Yes	EJ, H, P	Allocation: \$131,150,000
W35-07	0320-06-008	NW Loop 363	Industrial Blvd to Lucius McCelvey Dr	Construct interchange and expand two to four lanes with frontage roads	72.00	3	1	\$45,000,000	2025	Yes	Н	4-year UTP Fiscal Constraint: \$68,585,914
W35-01	0231-19-003	US 190 Bypass	Lampasas County Line to US 190 W of Clarke Rd	Widen from two lanes to four lanes divided and construct interchange	68.27	9	2	\$48,150,000	2025	Yes	L, H,	
				CATEGORY 4 PROJECTS (STATEWI	DE URBAN C	CONNECTIVI	TY)					
KTMPO ID	CSJ Number	Project Name	Project Limits	Project Description	Project Score <sup>1</sup>	Project Ranking <sup>1</sup>	Prioritized List <sup>1</sup>	Estimated Cost	Estimated Let Date	CMP Network <sup>2</sup>	Environmental Considerations <sup>3</sup>	Funding
W45-01	0231-03-152	IH 14 Advanced Traffic Management System	Coryell County Line to FM 3423 (Indian Trail)	Construction of fiber optics, traffic cameras and Dynamic Message Boards	73.33	2	11	\$6,200,000	2021	Yes	EJ, L, H	Allocation: \$6,200,000 4-year UTP Fiscal Constraint: Waco District: \$59,730,508 Brownwood District: \$0
	CATEGORY 7 PROJECTS (SURFACE TRANSPORTATION PROGRAM-METROPOLITAN MOBILITY)											
KTMPO ID	CSJ Number	Project Name	Project Limits	Project Description	Project Score <sup>1</sup>	Project Ranking <sup>1</sup>	Prioritized List <sup>1</sup>	Estimated Cost	Estimated Let Date	CMP Network <sup>2</sup>	Environmental Considerations <sup>3</sup>	Funding
T40-15	0184-03-039 0232-01-053	Adams Ave/Central Ave. Bicycle/Pedestriar Improvements	IH-35 to MLK Jr Blvd (Spur 290)	Installation of ADA compliant sidewalks traveling east on Central Avenue from 31st Street to 3rd Street and west on Adams Avenue from 3rd Street to 31st Street with tapered connections to existing sidewalks at bridges	92.00	2	2	\$1,913,044	2021	Yes	EJ, H	
T40-07a	0909-36-168	Temple Outer Loop West-Phase I	522 ft South of Jupiter Dr to 20 ft North of Riverside Trail	Widen from two to four lane divided roadway with a curb and gutter, Phase 1	64.67	17	4	\$10,298,198	2021	No	Р, Н	Allocation: \$13,770,044 4-year UTP Fiscal Constraint: \$23,549,569
N40-04	0909-36-167	Nolanville City Park Connectivity	Park (North Mesquite) along Ave H to 10th St	Construct ADA compliant sidewalks, ramps, and crosswalks	72.34	6	3	\$1,558,802	2021	No	Р	
				MPO CATEGORY 9 PROJECTS (TRANSPOR	TATION AL	TERNATIVI	E PROGR	RAM)				
KTMPO ID	CSJ Number	Project Name	Project Limits	Project Description	Project Score <sup>1</sup>	Project Ranking <sup>1</sup>	Prioritized List <sup>1</sup>	Estimated Cost	Estimated Let Date	CMP Network <sup>2</sup>	Environmental Considerations <sup>3</sup>	Funding
B45-03	0909-36-169	13th Avenue Sidewalk & Shared Use Path	Main St (SH 317) to Waco Rd (FM 817)	Construct 5 ft sidewalks on the north side of 13th Ave from Main St to Woodall; Transition to 10 ft SUP from Woodall to Waco Rd	72.16	7	4	\$423,611	2022	No	Р	Allocation: \$423,611 4-year UTP Fiscal Constraint: \$1,576,040
			STATEW	/IDE CATEGORY 9 PROJECTS (TRANSPORTA	ATION ALTE	RNATIVE S	SET-ASID	E PROGRA	M)			
KTMPO ID	CSJ Number	Project Name	Project Limits	Project Description	Project Score <sup>1</sup>	Project Ranking <sup>1</sup>	Prioritized List <sup>1</sup>	Estimated Cost	Estimated Let Date	CMP Network <sup>2</sup>	Environmental Considerations <sup>3</sup>	Funding
B40-05	0909-36-163	Belton Hike and Bike Trail Extension South (South Belton Shared Use Path)	IH-35 from FM 436 to Confederate Park Dr	Construct 12 ft wide hike and bike trail. Project will extend along FM 436, IH-35 northbound frontage road and Confederate Park Drive.	N/A	N/A	N/A	\$1,790,571	2021	No	EJ, P	Allocation: \$1,790,571 Fiscal Constraint: n/a
				STATEWIDE CATEGORY 9 PROJECTS (SAF	E ROUTES 1		L PROGR	AM)				
KTMPO ID	CSJ Number	Project Name	Project Limits	Project Description	Project Score <sup>1</sup>	Project Ranking <sup>1</sup>	Prioritized List <sup>1</sup>	Estimated Cost	Estimated Let Date	CMP Network <sup>2</sup>	Environmentai Considerations <sup>3</sup>	Funding
D45-03	0909-36-180	Troy - Mays Middle School SRTS	On Lee Mays Blvd and Luther Curtis Rd to Raymond Mays Middle School	Construct 0.2 miles of accessible sidewalks with crosswalks and ADA ramps.	N/A	N/A	N/A	\$277,571	2021	No	N/A	Allocation: \$277,571 Fiscal Constraint: n/a

	Other Projects											
KTMPO ID	CSJ Number	Project Name	Project Limits	Project Description	Project Score <sup>1</sup>	Project Ranking <sup>1</sup>	Prioritized List <sup>1</sup>	Estimated Cost	Estimated Let Date	CMP Network <sup>2</sup>	Environmental Considerations <sup>3</sup>	Funding
C45-01	3623-01-004	Fort Hood Access Ramps	Old Georgetown Rd to BNSF Railway	Construct exit ramp to Tank Destroyer Blvd and entrance ramp from Old Georgetown Rd	N/A	N/A	N/A	\$5,015,690	2021	N/A		Local Contribution (Cat 3) Allocation: \$5,015,690 Fiscal Constraint: n/a
C30-03b	0231-02-062	Business US 190 Phase I	FM 1113 (Avenue I)) to ( onstitution I)r	Construction of a raised median and conversion of one travel lane in each direction to a sidewalk/bicycle lane	81.00	4	4	\$420,000	2021	Yes	EJ	Cat 10 Allocation: \$420,000 Fiscal Constrain: n/a
	GROUPED PROJECTS											4 Year Total TIP Allocation: \$159,047,487
KTMPO ID	CSJ Number	Project Name	Project Limits	Project Description	FY2019-2022 TIP	FY2021-2024 TIP						*Excludes grouped projects, matches current TIP financial summary
G01-PE	Various CSJs	Preventative Projects	Various Locations	Various Descriptions	\$0	\$0						10 Year Total UTP Fiscal Constraint: \$254,490,702
G03-MT	Various CSJs	Maintenance Projects	Various Locations	Various Descriptions	\$20,009,216	\$16,146,611						MTP 10 Year Short Range Fiscal Constraint: \$49,500,000
G04-BR	Various CSJs	Bridge Projects	Various Locations	Various Descriptions	\$1,400,000	\$10,590,000	1					MTP Long Range Fiscal Constraint: \$405,700,000
G06-SA	Various CSJs	Safety Projects	Various Locations	Various Descriptions	\$2,690,079	\$14,418,916	]					

## Proposed Roadway, Transportation Choices/Livability, Transit, and Preventative Maintenance Projects

				ROADWAY PRO	OJECTS							
KTMPO ID	CSJ Number	Project Name	Project Limits	Project Description	Project Score <sup>1</sup>	Project Ranking <sup>1</sup>	Prioritized List <sup>1</sup>	Estimated Cost	Estimated Let Date	CMP Network <sup>2</sup>	Environmental Considerations <sup>3</sup>	
W30-17	1835-01-026	FM 93 Phase 1 and 2	SH 317 to Wheat Rd	Widen from 2 to 4 lane roadway with a bike lane and 6 ft sidewalks	64.81	16	3	\$8,794,843	2025/2026	Yes	EJ, H, P	
T40-07b	0909-36-174	Temple Outer Loop West Phase II	454 ft South of Dove Meadow Blvd to IH-35 S	Widen from 2 to 4 lane divided roadway with a curb and gutter; includes hike and bike trail and bike dedicated lanes to incorporate multimodal transportation	64.67	17	4	\$9,701,802	2027	No	Р, Н	
K30-13	0909-36-175 0909-36-172	Chaparral Rd	SH 195 to FM 3481 (Stillhouse Hollow Lake Rd)	Reconstruct and widen roadway from 2 to 4 lane divided roadway with bicycle/pedestrian facilities.	59.99	27	5	\$23,000,000	2023	No	EJ, H	
D40-01	N/A	North Waco Rd (Old 81)	West Main St to West Big Elm Rd	Widen from 2 to 4 lanes, with curb, gutter, and bridge improvements	52.64	44	6	\$4,600,000	TBD	No		Years 5-10 Sho UTP 10-Year
H30-05	0909-36-171	Warriors Path Upgrade	FM 2410 (Knights Way) to Old Nolanville Rd	Create a two lane road section with a curb, gutter, and left turn lane at a future school; 6 ft sidewalk on west side and a 10 ft wide hike and bike path on east side	48.17	50	7	\$8,968,950	2025	No	н	Av
N40-03	N/A	Old Nolanville Road Bridge Expansion and Bike/Pedestrian Project	Bridge on Old Nolanville Rd to US 190/IH 14	Reconstruct bridge on Old Nolanville Road and add multi-use trail system to connect to existing trail system.	49.84	46	8	\$1,602,700	TBD	No		<ul> <li>*Available = UTF Rang</li> </ul>
S40-03	N/A	Salado West Village Road Capacity and Enhancement Project	Thomas Arnold Rd to IH-35	Widen roadway, add turn lanes and bicycle/pedestrian facilities	36.45	66	9	\$300,500	2028	No		
W25-02	0184-02-055		SH 317 to Lake Belton Bridge	Widen from 2 to 4 lane divided roadway	71.63	5	13	\$36,715,000	2026	No	Р	-
T15-06k	0015-14-109	IH 35	US 190/IH 14 to Loop 363	Reconstruct and widen to 8 lanes	78.27	1	10	\$129,700,000	2029	Yes	EJ, H	
C35-02ab <sup>5</sup>	0724-01-055	FM 116 Railroad Underpass	S Main (through existing parking facility) to Ave B	Create an underpass at the existing BNSF railroad with sidewalks	71.73	4	12	\$13,470,000	2023	Yes	EJ	
W35-04	N/A	FM 439	Roy Reynolds Drive to FM 3219	Widen from 4 to 6 lanes	70.27	6	14	\$11,539,000	2027	No	EJ	-
H45-03	0184-02-055	TEM 3481 (Stillhouse Lake Rd) Phase 1	Prospector Trail to Proposed Chaprarral Rd Intersection	Widen roadway from 2 to 4 lanes with a continous center turn lane and sidewalks	69.33	7	15	\$6,566,500	2026/2027	No	H, ARZ, P	-
W30-23	0184-04-051		FM 1741 to FM 436	Upgrade to 4 lane freeway with continous frontage roads and grade separation at MLK Blvd	68.36	8	16	\$16,784,000	2025	Yes	EJ	-
C30-03a	N/A	Business US 190 - Phase II	FM 1113 (Ave D) to FM 116 South	Convert the center turn lane to a controlled left turn lane with raised median, maintain the two existing travel lanes, add curb, gutter, and bike lanes on both sides of the roadway, 6 ft sidewalk on the south side and pedestrian crossings with curb ramps at street intersections	68.16	10	17	\$7,400,000	2022	Yes	EJ	
W35-08	N/A	FM 93	FM 1741 to SH 95	Widen from 2 to 4 lanes, provide for a raised median and construct grade separation at UP RR	66.44	11	18	\$12,588,000	TBD	Yes	н	
H45-01	N/A		Cedar Knob Rd to Warriors Path	Widen from 2 to 4 lanes with a continous turn lane, curb, gutter and sidewalks	66.35	12	19	\$5,561,600	TBD			
W30-13 W30-21	N/A N/A		FM 1670 to IH-35 Intersection of Loop 363 and FM 2305 (Adams	Widen from 2 to 4 lane divided roadway Reconstruct interchange at FM 2305 (Adams Ave) and Loop 363	65.99 65.45	13	20 21	\$3,147,000 \$18,000,000	TBD TBD	No Yes	EJ P	-
K40-24	N/A	Reconfiguration Featherline Dr	Ave) Stagecoach Rd to Chaparral Rd	Widen from two to four lanes with a center turn lane and roundabouts at Featherline Rd and	65.00	15	22	\$9,000,000	2025	No	EJ	1
H15-01	N/A	FM 3423 (Indian Trail)	Business 190 (VMB) to US 190/IH-14	Stagecoach Rd and Stagecoach Rd at W.S. Young Dr Construct an urban cross-section roadway with sidewalks, median and pedestrian enhancements within the appropriate context sensitive cross section	64.55	18	23	\$3,391,800	TBD	No		Years 11-25 Lon
T35-36a	N/A	S 1st Street/Spur 290 Improvements	SE Loop 363 to Ave M	Widen from 4 lane undivided to 4 lane divided roadway with a curb, gutter and hike and bike trails to incorporate multimodal design	64.45	19	24	\$8,500,000	TBD	Yes	EJ	_ MTP Long Rang A
K40-11	N/A	WS Young Dr	Mall Dr to AJ Hall Blvd	Add turn lane and relocate traffic signal at Mall Dr to AJ Hall Blvd	64.09	20	25	\$4,889,549	TBD	Yes	EJ	-
N40-06	N/A	INGIANVILLE Railroad ( rossing Safety	Pleasant Hill Cemetary Rd to Jack Rabbit Road (4 RR Crossings)	Upgrade crossings for better connections and safety	63.18	21	26	\$500,000	TBD	No		
D40-03	N/A	Old TX 81 - Phase I	FM 1237 to Loves Overpass	Widen roadway from 2 to 4 lanes with bicycle lanes, a curb and gutter	61.55	22	27	\$3,500,000	TBD	No	н	
H45-04	N/A	FM 3481 (Stillhouse Lake Rd) Phase 2	Proposed Chaparral Rd Intersection to South City Limits	Widen roadway from 2 to 4 lanes with a continuous center turn lane and sidewalks	60.84	24	28	\$6,306,620	TBD	No	H, ARZ, P	
К40-16	N/A	East Trimmier Rd Improvements	Stagecoach Rd to Chaparral Rd	Widen roadway from 2 to 4 lanes with a continuous center turn lane, sidewalks and bicycle lanes	60.84	23	29	\$7,000,000	TBD	No	EJ	
H30-01	N/A	Business US 190 (Veterans Memorial Blvd)	N Roy Reynolds to US 190/IH-14	Reduce roadway profile, install curb and gutter; add access management/driveway control, drainage improvements, sidewalks, medians and other context sensitive solutions	60.19	26	30	\$5,000,000	TBD	No	EJ, L, H	
B40-10	N/A	FM 1670	US 190 to Three Creeks Blvd	Widen from 2 to 4 lane roadway with a 10 ft hike and bike trail	59.45	28	31	\$5,643,360	TBD	No	EJ, H	
W35-02	N/A		Intersection of SH 195 at FM 3470 (Stan Schlueter Loop)	Upgrade interchange	59.17	29	32	\$52,450,000	TBD	Yes	EJ	
T45-16	N/A	S 1st Street Extension	Loop 363/US 190 to Blackland Rd	Constuct arterial thoroughfare with street trees, sidewalks and bike lanes.	58.49	30	33	\$10,830,000	2020	No		
K25-04	N/A	SH 195 Overpass	At Business 190	Construct grade separation over Business 190 and BNSF RR	58.35	31	34	\$20,000,000	TBD	Yes	EJ	

## $D \cap A \cap M / A V D D \cap I \in C T c^7$



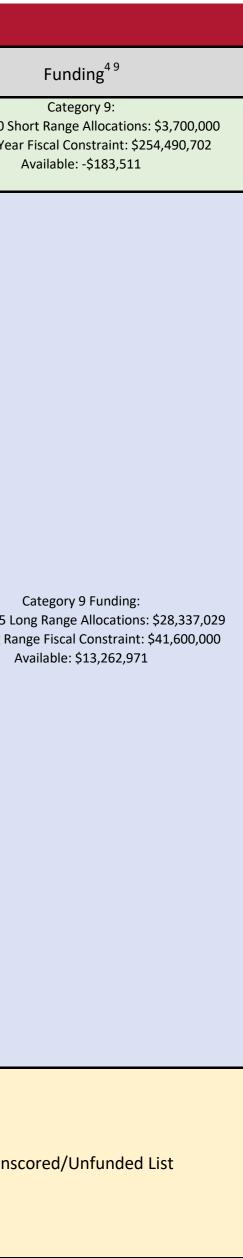
B40-11	N/A	FM 2271 (Lake to Lake Road)	FM 1670 to FM 2271	Construct 4 lane roadway with 10 ft wide trail	57.74	32	35	\$49,700,000	TBD	No	EJ, H, P	
T45-15	N/A	Temple Outer Loop - East	IH-35 N to FM 93 at Business 190	Construct a 4 lane divided roadway with a curb and gutter; includes hike and bike trail	57.34	33	36	\$74,000,000	2023	No	EJ	
1 10 10	,,,			and dedicated bike lanes to incorporate multimodal transportation	57.61			<i></i> ,,,,,,,,,,,,,,,,,,,,,,,,,,,,,,,,,,,				-
B40-07	N/A	Connell St	US 190/IH-14 to Loop 121	Widen from 2 to 4 lanes with center turn lane and 5 ft wide sidewalks	56.64	34	37	\$5,244,000	TBD	No	EJ	
W35-09	N/A	FM 93	SH 95 to SH 36	Widen from 2 to 4 lanes, provide for a raised median	56.37	35	38	\$5,245,000	TBD	Yes	EJ	-
K40-26	N/A	Cunningham Rd	US 190/IH-14 to Little Nolan Rd	Construct and widen from 2 to 4 lane road with shoulder, median turn lane, bike and pedestrian facilities	56.27	36	39	\$7,817,350	TBD	No	EJ	
К40-03	N/A	FM 3470 Extension	SH 201 (Clear Creek Rd) to US 190 Bypass	Construct 4 lane FM Road with continuous turn lane and shoulders	56.17	37	40	\$15,000,000	TBD	No	н	
H45-02	N/A	E FM 2410 (E Knights Way) Phase 2	Warriors Path to Rummel Rd	Construct 4 lane FM Road with continuous turn lane and shoulders	55.84	38	41	\$5,149,800	TBD	No	L	
K40-17	N/A	Trimmier Rd Improvements	Stagecoach Rd to Chaparral Rd	Widen from 2 to 4 lanes with a median	55.34	39	42	\$7,900,000	TBD	No	EJ, P	
K30-23	N/A	Jasper Bridge Expansion	S Florence Rd to Jasper Dr	Construct 8 lane overpass with pedestrian improvements and turnarounds	54.99	40	43	\$24,628,150	TBD	No	EJ	7
K25-05	N/A	Florence Rd	Elms Rd to Jasper Dr	Widen from 2 to 5 lanes with curb and gutter	54.72	41	44	\$6,292,450	TBD	No	EJ	
B40-08	N/A	Sparta Rd	Loop 121 to Dunn's Canyon Rd	Construct protected turn lane with 10 ft wide hike and bike trail	54.46	42	45	\$2,080,000	TBD	No	H, P	
W35-05	N/A	SH 195 at US 190/IH 14	At SH 195	Upgrade interchange	54.36	43	46	\$52,450,000	TBD	Yes	EJ	
T15-02	N/A	Kegley Rd (Phase 2)		Widen and add a middle turn lane, curb and gutter; includes 12 ft shared use path and will incorporate multimodal design	51.63	45	47	\$3,800,000	TBD	No	н	1
T45-13	N/A	Little River Rd	SE HK Dodgen Loop to FM 93	Reconstruct two lane arterial roadway with a center-turn lane, bike lanes, and 6 ft sidewalks	49.84	46	48	\$12,888,000	TBD	No	EJ	
K40-25	N/A	Bunny Trail/SH 201 (Clear Creek Rd) Traff Signal	ic Intersection of Bunny Trail and SH 201 (Clear Creek Rd)	Install traffic signal	49.36	48	49	\$190,000	TBD	Yes	EJ	
W35-03	N/A	SH 195	FM 3470 (Stan Schlueter Loop) to Chaparral Rd	Reconstruct to a 4 lane freeway with frontage roads	48.45	49	50	\$39,862,000	TBD	Yes	EJ, H	
B40-02	N/A	Southwest Parkway	Loop 121 to W Ave O	Construct 2 lane roadway with center turn lane	48.10	51	51	\$4,200,500	TBD	No		
N45-01	N/A	FM 439 Roundabout	Intersection of Main St (FM 439 Spur) and Avenue I	Construction of a roundabout	47.83	52	52	\$10,000,000	2022	No		Regionally S
T45-11	N/A	East Young Ave	Lower Troy Rd to Loop 363	Reconstruct and realign roadway from 2 to 4 lanes with a 6 ft wide sidewalk, and a center turn lane.	47.50	53	53	\$3,940,000	2023	No	EJ	
K40-06	N/A	FM 2484	SH 195 to IH-35	Widen from 2 to 4 lane divided roadway	45.08	54	54	\$35,000,000	TBD	No	H, ARZ, P	1
B30-02	N/A	Shanklin Rd West - Outer Loop	IH-35 to E end of Three Creeks subdivision	Construct 4 lane roadway	44.82	55	55	\$10,820,000	TBD	No		1
B40-09	N/A	West Avenue D	Loop 121 to Wheat Rd	Construct 2 lane roadway with sidewalks and bike lanes	44.09	56	56	\$4,918,500	TBD	No	EJ	
N45-03	N/A	Nola Ruth Reconfiguration	Intersection of Nola Ruth Blvd at US 190/IH-14	Improve intersection to enhance safety	43.84	57	57	\$10,000,000	2025	No		
B30-03	N/A	Belton Outer Loop East	IH-35 at Shanklin Rd to FM 436	Construct 2 lane roadway with shoulder	43.46	58	58	\$12,060,000	TBD	No		
B40-01	N/A	Huey Dr	Washington Dr to IH-35 Frontage Rd	Construct 2 lane roadway with a center turn lane	42.92	59	59	\$2,615,000	TBD	No	EJ	
T45-17	N/A	Azalea Dr	Lowes Dr to S 1st St Future Extension	Construct new 2 lane roadway with a continous center turn lane, 5 ft bike lanes, and 6 ft sidewalks	42.50	60	60	\$4,975,000	2020	No	EJ	
B30-01	N/A	George Wilson Extension	FM 93 at George Wilson Rd to FM 439	Construct 2 lane roadway with shoulder	42.19	61	61	\$1,386,984	TBD	No	EJ	
H30-03	N/A	FM 3219	Veterans Memorial Blvd/Business 190 to FM 439	Widen from 2 to 4 lane divided roadway	42.10	62	62	\$8,000,000	TBD	No	L,H	
B45-08	N/A	Mesquite Rd Improvements	IH-35 Frontage Rd to Shanklin Rd	Widen to 2 lanes with a curb, gutter, shoulders, bicycle lanes, and a 6 ft wide sidewalk on both sides	41.50	63	63	\$3,591,000	2020	No	н	
N45-02	N/A	FM 439 Shoulder Improvements & Bike Lanes	N 38th St to Sparta Rd	Construct a continuous shoulder and bicycle lane	38.17	64	64	\$1,600,000	2020	Yes	EJ, P	
N40-07	N/A	Warrior's Path Extension Phase I	Old Nolanville Rd to US 190/IH-14	Extend Warriors Path to US 190/IH -14	38.08	65	65	\$5,703,255	TBD	No	Н	1
T45-10	N/A	East Ave C	14th St to 24th St	Reconstruct roadway to 2 lanes and add bicycle lanes, sidewalks, lighting, and landscaping.	35.17	67	66	\$2,630,000	2023	No	EJ	
T45-12	N/A	Lake Pointe Dr	SH 317 to Clinite Grove Blvd (Future Collector)	Construct 2 lane roadway with bike lanes and sidewalks	33.49	68	67	\$4,000,000	2023	No		
T45-14	N/A	Lower Troy Rd	East Young Ave to Loop 363	Reconstruct roadway to 2 lanes with a continuous center-turn lane and 6 ft sidewalks	29.33	69	68	\$6,920,000	2023	No	EJ	



H40-03 <sup>6</sup>	N/A	Chaparral Rd	FM 3481 to Killeen City Limits on Chaparral Rd	Widen and straighten roadway and construct hike and bike trail	N/A	N/A	N/A	N/A	N/A	No	н	
C25-02	N/A	FM 1113	Signal Light at FM 116/Ave B to Summers Rd	Widen from 2 to 4 lanes with ADA-compliant sidewalks	N/A	N/A	N/A	N/A	N/A	No	Н	
C25-04	N/A	North Side Loop	IEM 1113 TO EM 116	Widen from 2 to 4 lanes with raised median curb and gutter with enclosed storm drainage	N/A	N/A	N/A	N/A	N/A	No	_	
C40-01	N/A	FM 116 South	IL ODDERAS LOVE LITV LIMITS TO SH 701	Upgrade Ivy Gap Rd and Ivy Mountain Rd to FM status, widen roadway from 2 to 5 lanes with curb and gutter	N/A	N/A	N/A	N/A	N/A	No	EJ, L, H, ARZ	
H40-04	N/A	E FM 2410		Expand roadway to include curb and gutter, access management control, turning lanes, drainage improvements, and context sensitive solutions	N/A	N/A	N/A	N/A	N/A	No	EJ, L, H	
N40-08	N/A	Warrior's Path Extension Phase II	US 190 to FM 439	Construct 2 lane roadway	N/A	N/A	N/A	N/A	N/A	No	_	
N40-10	N/A	FM 439 Safety Improvements	FM 439 at Lonesome Oak Dr	Add turning lane, shoulder expansion and possible traffic signals/signs	N/A	N/A	N/A	N/A	N/A	No	_	
W30-06	N/A	Killeen Airport Entrance	SH 201 at Killeen Airport Entrance	Construct interchange	N/A	N/A	N/A	N/A	N/A	Yes	EJ, H	
W40-04a2	N/A	Loop 121 Phase 1b		Widen from 2 to 4 lane divided roadway with a raised median	N/A	N/A	N/A	N/A	N/A	Yes	EJ, H, P	
W40-04b	N/A	Loop 121 Phase 2	IH-35 to FM 436	Widen from 2 to 4 lane divided roadway with bicycle and pedestrian improvements	N/A	N/A	N/A	N/A	N/A	No	EJ, H, P	



				TRANSPORTATION CHOICES/	<i><b>LIVABILITY</b></i>	PROJECTS	8					
KTMPO ID	CSJ Number	Project Name	Project Limits	Project Description	Project Score <sup>1</sup>	Project Ranking <sup>1</sup>	Prioritized List <sup>1</sup>	Estimated Cost	Estimated Let Date	CMP Network <sup>2</sup>	Environmental Considerations <sup>3</sup>	
T40-13	0909-36-173	Temple's Georgetown Rails to Trails	S 5th St to FM 93	Construct 10 ft wide hike and bike trail	84.73	3	2	\$2,000,000	2026	No	EJ, H, P	Years 5-10 Shor UTP 10-Year F
D40-02	N/A	North Waco Rd (Old 81) - Sidewalk	West Main St to West Big Elm	Construct 10' wide bicycle and pedestrian facility	69.02	11	5	\$1,700,000	2027	No		Av
K45-01	N/A	Heritage Oaks Hike & Bike Trail Segment 2	Siltstone Dr to Fawn Dr	Construct shared use path for bicyclists and pedestrians	58.57	26	6	\$1,200,000	2020	No	EJ	
S40-02	N/A	Salado Creek Off-Road Trail: Pace Park	Pace Park along Pace Park Rd	Construct 10 ft wide trail	57.44	27	7	\$199,965	TBD	No	ARZ, ES, P	
B45-01	N/A	Belton's Georgetown Rails to Trails	E Ave B to Leon River Bridge	Construct 10 ft wide shared use path to connect KTMPO projects B40-05 and T40-13	86.01	2	8	\$2,040,000	TBD	No	EJ, H	
T45-02	N/A	Downtown Sidewalks - 1st and 3rd St	Mayborn Civic Center to Ave F	Construct and repair sidewalks with ADA-compliance ramps, crosswalks and landscaping	75.42	4	9	\$2,720,000	TBD	Yes	EJ, P, H	
B45-02		6th Ave Sidewalk & Shared Use Path	Main St (SH 317) to IH 35 Frontage Rd	Construct 6 ft wide sidewalk on north side of 6th Ave, 10 ft wide SUP on the south side and relocate utilities underground.	73.44	5	10	\$6,000,000	TBD	Yes	EJ, L	
B45-05	N/A	Commerce/Industrial Shared Use Path	ISparta Rd to Main St (SH 317)	Construct 10 ft wide shared use path on east side of Commerce St and north side of Industrial Park Rd; provide curb and gutter along Commerce St	72.15	8	11	\$1,233,333	TBD	No	н	
B40-12	N/A	Belton Hike and Bike Trail Extension Southwest	Confederate Park to Nolan Creek Pedestrian Bridge	Construct 10 ft wide hike and bike trail	71.08	9	12	\$3,252,480	TBD	No	EJ, H, P	
T45-03	N/A	E Central Sidewalks	MLK Dr to N. 22nd St	Construct 6 ft wide sidewalks, repair existing sidewalks with crosswalks and landscaping.	69.29	10	13	\$600,000	TBD	No	EJ, P	
B45-04	N/A	Beal St Sidewalk	E 24th Ave to E 6th St	Construct 5 ft sidewalk on east side from E. 24th Ave to Downing St, construct 5 ft sidewalk on both sides from E 13th Ave to Railroad Track, and construct 5 ft sidewalk on west side from Railroad Track to E. 6th Ave with bicycle signage along entire project	69	12	14	\$282,500	TBD	No	EJ, P	
T45-08	N/A	West Adams Sidewalks		Construct 6 ft wide sidewalk	68.71	13	15	\$950,000	TBD	Yes	EJ	Ca Years 11-25 Long
T45-06	N/A	South Pea Ridge Greenbelt Trail	W Adams Ave (FM 2305) to Poison Oak Rd	Construct 8 ft wide trail along linear park east of S Pea Ridge Rd and through Von Rosenberg Park	66.57	14	16	\$1,680,000	2023	No	Р	MTP Long Rang
T40-25	N/A	Bird Creek Interceptor Trail	N side of Lions Community Park to Midway Dr (near Bonham Middle School)	Construct 8 ft wide trail	66.43	15	17	\$375,000	TBD	No	Р	
B45-07	N/A	Avenue H Sidewalk/Rd Improvements	IMain St (SH 317) to Saunders St	Construct 5' wide sidewalk on north side of Ave H with Bicycle Signage and reconstruct roadway and widen to 2 lanes from Connell St. to Saunders St.	66	16	18	\$429,167	TBD	No	EJ	
T45-09	N/A	Apache Dr Sidewalks	W Adams Ave (FM 2305) to Gila Trail	Construct 6 ft. wide sidewalks and crosswalks	65.84	17	19	\$325,000	2023	No	EJ	
	N/A	Temple Lake Park Connection		Construct 8 ft wide hike and bike trail	64.56	18	20	\$2,640,000	2023	No	Р	
T25-05	N/A	FM 2271 Trail		Construct 8 ft wide trail	63.88	19	21	\$950,000	TBD	Yes	Н, Р	
T45-04	N/A	Friars Creek Trail	Friars Creek Trail Terminus to S 1st St Future Extension	Construct 10 ft wide hike and bike trail to extend and connect to existing trail sections	63.85	20	22	\$500,000	2023	No		
N40-05	N/A	FM 439 Spur Connectivity		Construct 10 ft wide sidewalk, ADA ramps and crosswalks, improve shoulders at Main St	63.71	21	23	\$967,500	TBD	No		
T45-01	N/A	Canyon Creek Trail	· · ·	Construct 8 ft hike and bike trail	62.58	22	24	\$720,000	2023	No	Р	
S40-01	N/A	Salado Creek Shared Use Path - Royal St	-	Construct alternate transportation route consisting of shared-use path for bicyclists and pedestrians	62.42	23	25	\$368,959	TBD	No	ARZ, H, ES	
T45-05	N/A	Hickory Rd Sidewalk	Midway Dr to Aspen Trail	Construct 6 ft sidewalk with crosswalks	61.43	24	26	\$500,000	TBD	No	Р	
B45-06	N/A	Central Ave Sidewalk & Traffic Signals	IMain St (SH 317) to Pearl St	Upgrade to a 5 ft wide sidewalk on north side of Central Ave and install pedestrian crossing infrastructure at intersection of Main St (SH 317) to Pearl St.	59.29	25	27	\$403,125	TBD	No		
N40-09	N/A	Pleasant Hill Rd	Lonesome Oak Dr to Ave I	Construct Class 2, buffered on-street bike lane	N/A	N/A	N/A	\$500,000	N/A	No	Н	
N40-11	N/A	Nolan Creek Off System Trail	Crossing	Construct 10 ft multi-use trail bordering Nolan Creek	N/A	N/A	N/A	N/A	N/A	No	Н	
N40-12	N/A	Jack Rabbit Road Bike Thoroughfare	School	Add Class 2 Bike Lanes on system	N/A	N/A	N/A	N/A	N/A	No		Unsco
N40-13	N/A	Wild Wood Trail	Lonesome Oak Dr to Ave I	Construct an 8 ft wide multi use trail	N/A	N/A	N/A	\$400,000	N/A	No		011300
S40-04b <sup>1</sup>	N/A	Main St Sidewalks Phase 2	College Hill Dr to Salado Plaza Dr	Main St improvements to include pavement widening, bike paths, drainage improvements.	N/A	N/A	N/A	\$2,223,044	N/A	No	H, ARZ, ES	
K40-21b	N/A	Heritage Oaks Hike & Bike Trail Segment 5	Chaparral Rd @ Rosewood Dr to USACE Property	Construct shared use path for bicyclists and pedestrians	N/A	N/A	N/A	\$1,300,000	N/A	No	EJ, ARZ	



				TRANSIT PRO	DJECTS							
KTMPO ID	CSJ Number	Project Name	Project Limits	Project Description	Project Score <sup>1</sup>	Project Ranking <sup>1</sup>	Prioritized List <sup>1</sup>	Estimated Cost	Estimated Let Date	CMP Network <sup>2</sup>	Environmental Considerations <sup>3</sup>	
N/A	N/A	N/A	N/A	N/A	N/A	N/A	N/A	N/A	N/A	N/A	N/A	
			GROUF	PED PROJECTS								
			Short Ra	ange Funded (2019-2028)								
KTMPO ID		Project Name	Description			Funding						
G01-PE	Preventative Proje		Various Locations			Short Range						
G03-MT	Maintenance Proje	ects	Various Locations	Grouped CSJ Placeholder		Funding:						
G04-BR	Bridge Projects		Various Locations			\$165,803,999						
G06-SA	Safety Projects		Various Locations			<i><i><i>x</i><sup>1</sup>00,000,777</i></i>						
	_			ange Funded (2029-2045)								
KTMPO ID		Project Name	Description			Funding						
G01-PE	Preventative Proje	ects	Various Locations									
G03-MT	Maintenance Proje	ects	Various Locations									
G04-BR	Bridge Projects		Various Locations	Grouped CSJ Placeholder		Long Range Funding: \$295,989,993						
G06-SA	Safety Projects		Various Locations				g: ,999 ng funding:					

### Notes:

<sup>1</sup>Project score, project ranking and prioritized list is based on the scoring criteria at the time those projects were selected for funding.

<sup>2</sup>CMP network is based on the network when that project was selected for funding and/or when project was submitted to KTMPO.

<sup>3</sup>Environmental considerations is based on the environmental conditions when that project was selected for funding and/or when project was submitted to KTMPO. Use key below for identification purposes.

	Environemntal Considerations									
Symbol										
EJ	Environmental Justice Community of Concern									
L	Landfill									
Н	Cemeteries, Archaeological Sites, Historical Markers									
ARZ	Aquifer Recharge Zone									
ES	Endangered Species									
Р	Park									

<sup>4</sup>Fiscal Constraints are determined by inputs into the TRENDS model as approved on March . Short range funding is estimated funding for FY2019-2028 and Long Range Funding is estimated funding for FY2029-2045

<sup>5</sup>Project is a combination between C35-02a and C35-02b. Projecct C35-02b was the top prioritized livability project.

<sup>6</sup>Project H40-03 Chaparral Rd original score, project ranking, and prioritized list order was 60.51, 25 and 30 respectively.

<sup>7</sup>KTMPO received a total of 69 roadway projects with an estimated total cost of \$1,008,785,911. Roadway prioritized list was recommended by TAC on November 28, 2018. During this process, five bonus points, each submitting entities' top roadway project was moved to the top of the list. The order was based on the total number of points for those top roadway projects. All remaining projects were ranked list since K30-13 overlaps with this project. Each change was discussed and agreed to during the 11/28/2018 TAC meeting. Prioritize list is not the order of funding and allocation of funds is based on various factors such as but not limited to project readiness, funding availability and project need. During discussion, it was decided that project T15-06k will retain its rank, however, this project will be skipped if this project is a candidate for funds.

<sup>8</sup>Note: KTMPO recieved a total of 27 livability projects with an estimated total cost of \$34,939,442. Livability ranked list was recommended by TAC on November 28, 2018. During this process, five bonus points were given to projects that were deemed a priority by BPAC (C35-02b, T40-13, N40-04, B45-05). Bonus points were given to projects that were deemed a priority by BPAC (C35-02b, T40-13, N40-04, B45-05). Bonus points were proposed to projects that were deemed a priority by BPAC (C35-02b, T40-13, N40-04, B45-05). Bonus points were given to projects that were deemed a priority by BPAC (C35-02b, T40-13, N40-04, B45-05). Bonus points were given to projects that were deemed a priority by BPAC (C35-02b, T40-13, N40-04, B45-05). Bonus points were given to project that were deemed a priority by BPAC (C35-02b, T40-13, N40-04, B45-05). Bonus points were given to project that were deemed a priority by BPAC (C35-02b, T40-13, N40-04, B45-05). Bonus points were given to project that were deemed a priority by BPAC (C35-02b, T40-13, N40-04, B45-05). Bonus points were given to project that were deemed a priority by BPAC (C35-02b, T40-13, N40-04, B45-05). Bonus points were given to project that were deemed a priority by BPAC (C35-02b, T40-13, N40-04, B45-05). Bonus points were given to project that were deemed a priority by BPAC (C35-02b, T40-13, N40-04, B45-05). Bonus points were given to project that were deemed a priority by BPAC (C35-02b, T40-13, N40-04, B45-05). Bonus points were given to project that were deemed a priority by BPAC (C35-02b, T40-13, N40-04, B45-05). Bonus points were given to project that were deemed a priority by BPAC (C35-02b, T40-13, N40-04, B45-05). Bonus points were given to project that were deemed a priority by BPAC (C35-02b, T40-13, N40-04, B45-05). Bonus points were given to project that were deemed a priority by BPAC (C35-02b, T40-13, N40-04, B45-05). Bonus points were given to project 2018 along these routes. Crash rates were calculated based on data from 2013-2017. Project B45-03 recieved four bonus points as discussed by TAC at the November 28, 2018 meeting. Project was a BPAC priority route. After bonus points were assigned each submitting entities top livability project was moved to the top of the list. Each submitting entites top priority livability, and project need.

### MTP Amendment Dates

July 17, 2019\* September 18, 2019\* October 23, 2019 February 19, 2020\*

April 15, 2020 September 16, 2020

\* Administrative Amendments

#### <sup>9</sup>Funding/Fiscal Constraint Notes (Cat 2, 7, 9, 11):

Short Range funding amounts (0-10 years) come from the latest TxDOT Unified Transportation Plan (UTP). Long Range funding amounts (10-15 years) are determined by outputs from the TRENDS model (see note <sup>4</sup>)

How projects in the list are funded:

White - Projects in the TIP are listed first, their total estimated cost is deducted from the total UTP fiscal constraint. Green - The remaining UTP funding is then allocated to the next highest ranked projects from both the Roadway and Livability tracks until the funding cap is reached. Green colored projects are projected to receive funding within the first 10 years of the planning period. Blue - Projects following the Short Range funding section are allocated funds from the estimated Long Range MTP funding from highest ranking on down until the funding cap is reached. Blue projects are projected to receive funding during the last 15 years of the planning period. Orange - When all estimated funding sources have been exhauseted, any remaining projects are listed from high to low in the Regionally Significant Unfunded list. Orange projects are NOT projected to receive funding during the planning period Yellow - Projects that are unscored are listed at the bottom of each section and have no estimated timetable for receiving funding.

Note of Roadway vs Livability Tracks: Projects in the Livability Track are allocated funding from the latest Category 9 funding estimates only. Porjects in the Roadway Track are allocated funding from the latest Category 2 and Category 7 estimates.

Current UTP Estimates by Category (2021-2030): Category 2 - \$189,232,733 Category 7 - \$61,317,869 Category 9 - \$3,940,100

Current MTP Estimates by Category (2030-2045): Category 2 - \$115,800,000 Category 7 - \$216,900,000 Category 9 - \$41,600,000 Cateogry 11 - \$31,400,000

\*Note - funding for projects in this list is not guranteed unless the project is listed in the TIP, all other project funding is subject to change

## Funding<sup>4</sup>



			2045	Metropolitan Transportat	ion Plaı	n Proj	ect Li	sting				
				MTP LET PROJECTS THAT AR	E STILL ACT	IVE						
KTMPO ID	CSJ Number	Project Name	Project Limits	Project Description	Project Score <sup>1</sup>	Project Ranking <sup>1</sup>	Prioritized List <sup>1</sup>	Estimated Cost	Estimated Let Date	CMP Network <sup>2</sup>	Environmental Considerations <sup>3</sup>	Funding Amounts
H15-02b	2304-02-036 2304- 02-040	FM 2410	Roy Reynolds Dr to Commercial Dr	Widen from 2 to 4 lane roadway with sidewalks, median and turn lanes incorporating context sensitive design	N/A	N/A	N/A	\$8,800,000	2016	Yes	N/A	FY15-FY17 MPO Proposition 1:
W40-02	0231-03-143	US 190	1.0 mi W of FM 2410 to FM 3423 (Indian Trail)	Widen main lanes from 4 to 6 lane divided freeway and ramp alignments	N/A	1	N/A	\$9,000,000	2018	Yes	N/A	\$17,800,000
W40-06	0231-03-145 0231-04-061	US 190	Knights Way to FM 2410 in W Belton	Widen main lanes from 4 to 6 lane divided freeway and ramp alignments	87.45	1	1	\$39,000,000	2019	Yes	Н	FY18-20 Category 2: \$74,000,000
W40-05	0231-04-060	US 190	FM 2410 in W Belton to IH-35	Widen main lanes from 4 to 6 lanes and resurface	83.79	3	3	\$35,000,000	2020	Yes	EJ	
W40-03	0231-03-146	US 190 Turnaround	At Clear Creek Rd	Roadway reconfiguration to improve turning movements (Turnaround)	42.11	42	6	\$4,000,000	2018	No	EJ	FY18-20 Category 2 Funds (\$2,100,000) and Category 7 Funds (\$1,900,000): \$4,000,000
W35-12	0185-01-030	US 190 (Rogers Relief Route)	2.0 mi S of FM 436 in Heidenheimer to Milam County Line	Widen from 2 to 4 lane divided rural highway	45.56	36	38	\$62,800,000	2020	Yes	н	FY19 Category 4 Funds: \$62,800,000
H40-02	0909-36-153	Traffic Circle at Commercial Dr	Intersection of Commercial Dr and Heights Dr	Construct traffic circle at intersection of Commercial Dr and Heights Dr	40	6	5	\$489,249	2018	No	EJ	
K30-02	0909-36-156	Rosewood Dr Extension	Riverstone Dr to Chaparral Dr	Construction of a 4 lane roadway with center median and an off-system bridge	38	4	6	\$7,965,049	2018	No	EJ, ARZ	EV1E 17 Catagory 7 Euroday
N40-01	2057-01-009	Main St Connectivity	Ave I to US 190 Frontage Rd	Construct ADA bicycle and pedestrian pathways along Main St and under US 190	31	3	3	\$596,386	2018	No	N/A	- FY15-17 Category 7 Funds: \$15,530,684
T35-24	0909-36-155	Prairie View Road Enhancements	W of SH 317 to N Pea Ridge Rd	Construction of a 4 lane roadway, aligning FM 2483 to Prairie View Rd with a signalized intersection	39	5	4	\$6,480,000	2018	Yes	N/A	
к40-27 <sup>1</sup>	0836-02-073	SH 195	0.1 mi N of FM 3470 to 0.1 mi S of FM 3470	Turnaround underpass for northbound and southbound traffic on SH 195 frontage roads and FM 3470 (Stan Schlueter)	42.68	41	7	\$800,000	2019	Yes	EJ	
H35-01	0231-03-147	US 190 at FM 2410	East Central Tx Expy W to East Central Tx Expy E	Construction of a west to east turnaround at FM 2410	67.11	6	8	\$5,000,000	2020	Yes	N/A	
T40-12	1835-02-058	31st St Sidewalks (FM 1741)	Marlandwood Rd to Canyon Creek Rd	Installation of 6 ft sidewalks on both sides of FM 1741	94.35	1	1	\$500,000	2019	Yes	N/A	
C40-05	3128-01-013 3131-01-007	FM 116 & 3046 Sidewalks	Business 190 to Dennis St	Construct ADA compliant sidewalks and bike lanes	77.88	5	4	\$975,000	2020	Yes	Н, Р	FY18-20 Category 7 Funds:
C40-04c	0909-39-133	The Narrows (Charles Tillman Way)	Charles Tillman Way from Constitution Dr to Charles Tillman Way @ RG III Blvd	Construct shared use path for bicycle and pedestrian use	70.32	11	6	\$170,000	2020	No	EJ, H	\$10,206,956
S40-04a	2136-01-020	Main St Sidewalks Phase 1	Salado Plaza Dr to College Hill Dr (North End)	Main St. improvements to include lighting, sidewalks, and striping for bicycles	81.01	3	7	\$1,616,956	2019	No	H, ARZ, ES	
A45-01	0909-36-170	HCTD Fleet Replacement Project	Hill Country Transit, Killeen UZA- Two, Temple UZA-One	Purchase Buses to Provide Transportation	N/A	N/A	N/A	\$1,145,000	2019	N/A	N/A	
C40-04a	0909-39-131	The Narrows (Constitution Drive)	Constitution Dr from Bowen Ave to 0.2 mi S Martin Luther King Jr. Blvd	Construction of sidewalks for bicycle and pedestrian use	72.78	8	9	\$850,000	2020	No	EJ,H	FY 18-20 Category 7 (\$360,000) and Category 9 (\$490,000): \$850,000
K40-23	0909-36-160	Heritage Oaks Hike and Bike Trail, Segment 3A	Rosewood Dr from Nickelback Dr to Pyrite Dr	Construction of a hike and bike trail with lighting	23	1	1	\$800,000	2018	No	EJ, ARZ	FY15-17 Category 9 Funds: \$800,000
C40-04b	0909-39-132	The Narrows (RG III at Old Copperas Cove Rd)	,	Construct sidewalks for bicycle and pedestrian use	70.87	9	10	\$680,000	2020	No	EJ, H	FY18-20 Category 9 Funds: \$680,000
B40-04	0909-36-157	Chisholm Trail Corridor Hike and Bike Facility Phase II	University Blvd 0.25 mi. south of Crusader Way to Tiger Dr 0.10 mi. north of Sparta Rd	Construct sidewalks and shared use pathwidths vary from 8 ft to 10 ft; includes landscaping and lighting.	N/A	N/A	N/A	\$2,670,615	2019	No	N/A	FY15 Statewide TAP Funds: \$6,118,899
K40-21a	0909-36-152	Killeen Heritage Oaks Hike and Bike Trail, Segment 4	Platinum Dr to Chaparral Rd	Construct shared use path for pedestrians and bicyclists	N/A	N/A	N/A	\$3,448,284	2018	No	EJ, ARZ	



## **End of Packet**