

Technical Advisory Committee

September 6, 2023 9:30 a.m.



_

This page intentionally left blank.

Agenda



Killeen-Temple Metropolitan Planning Organization Technical Advisory Committee (TAC) Wednesday, September 6, 2023

Central Texas Council of Governments Building 2180 North Main Street, Belton, Texas 76513

Regular Meeting: 9:30 A.M.

Virtual Link: KTMPO TAC Meeting

Call in Number: <u>+1 (872) 240-3212</u> Access Code: 756-809-085

AGENDA

- 1. Call to Order.
- 2. Opportunity for Public Comment.
- 3. Staff Update: (pg.8-11)
 - a) Meeting Schedule;
 - b) Other Updates;
 - c) Air Quality.
- 4. Action Item: Regarding approval of minutes from the August 2, 2023 meeting. (pg.14-16)
- 5. **Discussion and Action Item:** Regarding the KTMPO TAC and Policy Board Meeting Schedule for FY2024. (*pg.18-19*)
- 6. **Discussion and Action Item:** Regarding Resolution 2023-08 supporting October 2023 as Walk to School Month. (*pg.22-23*)
- 7. **Discussion and Action Item:** Regarding initiation of public involvement for an amendment to the Congestion Management Process (CMP). (*pg.26*)
- 8. Discussion Item: Regarding updates on the KTMPO Workgroups. (pg.28)
- 9. **Discussion Item:** Regarding an update on the Safe Streets & Roads For All (SS4A) Grant. (*pg.30*)
- 10. Discussion Item: Regarding an update on the possible MPO Boundary Expansion. (pg.32)
- 11. Discussion Item: Regarding public input received through August 2023. (pg.34-35)
- 12. Member comments.
- 13. Adjourn.

The Killeen-Temple Metropolitan Planning Organization is committed to compliance with the Americans with Disabilities Act (ADA). Reasonable accommodations and equal opportunity for effective communications will be provided upon request. Please contact the KTMPO office at 254-770-2200 24 hours in advance if accommodation is needed. Citizens who desire to address the Board on any matter may sign up to do so prior to this meeting. Public comments will be received during this portion of the meeting. Comments are limited to 3 minutes maximum. No discussion or final action will be taken by the Board.



Workshop - To Follow Regular Scheduled Meeting (If Needed) AGENDA

- 1. Call to order.
- 2. Discussion on any KTMPO items (No action will be taken on items discussed).
- 3. Adjourn.

The Killeen-Temple Metropolitan Planning Organization is committed to compliance with the Americans with Disabilities Act (ADA). Reasonable accommodations and equal opportunity for effective communications will be provided upon request. Please contact the KTMPO office at 254-770-2200 24 hours in advance if accommodation is needed. Citizens who desire to address the Board on any matter may sign up to do so prior to this meeting. Public comments will be received during this portion of the meeting. Comments are limited to 3 minutes maximum. No discussion or final action will be taken by the Board.

P.O. BOX 729 • BELTON, TX 76513 • 254-770 2200 • FAX 254-770-2360 • WWW.KTMPO.ORG



This page intentionally left blank.

Item 3:

Staff Update



Agenda Item #3

Staff Update

- a) Listed below are the upcoming KTMPO meetings:
 - September 6, 2023 Technical Advisory Committee
 - September 20, 2023 Transportation Planning Policy Board
 - September 27, 2023 Bicycle and Pedestrian Advisory Committee
 - October 4, 2023 Technical Advisory Committee*
 - October 18, 2023 Transportation Planning Policy Board*
 - October 27, 2023 Freight Advisory Committee 2:30pm
 - November 1, 2023 Technical Advisory Committee*
 - November 15, 2023 Transportation Planning Policy Board*

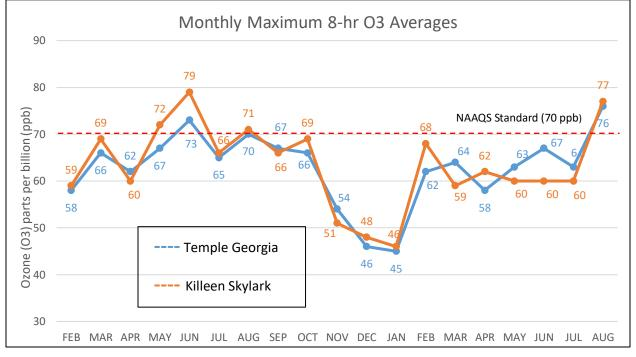
All meetings are scheduled for 9:30am at the Central Texas Council of Governments offices in Belton, Texas, unless otherwise noted (i.e. – electronic meeting).

- b) Other Updates:
 - 2024 TxDOT Unified Transportation Plan (UTP)
 - 10-year plan that guides the statewide development of transportation
 - Record \$100 billion plan was approved on August 16th
 - 2023 KTMPO Project Call/MTP Updates
 - o The Project Call opened on Friday, September 1st
 - All applications due by Friday, October 27th
 - Questions about the call can be directed to James via email
 - o Current MTP Update timeline included in this packet



Agenda Item #3

c) Air Quality



Compliance with EPA Ozone Standard: 4th Highest Annual Value						
2021	2022	2023*	Sept. 1, 2023)			
67	67	67				
70	69	69				
	h Highest / 2021 67	h Highest Annual Valu 2021 2022 67 67	th Highest Annual Value 2021 2022 2023* 67 67 67			

Action Needed: No action needed; for discussion only.



2050 MTP Development Schedule

August 2023

April 2023 – July 2023 Project Scoring Workgroup reviews and updates project scoring criteria. July & August 2023 Prepare for 2050 MTP Call for Projects. TAC & PB Review & approve updated KTMPO Project Scoring August 2 & 16, 2023 Guidelines and Project Application Form. Solicitation and selection of consultant for objective scoring of MTP August & September 2023 projects. September 1, 2023 Open Call for Projects. September 29, 2023 Submission deadline for questions pertaining to the Call for Projects. October 4 & 18, 2023 Review of MTP Chapters 1-6. October 27, 2023 Call for Projects submission deadline. November 3, 2023 Project applications submitted to consultant for objective scoring; TAC/BPAC begin subjective scoring. November 1 & 15, 2023 Comment submission for MTP Chapters 1-6; Review of MTP Chapters 7-12. December 6, 2023 Q&A Workshop of Subjective Scoring following TAC meeting; Comment submission for MTP Chapters 7-12. December 13, 2023 BPAC meeting (may review Livability subjective scores). December 15, 2023 Objective scoring of projects completed; TAC/BPAC subjective scores due to KTMPO staff. January 5, 2024 Final objective/subjective project scores and ranking sent to PB/TAC/BPAC; Request questions regarding scores for January/ February meetings. January 10 & 24, 2024 Presentation and workshop regarding project scores; Discussion and approval of bonus points; Discussion of project prioritization; TAC & PB review the FY25-28 TIP development timeline.



•

February 7 & 21, 2024	Continued discussion and approval of project priority rankings; Discussion of funding allocations; Staff prepares funding scenarios; TAC & PB review the draft FY25-28 TIP.
March 6 & 20, 2024	Presentation of funding scenarios; Continued discussion and approval of funding allocations; TAC & PB approve a funding scenario and the draft FY25-28 TIP; Begin public involvement for FY25-28 TIP and 2050 MTP Project Listing.
March 25 – April 23, 2024	Public involvement for the FY25-28 TIP (30d) and 2050 MTP Project Listing.
May 1 & 15, 2024	TAC & PB approve draft FY25-28 TIP and 2050 MTP Project Listing; Final Review of Draft 2050 MTP; Begin public involvement for Draft 2050 MTP.
May 20 – June 18, 2024	Public involvement for Draft 2050 MTP.
June 2024	KTMPO submits FY25-28 TIP to TxDOT.
July 10 & 17, 2024	Adoption of 2050 MTP.

_ _ _ _ _

_

_

_

_

_



_

This page intentionally left blank.

Item 4:

Meeting Minutes



KILLEEN-TEMPLE METROPOLITAN PLANNING ORGANIZATION (KTMPO) TECHNICAL ADVISORY COMMITTEE (TAC)

Wednesday, August 2, 2023 9:30 AM

Regular Meeting

Central Texas Council of Governments (CTCOG) 2180 North Main Street Belton, TX 76513

Technical Advisory Committee Voting Members

Bob van Til – City of Belton Bobby Lewis – City of Copperas Cove Kristina Ramirez – City of Harker Heights Andrew Zagars for Kent Cagle – City of Killeen Jason Deckman – City of Temple Darrell Burtner – Hill County Transit District Jodie Kelly for Jason Scantling – TxDOT Brownwood District*

Non-Voting Members

Brigida Gonzalez – TxDOT TPP MPO Coordinador* Gene Roberts – Fort Cavazos Kara Escajeda – Nolanville Michael Yates – TxDOT Belton Area Engineer*

Additional Attendees

Ryan Haverlah – City of Copperas Cove Rene Ochoa – City of Gatesville* Ryan Graves – Kimley-Horn* Uryan Nelson – KTMPO Director James McGill – KTMPO Hope Davis – KTMPO Anita Janke – KTMPO Kendra Coufal – KTMPO*

*Denotes online attendee

Meeting Minutes:

1. Call to Order: Uryan Nelson called the meeting to order at 9:37 a.m.

2. Opportunity for Public Comment: No comments were made by the public.

3. Staff Update: Meeting Schedule; Other Updates; Air Quality.

Uryan Nelson informed the TAC of upcoming and tentative KTMPO meetings through October. Mr. Nelson updated the TAC on TxDOT annual traffic counts for the Waco District happening August 7th through the 24th. James McGill shared how TxDOT traffic counts can be viewed and noted that these counts will not

be available until June. Maximum ozone air quality readings for the month of June were 63 parts per billion (ppb) at the Temple station and 60 ppb at the Killeen station.

4. Action Item: Approve minutes from the July 12, 2023, meeting.

Bobby Lewis made a motion to approve the July 12, 2023 meeting minutes with corrections on attendees present, seconded by Jason Deckman the motion passed unanimously.

5. Discussion Item: Regarding revisions to the KTMPO Call for Projects Application Form & Scoring Guidelines.

James McGill presented the updated KTMPO Project Scoring Guidelines and updated Call for Projects Application Form. Mr. McGill highlighted the changes to the scoring guidelines. These changes include combining similar subjective criteria together and removing other criteria completely. Mr. McGill noted that the main reason for reducing the number of criteria is to reduce the burden on TAC during project scoring. Mr. McGill also stated that less subjective criteria would make objective criteria more valuable and noted that no project came close to receiving all subjective points during the last project call.

Kristina Ramirez asked about how letters of support would be scored if the local support criteria was removed. James McGill mentioned that projects can still gain points in other subjective criterion based on the information in letters of support and that staff believes the submitting entity should determine how important projects are instead of scoring entities. Jason Deckman asked about the possibility of including BPAC more into the ranking process of the Livability Projects.

Mr. McGill noted two other changes that roadway projects would be split into two rankings (Major Roadway & Minor Roadway) after scoring and that projects where additional match above the required 20% are eligible for 1 bonus point via a vote from TAC.

Jason Deckman made a motion to recommend approval of the KTMPO Project Application Form & Scoring Guidelines with revisions to the scoring guideline to formalize BPAC's inclusion, seconded by Kristina Ramirez the motion passed unanimously.

6. Discussion and Action Item: Regarding the 2023 KTMPO Call for Projects dates.

James McGill shared that staff is proposing to open the KTMPO Call for Projects on September 1, 2023, with a submission deadline of October 13, 2023. Mr. McGill mentioned that this gives a six-week period to submit projects.

TAC discussed the timeline for applications being too short with some entities needing prior approval from their City Council's to submit grant applications for projects and handling end of the fiscal year items during this time period. Kristina Ramirez and Andrew Zagars suggested that the submission deadline be pushed back two weeks to October 27, 2023.

Andrew Zagars made a motion to recommend approval of the 2023 KTMPO Call for Project dates with the revision to move the submission deadline to October 27, 2023, seconded by Bobby Lewis; the motion passed unanimously.

7. Discussion Item: Regarding updates on the Bylaws, Safety, and Project Scoring Workgroups.

Uryan Nelson updated the TAC on the status of the Bylaws working groups. Mr. Nelson mentioned that the Bylaws working group meet following the Policy Board meeting on June 21, 2023. Mr. Nelson provided

information about the Bylaws discussion and that recommendations will be provided following TAC meeting. James McGill shared that the Safety Workgroup will meet for the first time after the meeting.

8. Discussion Item: Regarding an update on the Safe Streets & Roads For All (SS4A) Grant.

Uryan Nelson shared that KTMPO's grant agreement with FHWA has been fully executed grant and that 3 RFP proposals were received. Mr. Nelson noted that the CTCOG and KTMPO officers will be meeting later to select a consultant and that match requirements will need to be revised since cost estimates came in consultants submitted being much lower than expected. Mr. Nelson also informed the TAC that if any discussion related to SS4A needs to be documented and submitted to the KTMPO to be used as in-kind match requirement.

9. Discussion Item: Regarding an update on the possible MPO Boundary Expansion.

Uryan Nelson shared that there are currently no new updates on the possible MPO Boundary Expansion.

10. Discussion Item: Regarding public input received through July 2023.

James McGill shared that TxDOT shared an email with KTMPO from a citizen requesting a loop and more sidewalks/bike lanes in the region.

11. Member Comments: No member comments

12. Adjourn: The meeting adjourned at 10:35 a.m.

These meeting minutes were approved by TAC at their meeting on ______.

Uryan Nelson, KTMPO Director

Item 5: KTMPO FY24 Meeting Schedule



Agenda Item #5

KTMPO TAC and Policy Board Meeting Schedule for FY2024

Included in the meeting packet is a proposed meeting schedule for FY2024.

- TAC typically meets on the 1st Wednesdays of the month
 - \circ January 3, 2024 meeting moved back to January 10, 2024
 - o July 3, 2024 meeting moved back to July 10, 2024
- Policy Board typically meets on the 3rd Wednesdays of the month
 - December 20, 2023 meeting moved up to December 13, 2023
 - July 17, 2024 meeting been moved back to July 24, 2024
- If state or national meetings require meeting dates to shift, staff will request the Policy Board to change the schedule

<u>Action Needed:</u> Consider recommending approval of the KTMPO TAC and Policy Board meeting schedule for FY2024.

FY 2023 KTMPO Meeting Calendar

TAC typically 1st Wednesday of Month

October '23									
Su M Tu W Th F Sa									
1	2	3	4	5	6	7			
8	9	10	11	12	13	14			
15	16	17	18	19	20	21			
22	23	24	25	26	27	28			
29	30	31							

November '23								
Su M Tu W Th F Sa								
			1	2	3	4		
5	6	7	8	9	10	11		
12	13	14	15	16	17	18		
19	20	21	22	23	24	25		
26	26 27 28 29 30							

TPPB typically 3rd Wednesday of M								
	D	ece	mb	er '2	23			
Su	Μ	Tu	W	Th	F	Sa		
					1	2		
3	4	5	6	7	8	9		
10	11	12	13	14	15	16		
17	18	19	20	21	22	23		
24	25	26	27	28	29	30		
31								

January '24								
Su	Μ	Tu	W	Th	F	Sa		
	1	2	3	4	5	6		
7	8	9	10	11	12	13		
14	15	16	17	18	19	20		
21	22	23	24	25	26	27		
28	29	30	31					

February '24									
Su	M Tu W Th F Sa								
				1	2	3			
4	5	6	7	8	9	10			
11	12	13	14	15	16	17			
18	19	20	21	22	23	24			
25	26	27	28	29					

	March '24									
Su	Μ	Tu	W	Th	F	Sa				
					1	2				
3	4	5	6	7	8	9				
10	11	12	13	14	15	16				
17	18	19	20	21	22	23				
24	25	26	27	28	29	30				
31										

June '24								
Su	Μ	Tu	W	Th	F	Sa		
						1		
2	3	4	5	6	7	8		
9	10	11	12	13	14	15		
16	17	18	19	20	21	22		
23	24	25	26	27	28	29		
30								

September '24								
Su M Tu W Th F Sa								
1	2	3	4	5	6	7		
8	9	10	11	12	13	14		
15	16	17	18	19	20	21		
22	23	24	25	26	27	28		
29	30							

April '24								
Su	Μ	Tu	W	Th	F	Sa		
	1	2	3	4	5	6		
7	8	9	10	11	12	13		
14	15	16	17	18	19	20		
21	22	23	24	25	26	27		
28	29	30						

July '24										
Su	Su M Tu W Th F Sa									
	1	2	3	4	5	6				
7	8	9	10	11	12	13				
14	15	16	17	18	19	20				
21	22	23	24	25	26	27				
28	29	30	31							

May '24						
Su	Μ	Tu	W	Th	F	Sa
			1	2	3	4
5	6	7	8	9	10	11
12	13	14	15	16	17	18
19	20	21	22	23	24	25
26	27	28	29	30	31	

August '24						
Su	Μ	Tu	W	Th	F	Sa
				1	2	3
4	5	6	7	8	9	10
11	12	13	14	15	16	17
18	19	20	21	22	23	24
25	26	27	28	29	30	31

 1
 26
 27
 2

 nuary '24
 Fe
 Su
 M

 3
 4
 5
 6
 I



_

This page intentionally left blank.

Item 6:

Resolution 2023-08



Agenda Item #6

Resolution 2023-08 Supporting October 2023 as Walk to School Month

Organized by the Partnership for a Walkable America, Walk to School Day in the US began in 1997 as a one-day event in support of a movement for year-round safe routes to school. The event became international in 2000 when Canada, the UK, and the USA joined together for the first International Walk to School Day. Since then, growing interest from around the globe has expanded the promotion of walking to the whole month of October each year. More information can be found <u>here</u>.

International Walk to School Day helps promote visibility for walking or bicycling to school and creates safer routes for students to walk and bike to school. This year, Walk to School Day will occur on Wednesday, October 4th.

Included in the meeting packet is a resolution that will be presented to KTMPO Transportation Planning Policy Board at their September meeting to support October 2023 as Walk to School Month and October 4, 2023 as Walk to School Day in the KTMPO region. KTMPO encourages regional cities to also support and promote Walk to School Day and Month.

<u>Action Needed:</u> Consider recommending approval of Resolution 2023-08 supporting October 2023 as Walk to School Month and October 4, 2023 as Walk to School Day



RESOLUTION NO. 2023-08

A RESOLUTION OF THE KILLEEN-TEMPLE METROPOLITAN PLANNING ORGANIZATION PROCLAIMING THE MONTH OF OCTOBER 2023 AS WALK TO SCHOOL MONTH AND OCTOBER 4, 2023 AS WALK TO SCHOOL DAY

- WHEREAS;The International Walk to School Committee has declared October 2023 as International
Walk to School Month and October 4, 2023 as Walk to School Day; and
- WHEREAS; International Walk to School Month provides an opportunity for all young Texans to live a healthy lifestyle while educating the general public about the benefits of non-motorized transportation uses; and
- **WHEREAS;** International Walk to School Month encourages all citizens to walk, thereby reducing vehicular emissions in Central Texas; and
- **WHEREAS;** walking is a healthy, safe, and environmentally-friendly form of transportation and an excellent form of recreation; and
- WHEREAS; walking within communities is an effective means to reduce air pollution, conserve energy, and promotes the "livability" of communities by reducing traffic, noise, and congestion;
- **NOW, THEREFORE, BE IT RESOLVED** that the Killeen-Temple Metropolitan Planning Organization hereby proclaims October 2023 as Walk to School Month and October 4, 2023 as Walk to School Day in the CTCOG region.
- **BE IT FURTHER RESOLVED** that the Killeen-Temple Metropolitan Planning Organization urges all to participate in walking events and urges all road users to share the road safely with pedestrians.
- **PASSED AND ADOPTED** on this 20th day of September 2023 at a regular meeting of the Killeen-Temple Metropolitan Planning Organization Transportation Planning Policy Board, which meeting was held in compliance with the Open Meetings Act, Texas Government Code, 511.001, *et seq.*, at which meeting a quorum was present and voting.

ATTEST:

Judge Roger Miller, KTMPO TPPB Chair

Uryan Nelson, KTMPO Director



_

This page intentionally left blank.

Item 7:

Public Involvement for Amendment to the CMP



Congestion Management Process (CMP) Amendment

Background

KTMPO's received one corrective action request during the 2022 Federal Certification Review (FCR) to amend the CMP in order to account for the effect of added capacity projects on the congestion network.

KTMPO staff have been working with the Texas A&M Transportation Institute (TTI) to gather appropriate data for 10 added capacity projects that have been constructed since 2016 and provide an analysis of those projects' effects in response to the FCR finding. The analysis has been compiled into a draft appendix to be added to the current CMP.

Amendments to KTMPO plans are required to undergo a 15-day public comment period with one public hearing during that period.

Schedule:

- September 6, 2023 TAC considers recommending initiation of public involvement for an amendment to the CMP;
- September 20, 2023 TPPB considers initiation of public involvement for an amendment to the CMP;
- September 25, 2023 October 9, 2023: 15-Day Public Comment Period.
- October 4, 2023 Public Hearing: TBD
 - Virtual Meeting Link: <u>Click Here</u>
 - Call in number: <u>+1 (224) 501-3412</u>; Access Code: 938-515-829
- October 4, 2023 TAC considers recommending approval of an amendments to the CMP;
- October 18, 2023 TPPB considers approving an amendments to the CMP.

<u>Action Needed:</u> Consider recommending initiation of public involvement for an amendment to the Congestion Management Process (CMP).

Item 8: KTMPO Workgroups Update



Agenda Item 8

_ _ _ _ _

Bylaws, Safety, and Project Scoring Working Groups

Standing item to provide updates on the KTMPO Bylaws, Safety, and Project Scoring workgroups.

Action Needed: No action needed; for discussion only.

Item 9:

SS4A Grant Update



Agenda Item 9

Safe Streets & Roads For All (SS4A) Grant Update

Standing agenda item for staff to provide updates on the CTCOG-KTMPO-Coryell County Joint SS4A Grant.

• TxDOT Safety Task Force

Action Needed: No action needed; for discussion only.

Item 10:

MPO Boundary Expansion



_ _ _ _ _ _

Agenda Item 10

_

Possible MPO Boundary Expansion Update

Standing agenda item for staff to provide updates on the possible expansion of the MPO Boundary to include all of Coryell and Lampasas Counties.

Action Needed: No action needed; for discussion only.

Item 11:

Public Comment Received



_ _ _ _ _

Agenda Item #11

Public Input Received

KTMPO has been collecting public comments received online, via emails, public hearings, meetings, social media accounts, web maps and other forms of communication. Staff bring these to the TAC and TPPB on a regular basis to ensure the MPO boards are aware of public concerns and have the opportunity to respond accordingly. Public input received through the previous month is included in meeting packet.

Action Needed: No action needed; for discussion only.

KILLEEN-TEMPLE metropolitan planning organization								
KTMPO Public Comments								
FY23								
Date	Name	Means of Public Comment	Public Comment	Date Comment First Presented to TAC/TPPB	Public Comment Topic	Jurisdiction		
8/20/2023	JeremytheSmith	YouTube Emerging Transportation Technology Presentation: High-Speed Study Findings & The Potential for High-Speed Transportation Along IH-35 Corridor (TPPB 8.16.2023)	I can't believe they're wasting time considering "hyperloop". The feasibility of it has been completely debunked. See: https://www.youtube.com/watch?v=RNFesa01llk Instead, they should be just focusing on true High-Speed rail as offered by Japan's Shinkansen technology.	9/6/2023	Emerging Technology	General		

KTMPO Meeting Attendance

	KTMPO TPPB Meeting Attendance												
Entity	Name	11/14/2022	12/14/2022	1/18/2023	2/15/2023	4/19/2023	5/17/2023	6/21/2023	7/19/2023	8/16/2023	9/20/2023		
Belton	Councilmember David Leigh	Р	М	М	М	М	М	Р	М	Р			
Copperas Cove	Mayor Dan Yancey	-	Ρ	Р	-	Р	Ρ	Р	Р	Р			
Harker Heights	Mayor Spencer H. Smith	Р	М	М	Р	М	Ρ	-	-	-			
Harker Heights	Mayor Michael Blomquist	-	-	-	-	-	-	м	М	м			
Killeen	Councilmember Riakos Adams	Р	М	м	М	М	-	-	М	м			
Killeen	Councilmember Ramon Alvarez	-	М	М	М	-	М	-	-	-			
Killeen	Councilmember Michael Boyd	Р	М	Р	-	-	-	-	-	-			
Temple	Mayor Tim Davis	Р	м	м	М	М	М	М	М	м			
Temple	Councilmember Susan Long	М	М	м	М	М	М	М	М	м			
Bell County	Judge David Blackburn	-	-	Р	-	Р	Р	Р	-	-			
Bell County #2	Anthony Woolstrum	м	-	м	-	М	-	-	-	-			
Coryell County	Judge Roger Miller	-	м	м	М	М	М	М	М	м			
Lampasas County	Bobby Carroll	-	-	-	-	-	-	-	-	-			
TxDOT Waco District	Stan Swiatek	Р	-	Р	Р	Р	-	М	Р	Р			
TxDOT Brownwood District	Greg Cedillo	-	-	м	М	Р	-	-	0	-			
НСТD	Darrell Burtner	Р	М	м	м	м	Р	м	М	м			

Atten	dance Legend
Member	м
Proxy	Ρ
Online	0
Not Present	

	KTMPO TAC Meeting Attendance													
Entity	Name	11/2/2022	12/7/2022	1/11/2023	2/8/2023	4/12/2023	5/3/2023	6/7/2023	7/12/2023	8/2/2023	9/6/2023			
Belton	Bob Van Til	м	м	м	м	м	М	м	М	м				
Bell County	Bryan Neaves	м	м	м	м	м	М	м	М	-				
Copperas Cove	Bobby Lewis	м	-	м	м	м	М	-	М	м				
Coryell County	Judge Roger Miller	м	м	м	-	-	М	м	М	м				
Harker Heights	Kristina Ramirez	м	Р	Р	м	м	М	м	М	м				
нстр	Darrell Burtner	-	М	м	м	м	М	м	Р	м				
Killeen	Kent Cagle	Р	Р	Р	Р	Р	Р	Р	Р	Р				
Lampasas County	Bobby Carroll	-	-	-	-	-	-	-	-	-				
Temple	Jason Deckman	м	М	м	м	м	М	м	м	м				
TxDOT Waco District	Victor Goebel	м	м	м	Р	м	М	м	Р	-				
TxDOT Brownwood District	Jason Scantling	Р	м	м	м	-	-	м	-	Р				

Grant Opportunities

• Reconnecting Communities and Neighborhoods Grant Program (RCN) Deadline: September 28, 2023

<u>Description</u>: The Department of Transportation is combining two major discretionary grant programs, the Reconnecting Communities Pilot (RCP) and Neighborhood Access and Equity (NAE) programs, into one Notice of Funding Opportunity (NOFO). Together, this combined program is known as the Reconnecting Communities and Neighborhoods (RCN) Program. The primary goal of the NAE Program is to assist economically disadvantaged or undeserved communities for planning and construction activities. Funds for the fiscal year (FY) 2023 NAE grant program are to be awarded on a competitive basis to support planning, capital construction, and regional partnership activities that aim to restore community connectivity through the removal, retrofit, mitigation or replacement of highways, roadways, or other infrastructure facilities that create barriers to mobility, access or economic development.

The RCN NOFO solicits grant applications for the Reconnecting Communities Pilot discretionary grant program, established by the Bipartisan Infrastructure Law (BIL), and for the newly created Neighborhood Access and Equity discretionary grant program, established by the Inflation Reduction Act (IRA).

Under the combined RCN Program, USDOT offers three grant types:

Capital Construction Community Planning Regional Partnerships Challenge

• Community Planning Grants

<u>Description</u>: These grants support planning activities for future construction projects and innovative community planning to address local transportation challenges. Eligible activities include public engagement, feasibility studies, and other planning efforts. Up to \$50 million of RCP funds and \$135 million of NAE funds are available for community planning grants in FY 2023.

Estimated Funding Available: \$185 Million

Click Here for more information

• Capital Construction Grants

<u>Description</u>: These grants fund projects aimed at removing, retrofitting, mitigating, or replacing existing transportation facilities that create barriers to community connectivity. The projects should focus on improving access, reducing environmental harm, and enhancing transportation infrastructure. Up to \$148 million of RCP funds and \$2.57 billion of NAE funds are available for eligible construction activities in FY 2023.

Estimated Funding Available: \$1.15 Billion

Click Here for more information

• Regional Partnerships Challenge Grants

<u>Description:</u> These grants support regional collaboration and innovation in addressing persistent regional challenges related to equitable access and mobility. Projects must involve two or more eligible applicants and demonstrate regional coordination, leveraging of resources, and policy alignment. Up to \$450 million of NAE funds are available for regional partnership grants in FY 2023.

Estimated Funding Available: \$450 Million

Click Here for more information

• Diesel Emissions Reduction Act (DERA) Funding Program Deadline: December 1, 2023

<u>Description</u>: To address these diesel emissions and protect public health and air quality, EPA is authorized under Diesel Emissions Reduction Act (DERA) to offer funding assistance to accelerate the upgrade, retrofit, and turnover of the legacy diesel fleet. The DERA program promotes an array of diesel emissions strategies by working with manufacturers, fleet operators, air quality professionals, environmental and community organizations and state and local officials to address the varying priorities of different regions and sectors.

Estimated Funding Available: \$115,000,000.00 Award Ceiling: \$4,500,000.00 <u>Click here</u> for more information.

Websites:

Grants.Gov: https://www.grants.gov/

TxDOT: https://www.txdot.gov/government/funding.html

USDOT: https://www.transportation.gov/grants

FTA: <u>https://www.transit.dot.gov/funding/grants/grant-programs</u>

TERP: https://www.tceq.texas.gov/airquality/terp

KTMPO Contacts,

Acronyms, and Terms



metropolitan planning organization

Chair:

Judge Roger Miller Coryell County 800 E. Main Street, Suite A Gatesville, TX 76528 Phone: (254) 865-5911, ext. 2222 countyjudge@coryellcounty.org Alternate:

Vice Chair:

Councilmember Susan Long City of Temple 2 North Main St., STE 103 Temple, TX 76501 Phone: (254) 774-5700

susan.long@templetx.gov

Alternate: Erin Smith, Brynn Myers, Jason Deckman, David Olson, Lynn Barrett, Brian Chandler

Councilmember David Leigh

City of Belton 333 Water Street, Belton, TX 76513 Phone: (254) 933-1000 <u>dkleigh@beltontexas.gov</u> Alternate: Sam Listi, Bob Van Til

Mayor Dan Yancey

City of Copperas Cove PO Drawer 1449; 914 S. Main St., Ste. C Copperas Cove, TX 76522 Phone: (254) 547-4221

dyancey@copperascovetx.gov Alternate: Ryan Haverlah, Bobby Lewis

Mayor Michael Blomquist City of Harker Heights 305 Miller's Crossing, Harker Heights, TX 76548 Phone: (254) 953-5600 mblomquist@harkerheights.gov Alternate: David Mitchell, Kristina Ramirez

Councilmember Riakos Adams City of Killeen 101 N. College Street Killeen, Texas 76540 Phone: (254) 290-5330 radams@killeentexas.gov

Alternate: Jessica Gonzalez

Councilmember Ramon Alvarez

City of Killeen 101 N. College Street Killeen, TX 76540 Phone: (254) 383-7981 ralvarez@killeentexas.gov Alternate:

Councilmember Michael Boyd

City of Killeen 101 N. College Street Killeen, TX 76540 Phone: (254) 952-7837 mboyd@killeentexas.gov Alternate: Ken Wilkerson

Mayor Tim Davis

City of Temple 2 North Main #103, Temple TX 76501 Phone: (254) 298-5301 Fax: (254) 298-5637 tdavis@templetx.gov

Alternate: Brynn Myers, Lynn Barrett, Brian Chandler, Jason Deckman, Erin Smith, David Olson

Judge David Blackburn

Bell County 101 E. Central Avenue Belton, Texas 76513 Phone: (254) 933-5105 David.blackburn@bellcounty.texas.go V

Alternate: Bobby Whitson

Anthony Woolstrum

Bell County Precinct 312 Chair PO Box 117 Holland, TX 76534 Phone: (512) 964-9221 anthony@woolstrum.com Alternate:

Commissioner Bobby Carroll

Lampasas County 409 S Pecan St. Ste 207 Lampasas, TX 76550 Phone: (512) 734-1860 bobbycarroll49@yahoo.com Alternate:

Darrell Burtner

Director of Urban Operations, Hill Country Transit District 4515 W US 190, Belton, TX 76513 Phone: (254) 933-3700 <u>dburtner@takethehop.com</u> Alternate: Derek Czapnik

POLICY BOARD

Stan Swiatek, P.E.

TxDOT Waco District Engineer 100 S. Loop Drive Waco, TX 76704 Phone: (254) 867-2700 <u>Stan.swiatek@txdot.gov</u> Alternate: Victor Goebel, Brenton Lane

Greg Cedillo, P.E.

TxDOT Brownwood District Engineer 2495 Hwy 183 North Brownwood, TX 76802 Phone: (325)643-0410 <u>greg.cedillo@txdot.gov</u> Alternate: Jason Scantling

NON VOTING MEMBERS

Brian Dosa

Ft. Cavazos Public Works Director Building 4612 Fort Hood, TX 76544 Phone: (254) 287-2113 <u>brian.l.dosa.civ@army.mil</u> Alternate: Kristina Manning

Justin P. Morgan

Federal Highway Administration, Texas Division 300 East 8th Street, Rm 826 Austin, Texas 78701 (512) 536-5943 <u>Justin.morgan@dot.gov</u>



Bob van Til

Belton Planning Director 333 Water St., Belton, TX 76513 Phone: (254) 933-5813 <u>bvantil@beltontexas.gov</u> Alternate: Sam Listi

Robert Lewis Copperas Cove Planning Director P.O. Drawer 1449 Copperas Cove, TX 76522 Phone: (254) 547-4221 rlewis@copperascovetx.gov Alternate: Ryan Haverlah

Kristina Ramirez Harker Heights Planning Director 305 Miller's Crossing Harker Heights, TX 76548 Phone: (254) 953-5663 kramirez@harkerheights.gov Alternate: David Mitchell, Yvonne Spell

Kent Cagle Killeen City Manager 101 N. College St., Killeen, TX, 76541 Phone: (254) 501-7700 kcagle@killeentexas.gov

Alternate: Danielle Singh, Andrew Zagars

Jason Deckman Temple Senior Planner 2 North Main, Temple, TX 76501 Phone: (254) 298-5668 <u>bchandler@templetx.gov</u> Alternate: Don Bond, Lynn Barrett, Brynn Myers, Brian Chandler, Erin Smith, David Olson

Bryan Neaves, P.E. Bell County Engineer P. O. Box 264, Belton, TX 76513 Phone: (254) 933-5275 bryan.neaves@bellcounty.texas.gov Alternate: Malcolm Miller

Judge Roger Miller

Coryell County Main Street Annex 800 E. Main Street, Suite A Gatesville, TX 76528 Phone: (254) 865-5911, ext. 2221 Fax: (254) 865-2040 countyjudge@coryellcounty.org Alternate:

Commissioner Bobby Carroll

Lampasas County 409 S Pecan St. Ste 207 Lampasas, TX 76550 Phone: (512) 734-1860 bobbycarroll49@yahoo.com Alternate:

Victor Goebel, P.E.

Director, Transportation Planning & Development, TxDOT Waco 100 South Loop Drive, Waco TX 76704-2858 Phone: 254-867-2873 Fax: 254-867-2738 victor.goebel@txdot.gov

Alternate: Brenton Lane

Jason Scantling, P.E.

Director, Transportation Planning & Development, TxDOT Brownwood 2495 Hwy 183 North, Brownwood, TX 76802 Phone: 325-643-0411 Fax: 325-643-0364 jason.scantling@txdot.gov Alternate: Jodie Kelly

Darrell Burtner

Director of Urban Operations, Hill Country Transit District 4515 W US 190, Belton, TX 76513 Phone: (254) 933-3700 <u>dburtner@takethehop.com</u> Alternate: Derek Czapnik

TECHNICAL ADVISORY COMMITTEE

NON VOTING MEMBERS

Brian Dosa

Ft. Cavazos Public Works Director Building 4612 Fort Hood, TX 76544 Phone: (254) 287-2113 brian.l.dosa.civ@army.mil

Justin P. Morgan

Federal Highway Administration, Texas Division 300 East 8th Street, Rm 826 Austin, TX 75093 justin.morgan@dot.gov

Brigida Gonzalez

TxDOT TPP MPO Coordinator 118 E. Riverside Dr. Austin, TX 78704 Phone: (512) 486-5048 brigida.gonzalez@txdot.gov

Michael Yates

TxDOT Belton Area Engineer 410 West Loop 121 Belton, TX 76513 Phone: (254) 939-3778 stephen.kasberg@txdot.gov

Kara Escajeda

Nolanville City Manager 101 North 5th Street Nolanville. TX 76559 Phone: (254) 698-6335 kescajeda@nolanvilletx.gov



Chair Jason Deckman Temple Senior Planner - Transportation Phone: (254) 298-5668 2 North Main Street, Temple, TX 76501 Email: jdeckman@templetx.gov Alternate: Brian Chandler, Kelly Atkinson

Vice Chair Kara Escajeda Nolanville City Manager Phone: (254) 317-5004 101 North 5th Street, Nolanville, TX 76559 Email: <u>kescajeda@nolanvilletx.us</u>

Matt Bates Belton Park and Recreation Director Phone: (254) 317-0687 P.O. Box 120 401 N Alexander, Belton, TX 76513 Email: <u>mbates@beltontexas.gov</u>

Yvonne Spell Harker Heights Senior Planner Phone: (254) 953-5643 305 Miller's Crossing, Harker Heights, TX 76548 Email: <u>yspell@harkerheights.gov</u>

Heather Buller Killeen Assistant Director of Recreation Services Phone: (254) 501-8841 2201 E Veterans Memorial Blvd, Killeen, TX 76543 Email: <u>hbuller@killeentexas.gov</u>

Jeff Stoddard Copperas Cove Parks & Recreation Director Phone: (254) 542-2719 1206 W Ave B, Copperas Cove, Texas 76522 Email: jstoddard@copperascovetx.gov

Erika Kunkel TxDOT Waco District Phone: (254) 867-2728 100 S. Loop Drive, Waco, TX 76704 Email: <u>Erika.Kunkel@txdot.gov</u>

BICYCLE/PEDESTRIAN ADVISORY COMMITTEE

Gene Roberts Ft. Hood Phone: (254) 402-9432 Email: <u>edward.e.roberts4.civ@army.mil</u>

Carlos Santiago Fort Hood Riders and Roadkill Cycling Club Representative Phone: (720) 521-2653 Email: <u>cl.santiago 83@yahoo.com</u>

Keller Matthews BS&W Cycling Club/Citizen Representative 600 S 25th St, Temple, TX Email: <u>kellbiker@gmail.com</u>

Geary McCabe Sun Country Cycling/Citizen Representative Phone: (254) 447-7793 Email: geary.mccabe@gmail.com

John Wiist King of the Mountain Cyclery Phone: (254) 444-0566 100 A North Main St, Nolanville, TX 76559 Email: <u>1komjohn@gmail.com</u>

Chad Welch Tri-City Bicycles/Citizen Representative 112 N East St, Belton, TX 76513 Email: <u>welchc01@live.com</u> Alternate: Mike Anderson

Mike Anderson Tri-City Bicycles/Citizen Alternate Email: <u>mikeande@att.net</u>



Chair:

Jason Deckman Senior Transportation Planner City of Temple 2 N. Main St., Ste. 102 I Temple, TX 76501 Phone: (254) 298-5668 jdeckman@templetx.gov

Tiffany Melvin

President,NASCO 4347 W. Northwest Hwy, Suite 130-250 Dallas, TX 75220 Phone: (214) 744-1042 tiffany@nasconetwork.com

Kara Escajeda

City Manager City of Nolanville 101 N. 5th St Nolanville, TX 76559 Phone: (254) 698-6335 Kara.escajeda@ci.nolanville.tx.us

Chris Cochran

Operations Manager Temple & Central Texas Railway (Patriot Way) 3111 Eberhart Rd. Temple, TX 76504 Phone: (254) 931-9545 chris.cochran@patriotrail.com

Jim Butler

General Manager Fikes Wholesale P.O. Box 6115 2828 Industrial Blvd Temple, TX 76501 Phone: (254) 774-1932 jbutler@gpscarriers.com

Ginger Watkins

Economic Development Director Cameron Industrial Foundation 102 E. First St. Cameron, TX 76520 Phone: (254) 697-4970 gwatkins@cameronindustrialfoundati on.com

FREIGHT ADVISORY COMMITTEE

NON VOTING MEMBERS

Justin Morgan Transportation Planner FHWA-Texas Division J.J. Pickle Federal Building 300 E. 8th Street, Suite 826 Austin, TX 78701 Phone: (512) 536-5943 Justin.Morgan@dot.gov



STAFF

Uryan Nelson MPO Director Phone: (254) 770-2373 uryan.nelson@ctcog.org

Connie Quinto Assistant Director Phone: (254) 770-2363 connie.quinto@ctcog.org

James McGill Planning Manager Phone (254) 770-2366 james.mcgill@ctcog.org

Hope Davis Planner I Phone (254) 770-2376 hope.geiger@ctcog.org

Anita Janke Planner I Phone (254) 770-2364 anita.janke@ctcog.org

Dominic Elizondo Regional Planner Phone (254) 770-2379 dominic.elizondo@ctcog.org



Commonly Used Transportation Related Acronyms and Terms

Organizations	Terms
ктмро	ТМА
Killeen – Temple Metropolitan Planning Organization	Transportation Management Area
ТРРВ (КТМРО)	MAP - 21
Transportation Planning Policy Board	Moving Ahead for Progress in the 21 st Century (legislation replaced SAFETEA-LU in July 2012)
TAC (KTMPO)	SAFETEA – LU
Technical Advisory Committee	Safe, Accountable, Flexible, Efficient Transportation Equity Act
FHWA	MPO
U.S. Department of Transportation Federal Highway Administration	Metropolitan Planning Organization
FTA	UPWP
U.S. Department of Transportation Federal Transit Administration	Unified Planning Work Program
TxDOT	МТР
Texas Department of Transportation	Metropolitan Transportation Plan
TCEQ	TIP
Texas Commission on Environmental Quality	Transportation Improvement Program
тті	STIP
Texas A&M Transportation Institute	Statewide Transportation Improvement Program
CTCOG	STP-MM
Central Texas Council of Governments	Surface Transportation Program – Metropolitan Mobility
HCTD or "The HOP"	ТАР
Hill Country Transit District	Transportation Alternatives Program
CTRTAG	UTP
Central Texas Regional Transportation Advisory Group	Unified Transportation Program
BPAC	CMAQ
Bicycle and Pedestrian Advisory Committee	Congestion Mitigation and Air Quality Improvement Program UA or UZA
	Urbanized Area
	EJ or "Title VI"
	Environmental Justice
	CMP
	Congestion Management Process
	ITS
	Intelligent Transportation Systems
	NAAQS
	National Ambient Air Quality Standards

A comprehensive listing with definitions is available under Transportation Planning Resources at <u>www.ktmpo.org</u>. Pages 61-65 of the publication "The Transportation Planning Process... is a great resource for commonly used Transportation terms.

2045 MTP Project Listing




2045 Metropolitan Transportation Plan Project Listing

Short Range Funded (2023-2032) Projects with Allocated Funding as of July 2023 and Listed in the Transportation Improvement Program (TIP)

CATEGORY 2 PROJECTS (METROPOLITAN CORRIDORS)

				CATEGORY 2 PROJECTS (METROPOLITA		IDUKS)					
KTMPO ID	CSJ Number	Project Name	Project Limits	Project Description	Project Ranking ¹	Prioritized List ¹	Estimated Cost ²	MPO Approved Funding	Estimated Let Date ³	Environmental Considerations ⁴	Funding ^{5,6}
W35-01	0231-01-003 0231-19-003 0231-02-067	US 190 Bypass	0.6 mi W of FM 2657 to 0.15 mi E of Clarke Rd	Widen from two lane to four lane divided highway and construct interchanges.	3	3	\$127,770,036	\$62,014,000	2026		
C45-02	3623-01-008	SH 9 Turnaround	SH 9 to Business 190	Construct an interchange turnaround from eastbound SH 9 to westbound Business 190	20	6	\$2,918,425	\$2,156,000	2025		Allocation: \$149,510,900 FY23-26 UTP Fiscal Constraint: \$148,877,762
W35-07	0320-06-008	Loop 363	Lucius McCelvey Dr to Industrial Blvd	Expand to four lanes, add intersections at Lucius McCelvey Dr & Industrial Blvd	16	20	\$95,263,716	\$84,000,000	2026	н	
T45-18	0320-01-079	SH 95 Turn Lanes	Barnhardt Rd to 0.6 mi. S of Barnhardt Rd	Construct turn lanes on the west side of SH 95 for acceleration and deceleration	22	25	\$1,596,066	\$1,340,900	2023		
				CATEGORY 4 PROJECTS (STATEWIDE CO	ONNECT	TVITY)					
KTMPO ID	CSJ Number	Project Name	Project Limits	Project Description	Project Ranking ¹	Prioritized List ¹	Estimated Cost ²	Approved Funding	Estimated Let Date ³	Environmental Considerations ⁴	Funding ^{5,6}
W35-01	0231-01-003 0231-19-003 0231-02-067	US 190 Bypass	0.6 mi W of FM 2657 to 0.15 mi E of Clarke Rd	Widen from two lane to four lane divided highway and construct interchanges.	3	3	\$127,770,036	\$52,734,000	2026		Allocation: \$54,734,000 FY23-26 UTP Fiscal Constraint: \$101,065,650
W35-07	0320-06-008	Loop 363	Lucius McCelvey Dr to Industrial Blvd	Expand to four lanes, add intersections at Lucius McCelvey Dr & Industrial Blvd	16	20	\$95,263,716	\$2,000,000	2026	н	F123-20 01F Fiscal Constraint: \$101,003,030
			CATEGORY 7 PROJE	ECTS (SURFACE TRANSPORTATION PRO	GRAM-	METRO	POLITA	N MOBILI	TY)		
KTMPO ID	CSJ Number	Project Name	Project Limits	Project Description	Project Ranking ¹	Prioritized List ¹	Estimated Cost ²	MPO Approved Funding	Estimated Let Date ³	Environmental Considerations ⁴	Funding ^{5,6}
K30-13a	0909-36-175	Chaparral Rd Phase 1	SH 195 to E Trimmier Rd	Widen Chaparral Rd between SH 195 and E Trimmier Rd from 2 lanes to 4 lanes with a continuous center turn lane. Add 8 ft bicycle lane and 5 ft sidewalk or Shared Use Path (SUP) on both sides of the road.	1	1	\$15,282,838	\$12,880,000	2026		
T40-07a	0909-36-168	Temple Outer Loop West-Phase I	522 ft S of Jupiter Dr to 20 ft N of Riverside Trail	Widen Old Waco Rd (future Outer Loop West) from two lane to four lane divided roadway with a curb and gutter, Phase 1.	17	4	\$17,442,689	\$10,298,198	2023	Р, Н	
N40-03	0909-36-184	Old Nolanville Rd Bridge	Bridge on Old Nolanville Rd to IH-14	Reconstruct bridge on Old Nolanville Rd at South Nolan Creek and add a SUP (Shared Used Path) next to the roadway from the Bridge to IH-14.	9	5	\$2,289,448	\$1,924,841	2023		
D45-01	0909-36-186	W Main St/Luther Curtis Rd	Church Ave to Lee Mays Blvd	Rehabilitate and widen W Main St/Luther Curtis Rd from 2 to 3 lanes; add center turn lane and install 12 ft Shared Use Path (SUP).	33	7	\$3,506,528	\$2,958,262	2023		Allocation: \$38,647,758 (includes transit)
H30-05b	0909-36-171	Warrior's Path Phase 2	FM 2410 (E Knights Rd) to Pontotoc Trace	Upgrade Warriors Path by adding a left turn lane, reconstructing the curb & gutter, and adding a 6 ft sidewalk on the west side of the road.	36	8	\$5,455,014	\$3,581,020	2024	Н	FY23-26 UTP Fiscal Constraint: \$30,421,580
S45-01	0909-36-183	Royal St Improvements	Smith Branch Rd to FM 2286 (Main St)	Pulverize the existing asphalt, stabilize the remaining base and apply two inch HMAC surface along Royal Street from Smith Branch Rd to FM 2268; install ribbon curb on both sides of the road and sidewalk on one side of the road	46	9	\$2,266,255	\$2,100,000	2024		
B45-02	0015-05-051 0015-18-007	E 6th Ave Sidewalk	SH 317 (Main St.) to IH-35	Construct 5 ft sidewalks along both sides of E 6th Ave (FM 93) from SH 317 (Main St) to IH- 35.	2	2	\$3,516,414	\$2,550,480	2026		
			MPO CATE	EGORY 9 PROJECTS (TRANSPORTATION	ALTER	NATIVE	PROGR/	AM)			
KTMPO ID	CSJ Number	Project Name	Project Limits	Project Description	Project Ranking ¹	Prioritized List ¹	Estimated Cost ²	MPO Approved Funding	Estimated Let Date ³	Environmental Considerations ⁴	Funding ^{5,6}
B45-03	0909-36-169	13th Avenue Sidewalk Improvements	Main St (SH 317) to Waco Rd (FM 817)	Construct ADA compliant ramps, sidewalks, and crosswalks on 13th Ave between Main St and Waco Rd; add striping for a bike lane on the south side of the road.	7	4	\$619,474	\$423,611	2024	Р	Allocation: \$1,419,180
N40-05	2057-01-012	FM 439 Spur Connectivity	Main St to North Dr	Construct a 10 ft wide shared use path (SUP), with ADA ramps & crosswalks along the west side of FM 439 Spur.	6	4	\$1,129,175	\$995,569	2023		FY23-26 UTP Fiscal Constraint: \$3,527,483



KTMPO ID CSJ Num D45-02 0909-36-180 R45-01 0909-36-188 KTMPO ID CSJ Num	0 Troy - Mays Middle School SRTS	Project Limits On Lee Mays Blvd and Luther Curtis Rd to Raymond Mays Middle School	Project Description	Project Ranking ¹	Prioritized	Estimated	MPO Approved	Estimated	Environmental	
D45-02 0909-36-180 R45-01 0909-36-188	0 Troy - Mays Middle School SRTS	On Lee Mays Blvd and Luther Curtis Rd to Raymond		1	1	LStimateu	IVIPO Approved	LSUIIIaleu		
R45-01 0909-36-188	U Troy - Mays Middle School SRTS			Natiking	List ¹	Cost ²	Funding	Let Date ³	Considerations ⁴	Funding ^{5,6}
	8 Bartlett Elementary Safe Routes to School		Construct 0.2 miles of accessible sidewalks with crosswalks and ADA ramps.	N/A	N/A	\$280,225	\$277,571	2022	N/A	
KTMPO ID CSJ Num		Robinson St to N Evie St, south to Bell St	Construct approximately 2,050 linear ft of 6 ft wide reinforced concrete sidewalk with crosswalk, 2 ADA curb ramps and signage to cross SH 95. Additional signage and 5 crosswalks with 10 ADA curb ramps will be added to other local cross streets.	N/A	N/A	\$860,748	\$835,054	2024	N/A	Allocation: \$1,112,625 Fiscal Constraint: n/a
KTMPO ID CSJ Num		CA	TEGORY 10 PROJECTS (CARBON REDU	CTION F	PROGRA	M)				
	nber Project Name	Project Limits	Project Description	Project Ranking ¹	Prioritized List ¹	Estimated Cost ²	MPO Approved Funding	Estimated Let Date ³	Environmental Considerations ⁴	Funding ^{5,6}
K45-03 0909-36-185	5 W Rancier Ave	Ft Hood St (SH 195) to W S Young Dr	Construct 6 ft wide concrete sidewalk, pedestrian signals, ADA ramps and crosswalks along W Rancier Ave.	1	1	\$3,853,727	\$2,592,000	2024		
T40-13a 0909-36-173	3 Georgetown Railroad Trail Phase 1	S 31st St (FM 1741) to 0.04 mi. E of S 5th St	Construct 10 ft wide hike and bike trail along the old Georgetown Railroad route between 31st St and 5th St.	3	3	\$2,336,487	\$1,600,000	2024		Allocation: \$5,618,552
S45-03 0909-36-187	7 Williams Road Sidewalks	FM 2484 to W Village Rd	Construct ADA accessible sidewalks adjacent to Williams Rd from FM 2484 to W Village Rd.	19	5	\$769,585	\$517,619	2024		Fiscal Constraint: \$6,382,447
A45-03 0909-36-197	7 HCTD Micro Transit Technology	Hill Country Transit	Capital expenditures for technology, new fleet types, facilities planning, and wayfinding signage for transition to new Micro Transit services	N/A	N/A	\$1,136,166	\$908,933	2026		
		CATEGOR	Y 10 PROJECTS (SUPPLEMENTAL TRANS	SPORTA	TION PI	ROGRA	VIS)			
KTMPO ID CSJ Num	nber Project Name	Project Limits	Project Description	Project Ranking ¹	Prioritized List ¹	Estimated Cost ²	MPO Approved Funding	Estimated Let Date ³	Environmental Considerations ⁴	Funding ^{5,6}
T40-07a 0909-36-168	8 Temple Outer Loop West-Phase I	522 ft S of Jupiter Dr to 20 ft N of Riverside Trail	Widen Old Waco Rd (future Outer Loop West) from two lane to four lane divided roadway with a curb and gutter, Phase 1.	17	4	\$17,442,689	\$5,000,000	2023	Р, Н	Allocation: \$10,000,000
T35-36a 0320-01-074	4 Veterans Memorial Blvd Phase II	Ave O to 0.15 mi S of Ave U	Reconstruct and widen to a 4 lane divided arterial with curb & gutter, enhanced landscaping and lighting, sidewalks, and trails.	11	15	\$11,690,396	\$5,000,000	2026		Fiscal Constraint: n/a
			CATEGORY 3 LOCALLY FUNDED F	PROJEC [®]	TS					
KTMPO ID CSJ Num	nber Project Name	Project Limits	Project Description	Project Ranking ¹	Prioritized List ¹	Estimated Cost ²	MPO Approved Funding	Estimated Let Date ³	Environmental Considerations ⁴	Funding ^{5,6}
C45-01 3623-01-004	4 Fort Hood Access Ramps	Old Georgetown Rd to BNSF Railway	Construct exit ramp from SH 9 to Tank Destroyer Blvd from and entrance ramp from Old Georgetown Rd to SH 9.	N/A	N/A	\$6,181,758	\$5,015,690	2026	—	
B45-13 0909-36-192	2 E Central Ave Bridge Replacement	E Central Ave Bridge @ Nolan Creek to Spring St	Remove the E Central Ave bridge over Nolan Creek. Extend Spring St east and construct new bridge over Nolan Creek; reconnect to Central Ave on east side of the creek.	N/A	N/A	\$6,177,511	\$4,435,426	2026		Local Contribution (Cat 3) Allocation: \$14,966,738 Fiscal Constraint: n/a
T35-36a 0320-01-074	4 Veterans Memorial Blvd Phase II	Ave O to 0.15 mi S of Ave U	Reconstruct and widen to a 4 lane divided arterial with curb & gutter, enhanced landscaping and lighting, sidewalks, and trails.	11	15	\$11,690,396	\$5,000,000	2026		
			TRANSIT PROJECTS						•	
KTMPO ID CSJ Num	nber Project Name	Project Limits	Project Description	Project	Prioritized	Estimated	MPO Approved	Estimated	Environmental	Funding ^{5,6}
				Ranking ¹	List ¹	Cost ²	Funding	Let Date ³	Considerations ⁴	(Cat 7) Allocation: \$2,354,957
A45-02 0909-36-191	1 HCTD Bus Replacement	Killeen UZA - Four, Temple UZA - Two	Purchase buses to provide transportation.	N/A	N/A	\$2,354,957	\$2,354,957	2024	—	Fiscal Constraint: see above 4 Year Total TIP Allocation:
		GROUPED PROJ	ECIS	EV2022-2026						\$127,015,545
KTMPO ID CSJ Num	nber Project Name	Project Limits	Project Description	FY2023-2026 TIP						*Excludes grouped projects, matches current TIP financial summary
G01-PE Various CSJs	s Preventative Projects	Various Locations	Various Descriptions	\$0						10 Year Total UTP Fiscal Constraint: \$275,205,025
G03-MT Various CSJs	s Maintenance Projects	Various Locations	Various Descriptions	\$83,664,398						MTP 10 Year Short Range Fiscal Constraint: \$49,500,000
G04-BR Various CSJs	s Bridge Projects	Various Locations	Various Descriptions	\$22,016,200						MTP Long Range Fiscal Constraint: \$405,700,000
G06-SA Various CSJs	s Safety Projects	Various Locations	Various Descriptions	\$5,296,852						
G07-LA Various CSJs	s Landscaping Projects	Various Locations	Various Descriptions	\$187,200						
G09-BP Various CSJs	s Bike & Pedestrian Projects	Various Locations	Various Descriptions	\$603,413	l					




Proposed Roadway, Transportation Choices/Livability, Transit, and Preventative Maintenance Projects ROADWAY PROJECTS

Instant of the second secon	
holesboson	Funding ^{5,6}
45.9dM.AM.Armure Rhane 1N.H.St 10 Courting LinWiden to constance 0.LT, 11 shared use path, 6 sidewaik4108,88,00050.0510000001000000000000000000000000000000000000	
(15.9) (15.4) </td <td>Categories 2, 7</td>	Categories 2, 7
NANA 277PM 670 to PM 439New construction 2 In, 19 shared use path1813SSS.46,000100100PackadeV80-10855-01.02M 33 - Phases 1 and 2SH 37 to Meore RdWiden (ron 2 In 0.4 in divided, shared use path)12016StS.68,000102026E3, 14, 1613-00-2013-35-01.00StS.00-20StS.00-20CD2026E3, 14, 161211101002026E3, 14, 1613-00-2013-00-2013-00-20Meore Marcel Marce	rs 5-10 Short Range Allocations: \$140,806,400 JTP 10-Year Fiscal Constraint: \$298,473,423
NA NA Name Nam	Available: \$532,130 ailable = UTP constraint - TIP allocations - Short
1564c015.41.00H 551.1508.00,00C20.31E.J. HV3023034-04.051U500U500M420 M 436Cogand to 4FRW with grade separation and FRTG1.01.14\$115.300,00C20.20I.0.0C165.60V/AWeene 8 Hase 2Courting in the service 3 Stand 3Weene to 1.0 km, 1.1 km, 1.1 km, the separation and FRTG1.01.14\$115.300,00C20.20I.0.0M120200M120200M120200M120200M120200M120200M120200M120200M120200 </td <td>Range Cat 2, 7, 9 allocations</td>	Range Cat 2, 7, 9 allocations
Inst-04 <t< td=""><td></td></t<>	
KACWAreau B Phase 2Courting I not Bermuds 51Expand to 2 in WB, I in BB, CLT, 1' shared use path1317515, 53, 6002027Image 1Mater 1K02.23N/AJasper DrowerpassDaisy Dr to 2 and S1Widen to 8 in1418527, 533, 528161BD <td< td=""><td></td></td<>	
Bol And Mathematical Control of Mathematical Control (Mathematical Pathematical Pathamatical Pathamatical Pathematical Pathematical Pathematical Pa	Categories 2, 7 rs 11-25 Long Range Allocations: \$466,097,128
K40-11N/AVS Young DrIllinois /ve to Elms RdAccess management1519515,68,000100TBD000K40-24N/AFeatherline RdStagecoach Rd to Chaparral RdWiden to 4 CLT with roundabouts at Stagecoach and WS Young172158,832,74801600016000160001601	P Long Range Fiscal Constraint: \$364,100,000 Available: -\$101,997,128
NACFesthering RdStagecoach Rd to Chaparal RdWiden to 4 CLT with roundabouts at Stagecoach and W Soung1721SB.832,74CmTDDCmB45-12N/AH-35 GI H-14 Interchange SeftyConnell St to Ave HAdd messaging boards, striping, improve pavement, other safety improvements1822S2,016,000CmTDDCmCmH15-01N/AM3423 (Indian Trail Dr)H-14 to BUS US 190 (VMB)Add center turn lane, 6' sidewalk both sides1923S6,570,928Cm20262026CmW25-02018-02-056SH 36SH 317 to Lake Beiton BridgeWiden from 2 In to 4 In divided2124S44,800,000CmTDDCmW25-02018-02-056FM 439Roy Reynolds Dr to FM 3219Widen from 2 In to 4 In CLT2226S13,440,000Cm2027CmCmW35-03N/ABUS 190 Phase 2bLeonard Rd Robertson AveRemove CLTG change to 40 with median, 11' shared use path, 6' sidewalk2327S5,24,000CmTDDCmW35-03N/AS195 CmFM 4370 to Changeral RdWiden 10 to 10' shared use path, 10' shared use path, 6' sidewalk2327S5,87,44,000TDDTDDTDDW35-03N/AS195 CmFM 4370 to Changeral RdWiden 10 to 10' shared use path, 6' sidewalk2327S5,87,44,000TDDTDDTDDW35-03N/AS105 CmFM 4370 to Changeral RdWiden 10 to 10' shared use path, 6' sidewalk2330S,77,640	Available: -\$101,997,128
B4-52M/AH-35 (H1-14 Interchange Safety)Conell St C Ave HAdd messaging boards, striping, improve pavement, other safety improvementsIIISSSIDDIII <td></td>	
NA-0NA day (and mail or mail or many many many many many many many many	
NACCN	
W35-04 M439 M439 Merpolds Dr 6PM 30 Widen from 2 Into 4 Int CIT 22 26 \$13,40,00 2045 2045 C45-08 N/A BLS 30Phase 2b Leonard Rto Robertson Ave Remove CIT change to 4D With RFRG 23 27 \$5,264,000 CM 2027 50 VA5-05 N/A Staft Change Comparing Rd Kando 4 FRWY With RFRG 24 28 \$5,87,4400 CM 70 700	
Ale Busine Aussian Aussian Busine Busine<	
NA30NA30N4300N4300 (Magaral Rd)Expand of AFRWY with FRG 24 28 $558,740,00$ 100 100 100 100 N430NA30N400N400N400N400N400N400N400 25 29 $56,320,53$ 100 1	
1 <td></td>	
K40-16N/AErimmier RdStagecoch Rd to Chaparral RdWiden to Stansen 4 CLT 26 30 $56,772,640$ TBD	
H45-01 N/A FM 2410 (Knight's Way) Phase 1 Cedar Knob Rd to Warriors Path Widen 2 In Cd T 27 31 \$6,392,512 2026 31 Path	
And the state And the state<	
B40-07N/AConnell StConnell StIH-14 to Loop 121Widen 2 In to 4 In with raised median, 10' shared use path, 5' sidewalk2832\$8,400,000TBDK40-17N/AW Trimmier RdStagecoach Rd to Chaparral RdWiden to 4 CLT2933\$7,698,684TBDTBD	onally Significant Unfunded List: \$530,942,577
	Jilany Significant Onfunded List. \$550,542,577
C45-07N/ABUS 190 Phase 2aGeorgetown Rd (FM 116) to Leonard RdRemove CLTto change to 4D with median, 11' shared use path, 6' sidewalk3034\$11,312,0002026	
D40-01 N/A N Waco Rd (Old US 81) W Main St to Big Elm Rd Widen to 2 CLT, 12' shared use path 31 35 \$16,240,000 2023	
T45-15 N/A Outer Loop East IH-35 to FM 93 New construction 4 In divided, hike & bike trail 32 36 \$82,880,000 TBD	
H45-03 S409-01-007 FM 3481 (Stillhouse Lake Rd) Phase 1 Prospector Trail to Proposed Chaparral Rd intersection Widen 2 In to 4 In CLT	
W35-08 N/A FM 93 FM 1741 to SH 36 Widen from 2 In to 4 In with median, grade separated at RR crossing 35 38 \$59,360,000 TBD	
H30-01 N/A BUS US 190 (Veterans Memorial Blvd) N Roy Reynolds Rd to IH-14 Reduce to 2 ln, 10' sidewalks both sides 37 39 \$9,296,000 2035	
B40-08 N/A Sparta Rd Loop 121 to Dunns Canyon Rd New construction right turn lane Loop 121 to school, 10' path Tiger Dr to Dunns 38 40 \$1,680,000 TBD	
C45-03 N/A Courtney Ln Fairbanks St to N 1st St (FM 116) Add a center turn land, 10' shared use path, 6' sidewalk 39 41 \$4,631,200 2023	
W30-21 N/A Loop 363 Intersection LP 363 @ FM 2305 Reconstruct the interchange 40 42 \$22,400,000 TBD	



C45-09	N/A	BUS 190 Phase 2c	Robertson Ave to E Ave D	Remove CLT to change to 4D with median, 11' shared use path, 6' sidewalk	42	43	\$9,689,120	2027		
C45-06	N/A	Big Divide Rd Phase 1	Colorado Dr to W Ave B (FM 1113)	Expand to 4 CLT, 6' sidewalk both sides	43	44	\$13,552,000	 2025		
B40-09	N/A	Avenue D West	Near Kennedy Ave to Wheat Rd	New construction 2 In 10' shared use path	44	45	\$5,508,720	TBD		
B45-10	N/A	Southwest Parkway South	Loop 121 to Shanklin Rd W	New construction 3 In, 10' shared use path, 5' sidewalk	45	46	\$6,272,000	TBD		
N40-07	N/A	Warrior's Path Extension Phase 1	Old Nolanville Rd to IH-14	New construction 2 In	47	47	\$6,387,646	2027		
H45-02	N/A	E FM 2410 (Knight's Way) Phase 2	Warriors Path to Rummel Rd	Widen 2 In to 4 In CLT	48	48	\$6,354,320	2030		
B30-02	N/A	Shanklin Rd W Outer Loop	E end of Three Creeks Subdivision to IH-35	New construction 4 In 10' shared use path	49	49	\$13,238,400	TBD		
N40-06	N/A	Railroad Crossing Safety	RR Crossings @ Pleasant Hill Rd, N 5th St, Main St, & Jackrabbit Rd	Upgrade RR crossings	50	50	\$903,578	2021		
B45-11	N/A	Shanklin Rd N-S	Loop 121 to Shanklin Rd E-W	New construction 3 ln, 10' shared use path, 5' sidewalk	51	51	\$6,720,000	TBD		Regionally Significant Unfunded List: \$530,942,577
B30-03	N/A	Belton Outer Loop East	IH-35 @ Shanklin Rd to FM 436	New construction 2 ln, 10' shared use path	52	52	\$13,507,200	TBD		
B45-09	N/A	Toll Bridge Rd	Elmer King Rd to Shanklin Rd	Widen to 4 In collector, 10' shared use path	53	53	\$10,080,000	TBD		
B40-02	N/A	Southwest Parkway North	Loop 121 to Huey Dr	Widen to collector and extend, 5' sidewalk both sides	54	54	\$1,579,200	2024		
N40-12	N/A	Paddy Hamilton Rd/Jackrabbit Rd	IH-14 @ Paddy Hamilton Rd to IH-14 @ Jackrabbit Rd	Widen roads with shoulders	55	55	\$7,022,400	2024		
N45-01	N/A	FM 439 Spur	IH-14 to Lonesome Oak Dr	Add traffic light and turn lane	56	56	\$1,310,400	2022		
B30-01	N/A	George Wilson Rd extension	FM 93 to FM 439	New construction 2 ln, 10' shared use path	57	57	\$1,553,422	TBD		
B45-08	N/A	Mesquite Rd	IH-35 to Shanklin Rd	Widen to collector and extend, 5' sidewalk both sides	58	58	\$5,936,000	TBD		
H30-03	N/A	FM 3219	BUS US 190 (VMB) to FM 439	Widen from 2 In to 4 In divided and elevate, 6' sidewalks on both sides	59	59	\$15,320,256	2050		
C25-02	N/A	FM 1113	Signal Light at FM 116/Ave B to Summers Rd	Widen from 2 to 4 lanes with ADA-compliant sidewalks	N/A	N/A	N/A	N/A	н	
C25-04	N/A	North Side Loop	FM 1113 to FM 116	Widen from 2 to 4 lanes with raised median curb and gutter with enclosed storm drainage	N/A	N/A	N/A	N/A	_	
C40-01	N/A	FM 116 South	Copperas Cove City Limits to SH 201	Upgrade Ivy Gap Rd and Ivy Mountain Rd to FM status, widen roadway from 2 to 5 lanes with curb and gutter	N/A	N/A	N/A	N/A	EJ, L, H, ARZ	
H30-05c	N/A	Warriors Path Upgrade Phase 3	Nolan Middle School to Old Nolanville Rd (northern limit)	Upgrade existing roadway and sidewalks; add traffic signal at Old Nolanville Rd	N/A	N/A	\$9,150,700	N/A	No	
H40-04	N/A	E FM 2410	E side from FM 2410 Community Park to Simmons Rd	Expand roadway to include curb and gutter, access management control, turning lanes, drainage improvements, and context sensitive solutions	N/A	N/A	N/A	N/A	EJ, L, H	
H40-03 ⁶	N/A	Chaparral Rd	FM 3481 to Killeen City Limits on Chaparral Rd	Widen and straighten roadway and construct hike and bike trail	N/A	N/A	N/A	N/A	н	Unscored/Unfunded List
K30-13b	0909-36-172	Chaparral Rd Phase 2	Chaparral @ E Trimmier Rd to Chaparral @ FM 3481	Widen from 2 to 4 lanes with a center turn lane and curb and gutter. Phase 2	N/A	N/A	\$6,459,248	N/A	_	
N40-08	N/A	Warrior's Path Extension Phase II	US 190 to FM 439	Construct 2 lane roadway	N/A	N/A	N/A	N/A	_	
N40-10	N/A	FM 439 Safety Improvements	FM 439 at Lonesome Oak Dr	Add turning lane, shoulder expansion and possible traffic signals/signs	N/A	N/A	N/A	N/A	_	
W30-06	N/A	Killeen Airport Entrance	SH 201 at Killeen Airport Entrance	Construct interchange	N/A	N/A	N/A	N/A	EJ, H	



				TRANSPORTATION CHOICES/LIVABIL	ITY PRO	DJECTS				
KTMPO ID	CSJ Number	Project Name	Project Limits	Project Description	Project Ranking ¹	Prioritized List ¹	Estimated Cost ²	Estimated Let Date ³	Environmental Considerations ⁴	Funding ^{5,6}
К45-04	N/A	Veterans Memorial Blvd	Ft Hood St (SH 195) to WS Young Dr	Construct 6' wide concrete sidewalk, pedestrian signals, ADA ramps and crosswalks.	7	8	\$3,360,000	TBD		
T40-13b	0909-36-194	Georgetown Railroad Trail Phase 2	Leon River to S 31st St (FM 1741)	Construct 10 ft wide hike/bike trail	8	9	\$2,607,360	2025		Category 9:
К45-02	N/A	Killeen-Ft Hood Regional Trail	W Elms Rd @ Robinett Rd to Clear Creek Rd (SH 201)	Construct a 10'-12' wide concrete sidewalk/trail.	4	6	\$8,400,000	TBD		Years 5-10 Short Range Allocations: \$18,934,384
B45-05	N/A	Commerce/Industrial SUP	ISparta Rd to SH 317	Construct 10 ft wide shared use path on east side of Commerce St and north side of Industrial Park Rd	5	7	\$1,381,333	TBD		UTP 10-Year Fiscal Constraint: \$254,490,702 Available: -\$299,133
B45-07	N/A	Avenue H Sidewalk/Road Improvements	Saunders St to S Pearl St than north to W Ave D	Construct 5' sidewalk on north side of Ave H, reconstruct roadway and widen to 2 lanes with curb and gutter	9	10	\$1,232,000	TBD		
B45-04	N/A	Beal Street Sidewalk	E 24th Ave to Downing St	Construct 5' sidewalk on east side from E. 24th Ave to Downing St, construct 5' sidewalk on both sides	10	11	\$644,000	TBD		
T45-02	N/A	Downtown Sidewalks - 1st and 3rd Street	Mayborn Civic Center to Ave A	Construct and repair sidewalks with ADA-compliance ramps, crosswalks and landscaping	11	12	\$3,046,400	2025		
B45-01	N/A	Belton's Georgetown Rails to Trails SUP	E Ave B to Leon River Bridge	Construct 10 ft. wide shared use path to connect KTMPO projects B40-05 and T40- 13	. 12	13	\$2,352,000	TBD		
N40-11	N/A	Nolan Creek Trail		Construct 10 ft multi-use trail boarding Nolan Creek	13	14	\$1,691,152	2025		
B45-06	N/A	Central Avenue Sidewalk		Replace sidewalk along W. Central Ave with 5' wide ADA compliant sidewalk on north side of Central Ave Construct 6 ft wide sidewalks, repair existing sidewalks with crosswalks and	14	15	\$476,000	TBD		
T45-03	N/A	Downtown Sidewalks - East Central	Martin Luther King Jr Dr to N 22nd St	Construct 6 ft wide sidewalks, repair existing sidewalks with crosswalks and landscaping	15	16	\$672,000	2025		
T25-05	N/A	FM 2271 Trail	FM 2305 to Miller Springs Nature Area	Construct 8 ft wide trail	16	17	\$1,064,000	2025		Category 9 Funding:
T45-09	N/A	Apache Drive Sidewalk	West Adams Ave to Gila Trail	Construct 6 ft. wide sidewalks and crosswalks	17	18	\$436,837	2025		Years 11-25 Long Range Allocations: \$24,603,088 MTP Long Range Fiscal Constraint: \$41,600,000
S45-04	N/A	Thomas Arnold Road Sidewalks	Salado School Rd to IH-14	Construct ADA accessible concrete sidewalks.	18	19	\$259,728	2025		Available: \$16,996,912
S45-06	N/A	Salado School Road Sidewalks	Thoomas Arnold Rd to W Village Rd	Construct ADA accessible concrete sidewalks.	20	20	\$299,376	2025		
N40-09	N/A	Pleasant Hill Bike Lanes	600 ft N of Wayne Dr to IH-14	Construct Class 2, buffered on-street bike lane	21	21	\$856,800	2025		
S45-05	N/A	West Village Road Sidewalks	Thomas Arnold Rd to Williams Rd	Construct ADA accessible concrete sidewalks.	22	22	\$521,360	2025		
N40-13	N/A	Wildwood Trail	Lonesome Oak Dr to Ave I	Construct an 8 ft. wide multi use trail	23	23	\$952,000	2025		
S45-02	N/A	Salado Creek Crossing Project	Pace Park to Royal Street	Construct a stone path across the Salado Creek that would connect the north and south sides	24	24	\$318,102	2025		
N40-12	N/A	Jack Rabbit Road Bike Thoroughfare		Add Class 2 Bike Lanes on system	N/A	N/A	N/A	N/A		
<mark>\$40-04b</mark>		Main St Sidewalks Phase 2	College Hill Dr to Salado Plaza Dr	Main St improvements to include pavement widening, bike paths, drainage improvements.	N/A	N/A	\$2,223,044	N/A	H, ARZ, ES	Unscored/Unfunded List
<mark>K40-21</mark> b	N/A	Heritage Oaks Hike & Bike Trail Segment 5	Chaparral Rd @ Rosewood Dr to USACE Property	Construct shared use path for bicyclists and pedestrians	N/A	N/A	\$1,300,000	N/A	EJ, ARZ	



				TRANSIT PROJEC	TS					
KTMPO ID	CSJ Number	Project Name	Project Limits	Project Description	Project Ranking ¹	Prioritized List ¹	Estimated Cost ²	2	Environmental Considerations ⁴	Funding ^{5,6}
N/A	N/A	N/A	N/A	N/A	N/A	N/A	N/A	N/A	N/A	
			GROUPED PROJE	ECTS						
			Short Range Funded (2019-20	028)						
KTMPO ID		Project Name	Description		Funding					
G01-PE	Preventative Proj	ects	Various Locations		Chart Danne	l				
G03-MT	G03-MT Maintenance Projects		Various Locations	Grouped CSJ Placeholder	Short Range Funding:					
G04-BR	Bridge Projects		Various Locations	Grouped C33 Flaceholder	\$165,803,999					
G06-SA	Safety Projects		Various Locations		<i>\</i>					
			Long Range Funded (2029-20	45)						
KTMPO ID		Project Name	Description		Funding					
G01-PE	Preventative Proje	ects	Various Locations		Long Danga	1				
	Maintenance Proje	ects	Various Locations	Grouped CSJ Placeholder	Long Range Funding:					
	Bridge Projects		Various Locations		\$295,989,993					
G06-SA	Safety Projects		Various Locations		+,,					
Notes:						nts are determine nated funding for		DS model as approved on Mar	ch . Short range funding	is estimated funding for FY2019-2028 and Long Range

¹Project score, project ranking and prioritized list is based on the scoring criteria at the time those projects were selected for funding.

²Note: Estimated Cost shows the **approved construction amount** for each project covered by federal and state sources. Categories 2 & 9SRTS are 100% covered by these sources, Categories 7 & 9TAP are 80% coverd by these sources. See latest KTMPO TIP for full project financial information.

³Estimated Let Date for TIP projects based on latest information provided by TxDOT and the project sponsor. For Long Range projects, the date listed was provided by the sponsor when they submitted the project.

⁴Environmental considerations is based on the environmental conditions when that project was selected for funding and/or when project was submitted to KTMPO. Use key below for identification purposes.

	Environmental Considerations
Symbol	
EJ	Environmental Justice Community of Concern
L	Landfill
н	Cemeteries, Archaeological Sites, Historical Markers
ARZ	Aquifer Recharge Zone
ES	Endangered Species
Р	Park

*Note - for full information and detials regarding the project selection process, project ranking discussions, determination of project funding, and any other topic please visit the KTMPO website (www.ktmpo.org) and search the meeting minutes and/or meeting recording files. The infomration provided here is for informational purposes only and is subject to frequent change.

MTP Amendment Dates

July 17, 2019* September 18, 2019* October 23, 2019 February 19, 2020*

April 15, 2020 September 16, 2020 January 13, 2021 April 21, 2021*

July 21, 2021 September 22, 2021 January 19, 2022 March 16, 2022*

July 20, 2022* December 14, 2022 January 27, 2023* Febraury 15, 2023

Administrative Amendments

⁶Funding/Fiscal Constraint Notes (Cat 2, 7, 9):

Short Range funding amounts (0-10 years) come from the latest TxDOT Unified Transportation Plan (UTP).

Long Range funding amounts (10-15 years) are determined by outputs from the TRENDS model (see note ⁵)

How projects in the list are funded:

White - Projects in the TIP are listed first, their total estimated cost is deducted from the total UTP fiscal constraint.

Green - The remaining UTP funding is then allocated to the next highest ranked projects from both the Roadway and Livability tracks until the funding cap is reached. Green colored projects are projected to receive funding within the first 10 years of the planning period.

Blue - Projects following the Short Range funding section are allocated funds from the estimated Long Range MTP funding from highest ranking on down until the funding cap is reached. Blue projects are projected to receive funding during the last 15 years of the planning period.

Orange - When all estimated funding sources have been exhauseted, any remaining projects are listed from high to low in the Regionally Significant Unfunded list. Orange projects are NOT projected to receive funding during the planning period

Yellow - Projects that are unscored are listed at the bottom of each section and have no estimated timetable for receiving funding.

Note on Roadway vs Livability Tracks:

Projects in the Livability Track are allocated funding from the latest Category 7 and Category 9 funding estimates. Porjects in the Roadway Track are allocated funding from the latest Category 2 and Category 7 funding estimates.

Current UTP Estimates by Category (2021-2030): Category 2 - \$189,232,733 Category 7 - \$61,317,869 Category 9 - \$3,940,100

Current MTP Estimates by Category (2030-2045): Category 2 - \$115,800,000 Category 7 - \$216,900,000 Category 9 - \$41,600,000

*Note - funding for projects in this list is not guranteed unless the project is listed in the TIP, all other project funding is subject to change.

July 19, 2023







2045 Metropolitan Transportation Plan Project Listing MTP LET PROJECTS THAT ARE STILL ACTIVE

						-					
					Project	Prioritized	Estimated	Estimated	CMP	Environmental	
KTMPO ID	CSJ Number	Project Name	Project Limits	Project Description	Ranking ¹	List ¹	Cost	Let Date	Network ²	Considerations ³	Funding Amounts
H15-02b	2304-02-036 2304- 02-040	FM 2410	Roy Reynolds Dr to Commercial Dr	Widen from 2 to 4 lane roadway with sidewalks, median and turn lanes incorporating context sensitive design	N/A	N/A	\$8,800,000	2016	Yes	N/A	EVIE EV17 MDO Droposition 1: 617
W40-02	0231-03-143	US 190	1.0 mi W of FM 2410 to FM 3423 (Indian Trail)	Widen main lanes from 4 to 6 lane divided freeway and ramp alignments	1	N/A	\$9,000,000	2018	Yes	N/A	 FY15-FY17 MPO Proposition 1: \$17
$M/10_06$	0231-03-145 0231-04-061	US 190	Knights Way to FM 2410 in W Belton	Widen main lanes from 4 to 6 lane divided freeway and ramp alignments	1	1	\$39,000,000	2019	Yes	н	FY18-20 Category 2: \$74,000,
W40-05	0231-04-060	US 190	FM 2410 in W Belton to IH-35	Widen main lanes from 4 to 6 lanes and resurface	3	3	\$35,000,000	2020	Yes	EJ	
W40-03	0231-03-146	US 190 Turnaround	At Clear Creek Rd	Roadway reconfiguration to improve turning movements (Turnaround)	42	6	\$4,000,000	2018	No	EJ	FY18-20 Category 2 Funds (\$2,1 and Category 7 Funds (\$1,900,00 \$4,000,000
W35-12	0185-01-030	US 190 (Rogers Relief Route)	2.0 mi S of FM 436 in Heidenheimer to Milam County Line	Widen from 2 to 4 lane divided rural highway	36	38	\$62,800,000	2020	Yes	н	FY19 Category 4 Funds: \$62,800,000
H40-02	0909-36-153	Traffic Circle at Commercial Dr	Intersection of Commercial Dr and Heights Dr	Construct traffic circle at intersection of Commercial Dr and Heights Dr	6	5	\$489,249	2018	No	EJ	
K30-02	0909-36-156	Rosewood Dr Extension	Riverstone Dr to Chaparral Dr	Construction of a 4 lane roadway with center median and an off-system bridge	4	6	\$7,965,049	2018	No	EJ, ARZ	
N40-01	2057-01-009	Main St Connectivity	Ave I to US 190 Frontage Rd	Construct ADA bicycle and pedestrian pathways along Main St and under US 190	3	3	\$596,386	2018	No	N/A	FY15-17 Category 7 Funds: \$15,5
T35-24	0909-36-155	Prairie View Road Enhancements	W of SH 317 to N Pea Ridge Rd	Construction of a 4 lane roadway, aligning FM 2483 to Prairie View Rd with a signalized intersection	5	4	\$6,480,000	2018	Yes	N/A	-
к40-27 ¹	0836-02-073	SH 195	0.1 mi N of FM 3470 to 0.1 mi S of FM 3470	Turnaround underpass for northbound and southbound traffic on SH 195 frontage roads and FM 3470 (Stan Schlueter)	41	7	\$800,000	2019	Yes	EJ	
H35-01	0231-03-147	US 190 at FM 2410	East Central Tx Expy W to East Central T> Expy E	Construction of a west to east turnaround at FM 2410	6	8	\$5,000,000	2020	Yes	N/A	
T40-12	1835-02-058	31st St Sidewalks (FM 1741)	Marlandwood Rd to Canyon Creek Rd	Installation of 6 ft sidewalks on both sides of FM 1741	1	1	\$500,000	2019	Yes	N/A	
$C/10_{-}05$	3128-01-013 3131-01-007	FM 116 & 3046 Sidewalks	Business 190 to Dennis St	Construct ADA compliant sidewalks and bike lanes	5	4	\$975,000	2020	Yes	Н, Р	FY18-20 Category 7 Funds: \$10,2
C40-04c	0909-39-133	The Narrows (Charles Tillman Way)	Charles Tillman Way from Constitution Dr to Charles Tillman Way @ RG III Blvd	Construct shared use path for bicycle and pedestrian use	11	6	\$170,000	2020	No	EJ, H	
S40-04a	2136-01-020	Main St Sidewalks Phase 1	Salado Plaza Dr to College Hill Dr (North End)	Main St. improvements to include lighting, sidewalks, and striping for bicycles	3	7	\$1,616,956	2019	No	H, ARZ, ES	
	0909-36-170	HCTD Fleet Replacement Project	Hill Country Transit, Killeen UZA- Two, Temple UZA-One	Purchase Buses to Provide Transportation	N/A	N/A	\$1,145,000	2019	N/A	N/A	1

C40-04a	0909-39-131	The Narrows (Constitution Drive)	Constitution Dr from Bowen Ave to 0.2 mi S Martin Luther King Jr. Blvd	Construction of sidewalks for bicycle and pedestrian use	8	9	\$850,000	2020	No	EJ,H	FY 18-20 Category 7 (\$360,000) and Category 9 (\$490,000): \$850,000
K40-23	0909-36-160	Heritage Oaks Hike and Bike Trail, Segment 3A	Rosewood Dr from Nickelback Dr to Pyrite Dr	Construction of a hike and bike trail with lighting	1	1	\$800,000	2018	No	EJ, ARZ	FY15-17 Category 9 Funds: \$800,000
C40-04b	0909-39-132		RG III Blvd from Constitution Dr to Old Copperas Cove Rd at Constitution Dr	Construct sidewalks for bicycle and pedestrian use	9	10	\$680,000	2020	No	EJ, H	FY18-20 Category 9 Funds: \$680,000
B40-04	0909-36-157	IFacility Phase II	University Blvd 0.25 mi. south of Crusader Way to Tiger Dr 0.10 mi. north of Sparta Rd	Construct sidewalks and shared use pathwidths vary from 8 ft to 10 ft; includes landscaping and lighting.	N/A	N/A	\$2,670,615	2019	No	N/A	FY15 Statewide TAP Funds: \$6,118,899
K40-21a	0909-36-152	Killeen Heritage Oaks Hike and Bike Trail, Segment 4	Platinum Dr to Chaparral Rd	Construct shared use path for pedestrians and bicyclists	N/A	N/A	\$3,448,284	2018	No	EJ, ARZ	
W45-01	0231-03-152	C	Coryell County Line to FM 3423 (Indian Trail)	Construction of fiber optics, traffic cameras and Dynamic Message Boards	2	11	\$6,200,000	2021	Yes	EJ, L, H	FY21 Cat 8 Allocation: \$6,200,000
C30-03b	0231-02-062	Business US 190 Phase I	FM 1113 (Avenue D) to Constitution Dr	Construction of a raised median and conversion of one travel lane in each direction to a sidewalk/bicycle lane	4	4	\$10,420,000	2021	Yes	EJ	FY21 Cat 2M Allocation: \$10,000,000 FY21 Cat 10 Allocation: \$420,000
B40-05	0909-36-163	Belton Hike and Bike Trail Extension South (South Belton Shared Use Path)	IH-35 from FM 436 to Confederate Park Dr	Construct 12 ft wide hike and bike trail. Project will extend along FM 436, IH-35 northbound frontage road and Confederate Park Drive.	N/A	N/A	\$1,582,363	2021	No	EJ, P	FY21 Cat 9 TASA Allocation: \$1,582,363
W40-04a (1)	2502-01-021	Loop 121 Phase 1a	Lake Rd (FM 439) to South of W Ave O	Widen from two lanes to four lanes with a raised median	14	5	\$30,800,000	2021	Yes	EJ, H, P	FY21 Cat 2M Allocation: \$30,800,000
T40-15	0184-03-039 0232-01-053	Adams Ave/Central Ave. Bicycle/Pedestrian Improvements	IH-35 to MLK Jr Blvd (Spur 290)	Installation of ADA compliant sidewalks traveling east on Central Avenue from 31st Street to 3rd Street and west on Adams Avenue from 3rd Street to 31st Street with tapered connections to existing sidewalks at bridges	2	2	\$1,913,044	2021	Yes	EJ, H	FY21 Cat 7 Allocation: \$1,913,044
N40-04	0909-36-167	Nolanvilla (itv Park (onnactivity	Park (North Mesquite) along Ave H to 10th St	Construct ADA compliant sidewalks, ramps, and crosswalks	6	3	\$1,247,042	2021	No	Р	FY21 Cat 7 Allocation: \$1,247,042

End of Packet